

ORDINANCE 2023-005

APPROVING A MINOR LAND PARTITION OF TAX LOT 400 OF WASHINGTON COUNTY ASSESSOR MAP 2S129CD AND AN AMENDMENT TO THE CITY'S GENERAL PLAN AND ZONING MAP TO REZONE THE ±3.3 ACRE PORTION OF THE SITE TO HIGH DENSITY RESIDENTIAL (HDR) FROM RETAIL COMMERCIAL (RC)

WHEREAS, the city received a land use application, LU 2023-005 PA / MLP, requesting a general plan and zoning map amendment and minor land partition on an approximately 13.25-acre property located at 16112 / 16440 SW Langer Drive and identified on Washington County Tax Assessor's map as 2S129CB 00400; and

WHEREAS, the applicant seeks to rezone a portion of the site, approximately 3.3-acres (Parcel 2), from Retail Commercial to High Density Residential; and

WHEREAS, the application also seeks a two-lot partition of approximately 13.25-acre property. Parcel 1 will be is approximately 9.88 acres and Parcel 2 is approximately 3.3 acres in size; and

WHEREAS, the proposed map amendment and minor land partition were reviewed by planning staff for compliance and consistency with the Comprehensive Plan and regional and state regulations and found to be fully compliant, and planning staff recommended approval; and

WHEREAS, the proposed amendment was subject to full and proper notice and review and a public hearing held before the Planning Commission on April 25, 2023; and

WHEREAS, after testimony from staff and the applicant, the Sherwood Planning Commission recommended approval of the proposed map amendment and minor land partition; and

WHEREAS, the Sherwood City Council held public hearings on May 16, 2023, and June 6, 2023, and determined that the proposed map amendment and minor land partition met the applicable Comprehensive Plan criteria and continued to be consistent with the regional and state standards, based on the staff analysis and findings in Exhibit 1.

NOW, THEREFORE, THE CITY OF SHERWOOD ORDAINS AS FOLLOWS:

Section 1. After complete and due consideration of the application, the Planning Commission recommendation, the record, findings, and evidence presented at the public hearings, the Sherwood City Council adopts the staff analysis and findings of fact contained in the Planning Staff Report to the Sherwood City Council, dated May 3, 2023, attached hereto as Exhibit 1.

- Section 2. The proposed map amendment and minor land partition is hereby APPROVED.
- Section 3. The Planning Department is hereby directed to take such action as may be necessary to document this amendment to the City's General Plan & Zoning Map, including notice of adoption to the Department of Land Conservation and Development in accordance with City ordinances and regulations.
- This ordinance shall become effective the 30th day after its enactment by the City Council Section 4. and approval by the Mayor.

Duly passed by the City Council this 6th day of June, 2023.

Tim Rosener, Mayor

<u>*/6/2023</u> Date

Attest:

a Murphy, MMC ecorder

	AYE	<u>NAY</u>
Standke	K	
Giles	V	
Scott	V	
Young	~	
Brouse	-	
Mays	V	
Rosener	-V	<u> </u>

CITY OF SHERWOOD PLANNING COMMISSION RECOMMENDATION TO THE CITY COUNCIL April 28, 2023



Sherwood Plaza **Zoning Map Amendment and Minor Land Partition** Case File No: LU 2023-005 PA / MLP

Pre-App. Meeting: Neighborhood Meeting: App. Submitted: App. Complete: Planning Commission Hearing: April 25, 2023 120-Day Deadline:

September 29, 2022 January 26, 2023 February 20, 2023 March 23, 2023 July 21, 2023

The City of Sherwood Planning Commission (Commission) held the initial evidentiary hearing on the Zone Change and Minor Land Partition for Sherwood Plaza on April 25, 2023. The Commission heard presentations from City staff and the applicant, followed by an opportunity for testimony from the public. No members of the public came forward for testimony.

The applicant agreed to all the conditions of approval in the staff report. A few scrivener errors in the staff report were corrected and are indicated in this report document.

After considering all of the information in the record, the Commission unanimously recommended approval of the proposed zone change and minor land partition to City Council based on the findings in the staff report dated April 18, 2023.

Planning Commission Chair son

Proposal: The applicant proposes a two-parcel partition to create a ±3.3-acre parcel intended for a subsequent zone change from Retail Commercial (RC) to High Density Residential (HDR). The ±3.3-acre parcel is the vacant eastern portion of Sherwood Plaza site. The size of Tax Lot 400 before the partition is ± 13.25 total acres.

SECTION I. BACKGROUND

A. Applicant/Owner:	Six Corners, LLC 121 SW Morrison St. Suite 600	
	Portland, OR 97204	

Owner's Representative:Marie Holladay, AKS Engineering & Forestry12965 SW Herman Rd, Suite 100Tualatin, OR 97062

- **B.** <u>Location</u>: Located along SW Langer Drive south of Oregon HWY 99-W and north of SW Sherwood Boulevard. Washington County Tax Lot 2S1 29CB 00400.
- C. Address: 16112 / 16440 SW Langer Drive
- **D.** <u>**Parcel Size**</u>: The site is approximately 13.25 acres.
- **E.** <u>Zoning:</u> The parcel has a zoning designation of Retail Commercial (RC). The applicant is requesting a zone change for the vacant eastern portion of the site, ±3.3-acre, from RC to High Density Residential (HDR).
- F. <u>Existing Development and Site Characteristics</u>: The site is improved with the Sherwood Plaza shopping mall and associated commercial entities. The ±3.3-acre eastern portion of the property is vacant, currently a grassy field. This portion of the site is envisioned for a zone change to HDR.
- **G.** <u>Site History:</u> The site received land use approval for development of the Plaza in 1977 (SR 77-04). Several other site plan approvals have been granted since that time and includes the Taco Bell Site Plan approval in 2008 (SP 07-10) and Dutch Bros. in 2012 (SP 12-02) and Wells Fargo ATM (MMSP 19-01). Most recently, a Site Plan Review, Case File SP 16-04, was approved for the Sherwood Plaza Apartments in July 2016. At that time, the proposal included an ±82-unit apartment complex located east of the Sherwood Plaza building and commercial entities. Although SP 16-04 was approved with conditions, the site plan approval expired in 2018, and the ± 3.3 -acre property remains vacant.
- H. <u>Adjacent Zoning and Land Use:</u> The properties north and west of the subject site are also zoned Retail Commercial (RC) with land uses consisting of retail shops, restaurants, fast food, service stations, salon, etc. The properties to the east are zoned Hight Density Residential Planned Unit Development (HDR-PUD) with land uses of attached townhomes and apartment complex. The properties to the south are zoned HDR-PUD and RC-PUD, with land uses consisting of a residential care facility and an apartment complex.

May 16, 2023 Page 2 of 239



I. <u>Review Type</u>:

Applicant's Request	Review Type
Comprehensive Plan Zone Map Amendment	Type V review
Minor Land Partition	Type II review

This request requires the Planning Commission to make a recommendation to the City Council who will make the final decision per SZCDC 16.72, Planning Procedures.

There will be a 21-day appeal period after the City Council issues their decision. Any appeal of the City Council decision would go directly to the Oregon Land Use Board of Appeals (LUBA).

After preliminary Minor Land Partition approval, the applicant will be required to submit for Final Partition approval which will be a Type I Administrative Review.

J. <u>Public Notice and Hearing</u>: Notice of the application was mailed to property owners within 1,000 feet, posted on the property and distributed in five locations throughout the City on April 5, 2023. The notice was published in the *Times* (a newspaper of general circulation) on April 6 and April 20, 2023 in accordance with § 16.72.020 of the SZCDC.

K. Review Criteria:

SHERWOOD ZONING AND COMMUNITY DEVELOPMENT CODE (SZCDC): *Division II. - LAND USE AND DEVELOPMENT SECTIONS:* 16.12 - RESIDENTIAL LAND USE DISTRICTS;

Division III. - ADMINISTRATIVE PROCEDURES SECTIONS: 16.70 - GENERAL PROVISIONS; 16.72 PROCEDURES FOR PROCESSING DEVELOPMENT PERMITS;

LU 2023-005 Sherwood Plaza PA/MLP

Page 3 of 239

Division IV. - PLANNING PROCEDURES SECTIONS: 16.80 - PLAN AMENDMENTS.

Division VI. - PUBLIC INFRASTRUCTURE SECTIONS: 16.104 - GENERAL PROVISIONS; 16.106 - TRANSPORTATION FACILITIES; 16.108 - IMPROVEMENT PLAN REVIEW; 16.110 - SANITARY SEWERS; 16.112 - WATER SUPPLY; 16.114 - STORM WATER; 16.116 - FIRE PROTECTION; 16.118 - PUBLIC AND PRIVATE UTILITIES.

Division VII. - LAND DIVISIONS, SUBDIVISIONS, PARTITIONS, LOT LINE ADJUSTMENTS AND MODIFICATIONS SECTIONS: 16.122 – LAND PARTITION; 16.128 - LAND DIVISION DESIGN STANDARDS.

COMPREHENSIVE PLAN CRITERIA: Strategic and Collaborative Governance; Attractive and Attainable Housing

METRO URBAN GROWTH MANAGEMENT FUNCTIONAL PLAN: Title 1. Housing Capacity

STATEWIDE PLANNING GOALS: Goal 1- Citizen Involvement; Goal 2- Land Use Planning; Goal 10- Housing; and Goal 12-Transportation including Oregon Transportation Planning Rule (OAR 660-012-0060)

SECTION II. PUBLIC COMMENTS

Public notice was mailed, posted on the property, and posted in five locations throughout the City on April 5, 2023. No public comments have been received as of April 18, 2023. Public comments are welcome up to the public hearing scheduled for Tuesday, April 25, 2023, at 7PM.

SECTION III. AGENCY COMMENTS

Staff sent e-notice to affected agencies on April 4, 2023. The following is a summary of the comments received. Copies of full comments are included in the record unless otherwise noted.

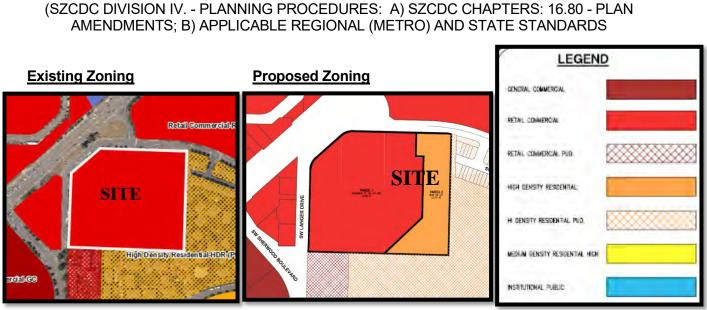
<u>Sherwood Engineering Department</u>: The Sherwood Engineering Department has provided comments that are included in this report and attached as **Exhibit B**.

<u>Clean Water Services (CWS)</u>: A CWS Pre-Screening Site Assessment dated September 8, 2022 (Case File No. 22-002509) states that the project will not significantly impact the existing or potentially sensitive area(s) found near the site, see **applicant's Exhibit F.** Jackie Humphreys memorandum dated April 11, 2023, reviewed the proposal, and requires a CWS Storm Water Connection Permit Authorization prior to plat approval and recordation. This is further discussed in this report and conditioned. **Exhibit C**

<u>Tualatin Valley Fire and Rescue (TVF&R)</u>: TVF&R Service Provider Permit, No. 2023-0027 dated March 8, 2023, was submitted with approved fire service plans, see **applicant's Exhibit K**.

<u>Oregon Department of Transportation (ODOT)</u>: Marah Danielson, Sr. Planner provided email correspondence on March 13, 2023, stating ODOT has reviewed the Transportation Planning Rule analysis and concurs with the applicants' findings that the zone change from Retail Commercial (RC) to High Density Residential (HRD) will result in a reduction of trips and therefore will not have a significant effect on State highway facilities. See **Exhibit D**.

Washington County, Pride Disposal, ODOT Rail, METRO, NW Natural Gas and Portland General Electric did not respond or provided no comments to the request for agency comments by the date of this report.



SECTION IV. MAP AMENDMENT REQUIRED FINDINGS

<u>A. SZCDC 16.80.030.B – Map Amendment</u> An amendment to the City Zoning Map may be granted, provided that the proposal satisfies

An amendment to the City Zoning Map may be granted, provided that the proposal satisfies all the applicable requirements of the adopted Sherwood Comprehensive Plan, the Transportation System Plan and this Code, and that [Items 1-4 below].

1. The proposed amendment is consistent with the goals and policies of the Comprehensive Plan and the Transportation Plan.

ANALYSIS: The eastern portion of the site is currently designated as Retail Commercial (RC). The following responses and findings address the City of Sherwood Comprehensive Plan Policies and are intended for consideration in the Type V Plan Map Amendment to replace the RC zoning designation with High Density Residential (HDR) on the vacant eastern ±3.37-acre portion of the property. The applicable sections of the Sherwood Comprehensive Plan include Strategic and Collaborative Governance and Attractive and Attainable Housing.

Sherwood Comprehensive Plan

Governance and Growth Management

Goal 1 - Coordinate with adjacent jurisdictions, local service provides and regional and state governmental agencies to manage growth and development in Sherwood.

POLICY 1.3 Routinely verify whether the City's supply of developable land is sufficient to meet short- and long-term employment and housing needs and coordinate with Metro and Washington County to request additional lands for urbanization when Sherwood's growth areas will not accommodate the 20-year projected demand for employment and/or housing.

APPLICANT'S RESPONSE: This project involves a Type V Plan Map Amendment from RC to HDR. As demonstrated in the Economic Need Analysis prepared by Johnson Economics, Inc. (Exhibit G), the City's supply of HDR land is insufficient to meet housing needs. This application will rezone ±3.37 acres of commercial land to provide additional residential land for multi-family residential homes. Therefore, the application is consistent with Goal 1 and Policy 1.3 above.

ANALYSIS: The Housing Needs Analysis (HNA) 2019-2039 concluded Sherwood has a deficit of approximately 608 homes in its 20-year supply. Of the 608 homes, there is a deficit of 145 High Density Residential units. The proposed zone change is on a piece of land that is currently vacant and will be developed with high multi-family housing in the future.

FINDING: Based on the analysis above and the applicant's response, the criteria are net. met.

Goal 3 - Ensure that the rate, amount, type, location and cost of new development will preserve and enhance Sherwood's quality of life so that it is accessible to all community members.

POLICY 3.2 Designate land uses in a manner that accommodates projected population and employment growth and ensure development is consistent and compatible with the community's needs and resources.

APPLICANT'S RESPONSE: The subject site's location and geometry/configuration present challenges to retail use in terms of visibility, access, and effective site planning. As such, this application plans to redesignate ±3.37 acres of commercial land for residential use to accommodate new housing. This project will ensure that the cost of new development at this location is consistent with the surrounding area and compatible with the community's needs for additional housing, as discussed in Economic Need Analysis (Exhibit G). Therefore, this application supports Goal 3 and Policy 3.2, above.

ANALYSIS: As stated before, the Housing Needs Analysis (HNA) 2019-2039 concluded Sherwood has a deficit of approximately 608 homes in its 20-year supply, of which the HDR zone has a deficit of 145 homes. The proposed zone change from Retail Commercial (RC) to High Density Residential (HCR) will assist in accommodating housing needs from projected population and employment growth.

FINDING: Based on the analysis above and the applicant's response, the criteria are net met.

Attractive and Attainable Housing

Goal 1 - Preserve and enhance the character of existing neighborhoods.

POLICY 1.1 Plan for a 20-year supply of suitable land for Sherwood to meet housing needs.

APPLICANT'S RESPONSE: The Sherwood 2018 *Housing Needs Analysis* (HNA) identified a significant shortage of residential land capacity across all zoning categories. According to the Economic Need Analysis (Exhibit G), "the HDR zone was found to have land capacity for 253 housing units, vs. a 20-year demand for 398 units." Upon approval, this application will add ±3.37 acres of land to the HDR zoning district, accommodating a range of approximately 56 to 80 units at a density of 16 to 24 units per acre. Therefore, this application will aid Sherwood's 20-year supply of land needed for housing. Goal 1 and Policy 1.1 are satisfied.

ANALYSIS: Staff concurs with the applicant's analysis.

FINDING: Based on the analysis above and the applicant's response, the criteria are net met.

POLICY 1.2 Identify opportunities to address land deficits shown in the Housing Needs Analysis within the existing city limits.

APPLICANT'S RESPONSE: The HNA asserts "Sherwood can accommodate about 65 percent of the forecast for new housing on areas within the City limits and Brookman Planning Area." The subject site is within Sherwood's existing city limits and the eastern ±3.37-acre portion of the site is starkly vacant in contrast to the surrounding area, as illustrated on the Preliminary Plans (Exhibit A). The HNA also acknowledges "if the City wants more multifamily housing growth in core areas of Sherwood, the City should evaluate whether to make policy changes that either increase the capacity of MDRH/HDR land or designate more land for these uses." Further, the Economic Need Analysis (Exhibit G) validates many factors that likely contribute to the site's vacant nature today, including poor business visibility, restricted access, irregular lot configuration, and retail market conditions. As discussed, an efficient site plan and updated zoning could bring life to this uniquely vacant property.

ANALYSIS: The HNA also states the City's supply of HDR land is very limited, with 17 vacant acres of HDR. The proposed zone change from RC to HDR will increase the supply of HDR land and will provide opportunities for housing growth in the core area of Sherwood.

FINDING: Based on the analysis above and the applicant's response, the criteria are net met.

POLICY 1.10 Maintain the quality of existing neighborhoods and ensure that new neighborhoods fit with Sherwood's character, landform, and urban framework.

APPLICANT'S RESPONSE: The property is located along a bustling mixed-use corridor, south of OR 99W and north of SW Century Drive. North of the site, properties are generally zoned with commercial districts, and south of the site, residential. The surrounding area is characterized by established, high-density residential developments including Sunfield Lakes Apartments, Avamere at Sherwood, Arbor Terrace, and Sherwood Village. This application will provide needed housing that fits with Sherwood's character and urban framework. Further, this area provides many walkable amenities for residents, including restaurants, commercial services, schools, and parks. Therefore, this application supports Policy 1.10.

ANALYSIS: Staff concurs with the applicant's analysis.

FINDING: Based on the analysis above and the applicant's response, the criteria are net. met.

POLICY 1.12 Encourage infill residential development in areas near shopping, parks, transit and other major public facilities and services, with a focus on opportunities in the Old Town.

APPLICANT'S RESPONSE: This property is located north of the Old Town overlay boundary, but nonetheless encourages infill residential development in line with Policy 1.12, above. As shown on the Preliminary Plans (Exhibit A), the western portion of the site is improved with the existing Sherwood Plaza strip mall and associated commercial entities. The eastern ±3.37-acre portion of the site is vacant, wedged between the backside of the shopping mall (to the west) and the carports associated with Sunfield Lakes Apartments (to the south and east). Although the vacant area of the property does not have ideal visibility or lot configuration for commercial business, it could provide an optimal residential community. Further, TriMet's Bus Line 97 route runs along the site's frontage. An eastbound transit stop is present to the west of the site's driveway approach and a westbound transit stop is available across SW Langer Drive. The surrounding area is improved with major roadways (i.e., SW Langer Drive and SW Tualatin-Sherwood Road) and pedestrian facilities, sidewalks, benches, bus stops, etc. to accommodate Sherwood residents.

ANALYSIS: Staff concurs with the applicant's analysis.

FINDING: Based on the analysis above and the applicant's response, the criteria are net. met.

POLICY 1.13 Encourage housing that is of a design and quality compatible with the neighborhood in which it is located.

APPLICANT'S RESPONSE: This project involves a Plan Map Amendment from RC to HDR. A future site plan review application will be submitted to determine compliance with specific design standards. The Conceptual Site Plan (Exhibit A) is included to illustrate a potential multi-family residential layout and demonstrate the site is planned to serve a diverse housing market. As designed, the community is anticipated to provide a variety of housing types including upper-floor and ground-level one-, two-, and three-bedroom units to accommodate a diverse range of future residents. The lot dimensional, building height, and design standards for multi-family developments are equivalent across the RC and HDR zoning districts. As such, multi-family housing will be compatible with existing high-density neighborhoods surrounding the site, including two-story townhomes and apartments.

ANALYSIS: Staff concurs with the applicant's analysis.

FINDING: Based on the analysis above and the applicant's response, the criteria are net. met.

Goal 2 - Plan new residential developments to integrate with existing Sherwood as complete neighborhoods where community members can live, learn, shop and recreate.

POLICY 2.1 Foster complete neighborhoods that provide housing choice, serve daily needs, and are walkable, connected, safe and integrated with the natural landscape.

APPLICANT'S RESPONSE: The subject site is ideal for the envisioned multi-family use and is anticipated to be compatible with the surrounding pattern of development in the area. The ±3.37-acre vacant property is nearby walkable commercial amenities and adjacent to existing residential

neighborhoods, including attached townhomes and apartments. Nearby restaurants, shopping opportunities, service establishments, and other activities will serve daily needs of residents and foster a complete neighborhood. As shown on the Preliminary Existing Conditions Plan (Exhibit A), a tree grove exists along the rear of the shopping center. Existing trees and vegetation are planned to be preserved to the greatest extent possible to shield the site from neighboring commercial activity and integrate the natural landscape into the future site plan. Therefore, the Plan Map Amendment is consistent with Goal 2 and Policy 2.1.

ANALYSIS: Staff concurs with the applicant's analysis.

FINDING: Based on the analysis above and the applicant's response, the criteria are net. met.

Goal 3 - Provide the opportunity for a variety of housing types in locations and at price points that meet the needs of current and future residents.

POLICY 3.1 Provide opportunities for the development of a range of housing types that are attainable to current and future households at all income levels, as described in the Sherwood Housing Needs Analysis, to maintain Sherwood's high quality of life.

POLICY 3.2 Identify opportunities to support the city's housing mix, to ensure the housing supply includes a variety of housing types and unit sizes that support a range of housing prices.

APPLICANT'S RESPONSE: Upon approval of this Zone Change application, the applicant plans to submit a site plan review application to accommodate multi-family housing. As shown on the Conceptual Site Plan (Exhibit A), the campus is envisioned to include a variety of housing options including upper-floor and ground-level studio, one-, two-, and three-bedroom units that will provide an array of price points for future residents. The subject site is surrounded by walkable amenities, parks, and services that will attract young couples, families, and seniors at a range of incomes. As discussed in greater detail in the Economic Need Analysis (Exhibit G), the City has a deficit of residential housing supply in every category, including HDR. An efficient site plan (subsequent to this application) will bring life to this vacant property and contribute needed housing to the City's inventory. Therefore, this application is consistent with the goals and policies above.

ANALYSIS: Staff concurs with the applicant's analysis.

FINDING: Based on the analysis above and the applicant's response, the criteria are net. met.

2. There is an existing and demonstrable need for the particular uses and zoning proposed, taking into account the importance of such uses to the economy of the City, the existing market demand for any goods or services which such uses will provide, the presence or absence and location of other such uses or similar uses in the area, and the general public good.

APPLICANT'S RESPONSE: As discussed in this written document, the property is currently zoned RC, which permits multi-family housing at an equivalent density to the HDR district if all buildings' ground floors are put to commercial uses. However, as discussed in the Economic Need

Analysis (Exhibit G), the site's location and configuration present challenges to retail use in terms of access, visibility, and cost of development. Further, according to the Sherwood's HNA, the City has a deficit of HDR designated land necessary for multifamily units. As such, although the site is unsuitable for commercial development, the Conceptual Site Plan (Exhibit A), illustrates a residential multi-family campus that has potential to thrive at this location. Therefore, this application will benefit the City by providing needed housing for current and future residents. The criterion is met.

FINDING: The applicant proposes to amend the Comprehensive Plan and Zoning Map designation for ±3.37 acres in the Retail Commercial (RC) to High Density Residential (HDR).

Demonstrable Need for Zoning Proposed

The Economic Needs Analysis by Johnson Economics, LLC, March 14, 2023, **applicant's Exhibit G**, identified the following:

- The subject site's location and configuration present challenges to retail use in terms of visibility and access, as well as effective site planning. Retail uses at this ±3.3 site would be unlikely to form a cohesive retail environment with the existing nearby shopping centers which are oriented away from the subject site.
- Residential uses at the site do not face similar challenges and are likely feasible as evidenced by the existing multi-family development in the adjoining HDR zones to the east and south. Multi-family development is a common transitional use found at the border of residential and commercial areas with proper buffering.
- Vertical mixed-use residential/commercial development is currently allowed in the RC zone at the density of the HDR zone, but this mixed-use building type is highly infeasible in this location due to increased cost of development, and low chances of success for the ground floor uses.
- Recent studies of 20-year land need adopted by the City forecasted a likely shortage of residential land in all zoning categories, including HDR, and recommended a range of strategies to address this shortage, including possible rezoning.
- The study of employment land needs forecasted slow growth in retail space demand in coming years, and a likely surplus of retail commercial zoned land to accommodate it. Recent retail market trends support a finding of relatively steady retail need in Sherwood in recent decades and slow growth in total retail space use. There is currently vacant retail space available in Sherwood's major shopping centers that would likely outcompete retail offered at the subject site with much better visibility and access.

FINDING: Based on the Economic Needs Analysis and applicant's response, staff finds that there is a demonstrated need for High Density Residential zoned property in City limits. The High Density Residential zoning designation allows for multi-family development with current standards and HDR housing is also identified as a community need. This criterion is satisfied.

3. The proposed amendment is timely, considering the pattern of development in the area, surrounding land uses, any changes which may have occurred in the neighborhood or community to warrant the proposed amendment, and the availability of utilities and services to serve all potential uses in the proposed zoning district.

APPLICANT'S RESPONSE: As discussed in this written document, this application involves a Zone Change from RC to HDR. This project will provide land for needed housing to the City of Sherwood where there is currently a demonstrable deficit of housing units. The Economic Need Analysis (Exhibit G) further details the City's housing and economic need in relation to the planned

multi-family project. Additionally, the ± 3.37 -acre vacant property is near walkable commercial amenities and adjacent to existing residential neighborhoods, including attached townhomes and apartments. As such, this location is ideal for the envisioned use and is anticipated to be compatible with the surrounding pattern of development in the area. As discussed at the pre-application conference, public utilities and infrastructure are currently, or will be, made available to serve the use. The criterion is satisfied.

ANALYSIS: As previously discussed, there is a need for additional higher density residential development. Public infrastructure is available and utilities can be constructed to serve the site when development is proposed.

The applicant has addressed the transportation system to ensure consistency with the Transportation Planning Rule. Based on that analysis and confirmed by the City's Engineering Department, the existing system can serve the site should the rezone and partition be approved.

FINDING: Based on the above discussion, the applicant meets this criterion.

4. Other lands in the City already zoned for the proposed uses are either unavailable or unsuitable for immediate development due to the location, size, or other factors.

APPLICANT'S RESPONSE: According to the Sherwood HNA (2018) a significant shortage of residential land across all zoning categories was identified. More specifically, the city has 17 acres of HDR land and the HNA supports the on-going need for residential land at all densities, including HDR zoning. As such, alternative sites are limited due to availability. This project will provide needed housing to Sherwood where there is currently a demonstrable deficit of housing units. For further information, the Economic Need Analysis (Exhibit G) details the City's housing and economic need in relation to the planned Zone Change and subsequent multi-family project.

Although not relevant to the approval criteria, the property is currently zoned RC, which permits multi-family housing only if the ground floors of all buildings are restricted to commercial use only. However, as discussed in the Economic Need Analysis (Exhibit G), the site's location and configuration present challenges to retail use in terms of access, visibility, and cost of development. Further, according to the Sherwood's HNA, the city has a deficit of 145 HDR units. Therefore, although the site is unsuitable for immediate commercial development, the Conceptual Site Plan (Exhibit A) illustrates a residential multi-family campus has potential to thrive at this location.

ANALYSIS: Per the HNA (Planning Case File, LU 2020-018), the City's supply of HDR land is very limited, with 17 vacant acres of HDR (14 acres of land within city limits and 3 acres of land within Brookman and other unincorporated areas). Since the adoption of the HNA, two parcels of HDR zoned have received land use approval, that total 1.66 acres that reduce the inventory of HDR land.

Zone	Gross Acres	Percent of Total
Land within City Limits		
Very Low Density Residential (VLDR)	24	149
Very Low Density Residential Planned Unit Development (VLDR-PUD)	1	19
Low Density Residential (LDR)	22	139
Medium Density Residential-Low (MDRL)	14	89
Medium Density Residential-High (MDRH)	21	129
High Density Residential (HDR)	14	89
Subtotal	96	555
Brookman and Other Unincorporated Areas		
Very Low Density Residential (VLDR)	1	19
Medium Density Residential-Low (MDRL)	52	309
Medium Density Residential-High (MDRH)	8	49
Medium Density Residential- Low/High* (MDRL/H)	15	89
High Density Residential (HDR)	3	29
Subtotal	79	459
Total	175	1009

Planning staff is not aware of any immediate plans to develop other vacant developable High Density Residential zoned land.

FINDING: Based on the above discussion and applicant's narrative, staff finds that this criterion is satisfied.

Consistency with the City's Transportation Systems Plan

1. The applicant shall demonstrate consistency with the Transportation Planning Rule, specifically by addressing whether the proposed amendment creates a significant effect on the transportation system pursuant to OAR 660-012-0060. If required, a Traffic Impact Analysis (TIA) shall be prepared pursuant to Section 16.106.080.

ANALYSIS: The applicant submitted a technical memorandum from Kittelson & Associates dated January 24, 2023, see Exhibit E of Application Materials. This memo evaluates the transportation impacts resulting from a zone change of approximately 3.3 acres from Retail Commercial (RC) to High Density Residential (HDR).

As summarized within the technical memorandum, the proposed change in zoning from RC to HDR would not result in a significant effect on the transportation system, as defined by the TPR because fewer vehicle trips could be realized assuming site development under the proposed zoning compared to the existing zoning. Zone change from Retail Commercial to High Density Residential will result in traffic volumes consistent with the City's adopted plans and the Transportation Planning Rule is satisfied.

Furthermore, ODOT has reviewed the Transportation Planning Rule analysis and concurs with the applicants' findings that the zone change from Retail Commercial (RC) to High Density

Residential (HRD) will result in a reduction of trips and therefore will not have a significant effect on State highway facilities (Exhibit D).

FINDING: Based on Kittelson's evaluation and ODOT's review, the proposed zone change from Retail Commercial to <u>Hight High</u> Density Residential is consistent with the City of Sherwood's Comprehensive Plan and Transportation Plan.

Applicable Regional (Metro) Standards

ANALYSIS: The only applicable Urban Growth Management Functional Plan criteria are found in Title 1 – Housing Capacity. The City of Sherwood is currently in compliance with the Functional Plan and any amendment to the Comprehensive Plan and Zoning Map must show that the community continues to comply.

The proposed zoning map amendment has the potential to increase Sherwood's overall housing capacity by providing the opportunity for multi-family development.

FINDING: Based on the analysis above, the Zoning Map amendment is consistent with the Metro Functional Plan criteria and the City would continue to comply if the request were approved.

Applicable State Standards

The applicable Statewide Planning Goals include Goals 1, 2, 10, and 12. Statewide Planning Goals 3, 4, 5, 6, 7, 8, 9, 13, 14, 15, 16, 17, 18, and 19 do not specifically apply to this proposed plan amendment.

Goal 1: Citizen Involvement

ANALYSIS: Staff utilized the public notice requirements of the Code to notify the public of this proposed plan amendment. The City's public notice requirements have been found to comply with Goal 1 and therefore, this meets Goal 1. A neighborhood meeting was held on January 26, 2023, prior to the applicant's submittal to the City.

The application is being discussed and decided by the City Council after a public hearing and recommendation from Planning Commission, made after holding a public hearing.

Finding: The proposal is consistent with Goal 1.

Goal 2: Land Use

ANALYSIS: The Sherwood Comprehensive Plan is acknowledged to be in compliance with the Statewide Planning Goals and provides, goals, polices and strategies, and procedures for reviewing and evaluating land use request. The proposed map amendment, as demonstrated in this staff report, is processed in compliance with local, regional and state requirements.

FINDING: Based on the above discussion, staff finds that Goal 2 is satisfied.

GOAL 10: Housing

ANALYSIS: Goal 10 requires cities to complete an inventory of buildable residential lands and to encourage the availability of adequate numbers of housing units in price and rent rages commensurate with the financial capabilities of its households. Sherwood has recently adopted a HNA for the 20-year planning period of 2019-2039 (Planning Case File LU 2020-018). Sherwood's primary obligations under Goal 10 are to: Designate land in a way that 50% of new housing could be either multi-family or single-family attached (e.g. townhomes); Provide opportunities to achieve an average density of six dwelling units per net acre; and provide opportunities for development of needed housing types: single-family detached, single-family attached, and multi-family housing. Sherwood has designated land through its existing zoning map that allows for 50% of new housing to be either multi-family or single-family attached. Sherwood has a deficit of land for housing (HNA Table 9, below). Sherwood has a deficit of land for 608 dwelling units. The largest deficits are in Medium Density Residential-Low (154 dwelling units), Medium Density Residential-High (252 dwelling units), and High Density Residential (145 dwelling units). The conclusion from Table 9 is that the current inventory of buildable residential land is not sufficient to accommodate Sherwood's expected growth. To comply with Goal 10, the City will need to either change its policies to allow for more development on the inventory of vacant land, request a UGB expansion from Metro, or both.

The zone change proposal will allow for more inventory of HDR zoned land to meet housing demands for HDR housing types. In addition, the zone change supports the ongoing need to provide housing for all income levels within the Sherwood community.

Zone	Capacity (Needed Densities)	Housing Demand	Comparison Capacity <i>minus</i> Demand (dwelling units)
Very Low Density Residential	76	95	-19
Low Density Residential	144	182	-38
Medium Density Residential-Low	382	536	-154
Medium Density Residential-High	266	518	-252
High Density Residential	253	398	-145
Total	1,121	1,729	-608

Table 9. Comparison of capacity of existing residential land with demand for new dwelling units, dwelling units, Sherwood planning area, 2019-2039

Source: ECONorthwest Note: DU is dwelling unit,

FINDING: The City of Sherwood meets Goal 10 requirements, and the proposal supports housing needs of the community.

Goal 12: Transportation

FINDING: As discussed earlier in this report, the proposed amendment is consistent with the "Transportation Planning Rule" which implements Goal 12. The proposed amendment does not affect the functional classification of any streets within the City's TSP.

Staff Assessment and Recommendation on Proposed Zoning Map Amendment

Based on the analysis above, the applicant's submittal information to make findings in support of the proposed amendment. Staff recommends that the Planning Commission forward a recommendation of **APPROVAL** of the proposed Zoning Map Amendment to the City Council as proposed, in Section IV, of this staff report.

V. PARTITION REVIEW REQUIRED FINDINGS

(16.122 Land Partitions and 16.128 Land Division Design Standards)

Chapter 16.122- Land Partitions

Partitions shall not be approved unless:

A. The partition complies with applicable zoning district standards and design standards in Division II, and all provisions of Divisions IV, VI, VIII and IX, and complies with Chapter

16.128 (Land Division Design Standards).

FINDING: The applicable zoning district are Retail Commercial (RC) and High Density Residential (HDR). The applicable zoning districts and design standards are discussed in this staff report. This standard is met.

B. The partition dedicates to the public all required common improvements and areas including but not limited to streets, parks, floodplains, and sanitary sewer, storm water, and water supply systems.

ANALYSIS: As discussed in detail below, the applicant is required to dedicate right-of-way frontage along SW Langer Drive. Furthermore, an 8-foot Public Utilities Easement (PUE) is required along SW Langer Drive frontage. No other park, floodplain, sanitary sewer, storm water or water supply system dedication is necessary with this project.

FINDING: This criterion is satisfied as conditioned below in Section 16.106.

- C. Adequate water, sanitary sewer and other public facilities exist to support the proposed use of the partitioned land, as determined by the City and are in compliance with City standards. For the purposes of this section:
 - 1. Connection to the City water supply system shall be deemed to be adequate water service.

ANALYSIS: As discussed in detail below, the existing shopping center on Parcel 1 is served by public water. The proposed eastern parcel, Parcel 2, has access to a nearby public water line within SW Langer Drive.

FINDING: This criterion is satisfied as condition below in Section 16.112.

2. Connection to the City sewer system shall be deemed to be adequate sanitary sewer service if sewer lines are within three-hundred (300) feet of the partition or if the lots created are less than 15,000 square feet in area. Installation of private sewage disposal facilities shall be deemed adequate on lots of 15,000 square feet or more if the private system is permitted by County Health and City sewer lines are not within three-hundred (300) feet.

ANALYSIS: As discussed in detail below, the existing shopping center on Parcel 1 is served by public sanitary sewer. The proposed eastern parcel, Parcel 2, has access to a nearby public sanitary sewer within SW Langer Drive.

FINDING: This criterion is satisfied as condition below in Section 16.110.

3. The adequacy of other public facilities such as storm water and streets shall be determined by the City Manager or his/her designee based on applicable City policies, plans and standards for said facilities.

ANALYSIS: As discussed in detail below, the existing shopping center on Parcel 1 is served by public storm sewer. The proposed eastern parcel, Parcel 2, has access to a nearby public storm sewer within SW Langer Drive. Both parcels have access to a public street, SW Langer Drive.

FINDING: This criterion is satisfied as condition below in Sections 16.106 and 16.114.

D. Adjoining land can be developed, or is provided access that will allow future development, in accordance with this Code.

FINDING: Neighboring lots to Parcels 1 and 2 are fully developed with existing access from SW Langer Drive. This criterion is met.

E. Future Development Ability

In addition to the findings required by Section 16.122.010, the City Manager or his/her designee must find, for any partition creating lots averaging one (1) acre or more, that the lots may be re-partitioned or resubdivided in the future in full compliance with the standards of this Code. The City Manager or his/her designee may require the applicant to submit partition drawings or other data confirming that the property can be resubdivided. If re-partitioning or resubdividing in full compliance with this Code is determined not to be feasible, the City Manager or his/her designee shall either deny the proposed partition, require its redesign, or make a finding and condition of approval that no further partitioning or subdivision may occur, said condition to be recorded against the property.

FINDING: Both parcels are more than one acre in size. Parcel 1 is fully developed with a retail mall and Parcel 2 will be fully developed once the future multi-family development is built. Future development ability is met.

F. 16.122.030 - Final Partition Plat....

FINDING: The final plat will be submitted and reviewed in accordance with all standards and procedures upon approval of the preliminary plat.

16.122.040 - Future Subdivision Compliance... FINDING:

Not applicable.

G. 16.122.050 - Filing and Recording Requirements

A. Generally

Within twelve (12) months after City approval of a land partition, a partition plat shall be submitted to the County in accordance with its final partition plat and recording requirements.

B. Time Limit

The applicant shall submit the copy of the recorded partition to the City within 30 days of recording, and shall be completed prior to the issuance of any building permits on the re- configured lots.

C. Extension

After expiration of the twelve (12) months period following partition approval, the partition must be resubmitted for new approval. The City Manager or his/her designee may, upon written request by the applicant, grant an extension up to twelve (12) months upon a written finding that the facts have not changed to an extent sufficient to warrant re-filing of the partition and that no other development approval would be affected. For *partitions* granted between January 1, 2007 and December 31, 2009, the approval shall be extended until December 31, 2013.

CONDITION: A5 Within 12 months of approval of this land partition, the final plat shall be submitted to the County in accordance with final plat standards and/or conditions and all required recording requirements.

Chapter 16.128 - LAND DIVISION DESIGN STANDARDS

16.128.10 - Blocks

A. Connectivity

1. Block Size

The length, width, and shape of blocks shall be designed to provide adequate building sites for the uses proposed, and for convenient access, circulation, traffic control and safety.

2. Block Length

Block length standards shall be in accordance with <u>Section</u> <u>16.108.040</u>. Generally, blocks shall not exceed five-hundred thirty (530) feet in length, except blocks adjacent to principal arterial, which shall not exceed one thousand eight hundred (1,800) feet. The extension of streets and the formation of blocks shall conform to the Local Street Network map contained in the Transportation System Plan.

3. Pedestrian and Bicycle Connectivity. Paved bike and pedestrian accessways shall be provided on public easements or right-of-way consistent with Figure 7.401.

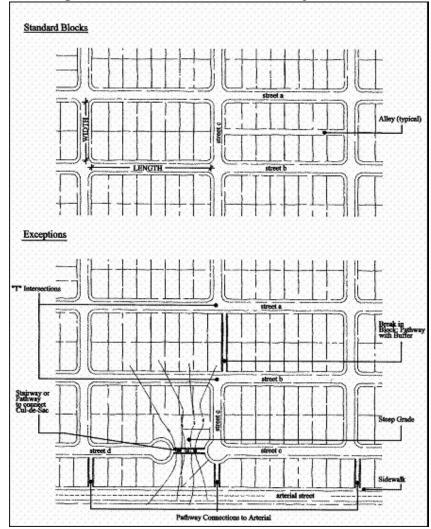


Figure 7.401 — Block Connectivity

ANALYSIS: ANALYSIS: The proposal is for a two-lot partition and no new streets or blocks will be created. Access for both parcels are obtained from SW Langer Drive. Parcel 1 is fully developed with a shopping mall and internal sidewalks connects to the public street system. To fully develop Parcel 2 in the future, a site plan land use review will be required, and site access and pedestrian connections will be reviewed then.

FINDING: Based on the analysis above, this standard is met.

B. Utilities Easements for sewers, drainage, water mains, electric lines, or other utilities shall be dedicated or provided for by deed. Easements shall be a minimum of ten (10) feet in width and centered on rear or side lot lines; except for tie-back easements, which shall be six (6) feet wide by twenty (20) feet long on side lot lines at the change of direction.

ANALYSIS: As discussed in detail below, Division VI-Public Improvement, utility easements for sewer, drainage, and water will be dedicated and reflected on the plat. An 8-foot wide

Public Utility Utilities Easement is also required along SW Langer Drive frontage.

FINDING: This standard is met as conditioned under Division IV-Public Improvements.

C. Drainages Where a subdivision is traversed by a watercourse, drainage way, channel or street, drainage easements or rights-of-way shall be provided conforming substantially to the alignment and size of the drainage.

FINDING: Watercourse, drainage ways, or channels are not present on the property. The criteria does not apply.

16.128.020 - Pedestrian and Bicycle Ways

Pedestrian or bicycle ways may be required to connect cul-de-sacs, divide through an unusually long or oddly shaped block, or to otherwise provide adequate circulation.

ANALYSIS: Parcel 1 is fully developed with a shopping mall with internal pedestrian circulation. Parcel 2 development will be required to go through a Site Plan land use review and pedestrian and bicycle circulation will be addressed then.

FINDING: Based on the analysis above, this standard is met.

16.128.30 - Lots

A. Size and Shape

Lot size, width, shape, and orientation shall be appropriate for the location and topography of the subdivision or partition, and shall comply with applicable zoning district requirements, with the following exception:

1. Lots in areas not served by public sewer or water supply shall conform to any special County Health Department standards.

ANALYSIS: The parcels proposed within the two-lot partition are designed to conform to the applicable zoning district requirement. As described in this report, both parcels meet the lot size and shape requirements. Both parcels do will be served by public sewer and water.

FINDING: Based on the analysis above, this standard is met.

B. Access

All lots in a subdivision shall abut a public street, except as allowed for infill development under <u>Chapter 16.68</u>.

ANALYSIS: As shown in the Preliminary Plat both parcels abut a public street (SW Langer Drive).

FINDING: Based on the analysis above, this standard is met.

C. Double Frontage

Double frontage and reversed frontage lots are prohibited except where essential to provide separation of residential development from railroads, traffic arteries, adjacent nonresidential uses, or to overcome specific topographical or orientation problems. A five (5) foot wide or greater easement for planting and screening may be required.

FINDING: Based on the Preliminary Plat, Parcel 2 does not have double or reverse frontage. The criterion is not applicable.

D. Side Lot Lines Side lot lines shall, as far as practicable, run at right angles to the street upon which the lots face, except that on curved streets side lot lines shall be radial to the curve of the street.

ANALYSIS: All side lot lines run at right angles, as far as practicable, to SW Langer Drive.

FINDING: Based on the analysis above, the standard is met.

E. Grading

Grading of building sites shall conform to the following standards, except when topography of physical conditions warrants special exceptions:

- 1. Cut slopes shall not exceed one (1) and one-half (1 1/2) feet horizontally to one (1) foot vertically.
- 2. Fill slopes shall not exceed two (2) feet horizontally to one (1) foot vertically.

ANALYSIS: The application involves dividing the property into two separate parcel and does not currently include physical site alterations. Parcel 1 has an existing retail mall and Parcel 2 is vacant however, the applicant has stated a land use proposal for site development will be forthcoming. Preliminary site grading design and private and public infrastructure improvements will be reviewed at time of future site plan review for Parcel 2.

FINDING: Based on the analysis above, this standard is met.

VI. APPLICABLE CODE PROVISIONS

A. Division II- Land Use and Development

Chapter 16.12 - RESIDENTIAL LAND USE DISTRICTS

16.12.010 Purpose and Density Requirements

16.12.010.E. High Density Residential (HDR)

The HDR zoning district provides for higher density multi-family housing and other related uses with density of 16.8 to 24 dwelling units per acre (except middle

housing types pursuant to 16.12.010.F). Minor land partitions shall be exempt from the minimum density requirement.

16.12.020 Allowed Residential Land Uses

Α. **Residential Land Uses**

The table below identifies the land uses that are allowed in the Residential Districts. The specific land use categories are described and defined in Chapter 16.10.

USES	HDR
Multi-Family Dwellings	Ρ

ANALYSIS: This proposal is for a zone change, from RC to HDR) and a two-lot partition. The applicant's narrative states that Parcel 2 will ultimately be developed with multi-family housing, a permitted use within the HDR zone. This proposal does not include development on Parcel 2. A Site Plan Land Use Review will be required for the future multi-family and density compliance will be determined then.

FINDING: Based on the analysis above, the criteria are met.

16.12.030 Residential Land Use Development Standards ***

C. Development Standards per Residential Zone	
Development Standard by Residential Zone-	HDR
Minimum Lot areas: (in square ft.)	
 Multi-Family Dwelling: for the first 2 units 	8,000
Multi-Family Dwelling: each additional unit after first 2	1,500
Minimum Lot width at front property line: (in feet)	25
Minimum Lot width at building line ^{2:} (in feet)	
Multi-Family dwelling	60
Minimum Lot Depth	80

ANALYSIS: If the zone change from RC to High Density Residential (HDR) is approved, development standards of the HDR would apply. Proposed Parcel 2 is ±3.37 acres in size and has a lot width at least 25 feet and a lot depth of at least 80 feet, meeting the minimum lot dimensions required above. A Site Plan Review will be required for future development of Parcel 2 and specific development standards related to building siting will be reviewed then.

FINDING: Based on the discussion above, the criteria are met.

16.12.050 - Flood Plain

Except as otherwise provided, Section 16.134.020 shall apply.

FINDING: The site is not within a flood plain; neither this section nor Section 16.134.020 apply to this development. This criterion is not applicable.

Chapter 16.22 - COMMERCIAL LAND USE DISTRICTS

ANALYSIS: Since the retail mall was approved in 1977 and changes to the retail mall are not proposed, the applicable Retail Commercial development standards addresses the proposed partition, creating Parcel 1.

16.22.030 - Development Standards

A. Generally

No lot area, setback, yard, landscaped area, open space, off-street parking or loading area, or other site dimension or requirement, existing on, or after, the effective date of this Code shall be reduced below the minimum required by this Code. Nor shall the conveyance of any portion of a lot for other than a public use or right-of-way, leave a lot or structure on the remainder of said lot with less than minimum Code dimensions, area, setbacks or other requirements, except as permitted by Chapter 16.84. (Variance and Adjustments)

B. Development Standards

Except as otherwise provided, required minimum lot areas, dimensions and setbacks shall be provided in the following table.

	Retail Commercial Standards	Proposed Parcel 1
Lot area	5,000 sq. ft	±9.88 acres
Lot width at front property line	40 ft	±200 ft.
Lot width at building line	40 ft	±200 ft.
Rear yard setback ⁹	0	±10 ft

Chapter 16.70 General Provisions

16.70.010 Pre-Application Conference

Pre-application conferences are encouraged and shall be scheduled to provide applicants with the informational and procedural requirements of this Code; to exchange information regarding applicable policies, goals and standards of the Comprehensive Plan; to provide technical and design assistance; and to identify opportunities and constraints for a proposed land use action. An applicant may apply at one time for all permits or zone changes needed for a development project as determined in the pre-application conference.

ANALYSIS: Although not a requirement, the applicant requested and attended a pre-application conference (PAC 2022-007) with City staff on September 29, 2022 to discuss a zone change, partition and developing the property with multi-family dwellings.

16.70.020 Neighborhood Meeting

- A. The purpose of the neighborhood meeting is to solicit input and exchange information about the proposed development.
- B. Applicants of Type III, IV and V applications are required to hold a meeting, at a public location for with adjacent property owners and recognized neighborhood organizations that are within 1,000 feet of the subject application, prior to submitting their application to the City. Affidavits of mailing, sign-in sheets and a summary of the meeting notes shall be included with the application when submitted. Applicants for Type II land use action are encouraged, but not required to hold a neighborhood meeting.

ANALYSIS: The applicant held a neighborhood meeting on January 26, 2023 at the Marjorie Stewart Community Center (21907 SW Sherwood Blvd). One individual signed the Sign-In sheet. As stated in the applicant's narrative, questions were related to proposed development, site access, and limitations of the existing RC zone for multi-family housing.

FINDING: The applicant held a neighborhood meeting on January 26, 2023 and provided the materials along with this application that demonstrate that they complied with the requirements for neighborhood meetings.

B. Division VI – PUBLIC IMPROVEMENTS

STAFF RESPONSE: Engineering staff has reviewed the information provided by the applicant. Final construction plans will need to meet the standards established by the City of Sherwood and Clean Water Services (CWS), in addition to requirements established by other jurisdictional agencies providing land use comments.

Chapter 16.106 – Transportation Facilities

16.106.020 - Required Improvements

A. Generally

Except as otherwise provided, all developments containing or abutting an existing or proposed street, that is either unimproved or substandard in right-of-way width or improvement, shall dedicate the necessary right-of-way prior to the issuance of building permits and/or complete acceptable improvements prior to issuance of occupancy permits. Right-of-way requirements are based on functional classification of the street network as established in the Transportation System Plan, Figure 15.

ANALYSIS: Craig Christensen, City of Sherwood Engineering Department provided the following Transportation comments as reflected in Exhibit B.

As part of the land use zone change submission for the subject property, a memorandum showing that the proposed use for the site will generate less traffic than a commercial development was included. Since no traffic is generated by a partition nor by a zone change, there are no traffic impacts to the public street system that require construction of public improvements at this time.

The subject property has street frontage along SW Langer Drive (Collector Street). The majority of the site has 50 feet of half street right-of-way except the eastern portion which has 33 feet of half street right-of-way. The city standard for a 3-lane collector status street is 38 feet in a residential area. Therefore, the subject development will need to dedicate right-of-

way as necessary to meet a minimum 38-foot half street right-of-way width.

The proposed new eastern parcel, Parcel 2, due to existing driveway layouts along SW Langer Drive, can't have direct access onto SW Langer Drive. Therefore, the subject development will need to provide an access easement(s) as necessary to allow for future vehicular access to the eastern parcel.

FINDINGS: The criteria are not met as discussed above but can be satisfied as conditioned below.

CONDITION OF APPROVAL: B1 Prior to Final Plat, the developer shall dedicate right-ofway along the subject property frontage of SW Langer Drive as necessary for a 38-foot half street right-of-way section meeting the approval of the Sherwood Engineering Department.

CONDITION OF APPROVAL: B2 Prior to Final Plat, the developer shall dedicate an 8-foot wide PUE along the subject property frontage of SW Langer Drive meeting the approval of the Sherwood Engineering Department unless otherwise approved by the City Engineer.

CONDITION OF APPROVAL: B3 Prior to Final Plat, the developer shall dedicate/obtain a private access easement(s) to the benefit of the proposed Parcel 2 for vehicular access to SW Langer Drive meeting the approval of the Sherwood Engineering Department.

B. Existing Streets

Except as otherwise provided, when a development abuts an existing street, the improvements requirement shall apply to that portion of the street right-of-way located between the centerline of the right-of-way and the property line of the lot proposed for development. In no event shall a required street improvement for an existing street exceed a pavement width of thirty (30) feet.

ANALYSIS: No development is proposed with this application. This criterion is satisfied as discussed and conditioned above.

- C. Proposed Streets
 - 1. Except as otherwise provided, when a development includes or abuts a proposed street, in no event shall the required street improvement exceed a pavement width of forty (40) feet.
 - 2. Half Streets: When a half street is created, a minimum of 22 feet of driving surface shall be provided by the developer.

ANALYSIS: No development is proposed with this application. This criterion is satisfied as discussed and conditioned above.

- D. Extent of Improvements
 - 1. Streets required pursuant to this Chapter shall be dedicated and improved consistent with Chapter 6 of the Community Development Plan, the TSP and applicable City specifications included in the City of Sherwood Construction Standards. Streets shall include curbs, sidewalks, catch basins, street lights, and street trees. Improvements shall also include any bikeways designated on the Transportation System Plan map. Applicant may be required to dedicate land for required public improvements only when the exaction is directly related to and roughly proportional to the impact of the development, pursuant

to Section 16.106.090.

ANALYSIS: No development is proposed with this application. This criterion is satisfied as discussed and conditioned above.

- 2. If the applicant is required to provide street improvements, the City Engineer may accept a future improvements guarantee in lieu of street improvements if one or more of the following conditions exist, as determined by the City:
 - a. A partial improvement is not feasible due to the inability to achieve proper design standards;
 - b. A partial improvement may create a potential safety hazard to motorists or pedestrians.
 - c. Due to the nature of existing development on adjacent properties it is unlikely that street improvements would be extended in the foreseeable future and the improvement associated with the project under review does not, by itself, provide a significant improvement to street safety or capacity;
 - d. The improvement would be in conflict with an adopted capital improvement plan;
 - e. The improvement is associated with an approved land partition on property zoned residential use and the proposed land partition does not create any new streets; or
 - f. Additional planning work is required to define the appropriate design standards for the street and the application is for a project that would contribute only a minor portion of the anticipated future traffic on the street.

ANALYSIS: The applicant is not required to provide street improvements at this time. Therefore, these criteria are not applicable.

16.110 – SANITARY SEWERS

Sanitary sewers shall be installed to serve all new developments and shall connect to existing sanitary sewer mains. Sanitary Sewers shall be constructed, located, sized and installed at standards consistent 16.110.

ANALYSIS: The following items have been identified from the application submittal:

Currently, the existing shopping center on Parcel 1 is served by public sanitary sewer. The proposed eastern parcel, Parcel 2, has access to a nearby public sanitary sewer within SW Langer Drive.

Since both new parcels have public sanitary sewer service or access to public sanitary sewer service, there are no public sanitary sewer extensions necessary as a result of this land use unless otherwise required by Clean Water Services (CWS).

Currently, there is an 8-inch diameter public sanitary sewer within the southwest corner of the subject property. This public sanitary sewer will need a public sanitary sewer easement dedicated to the city of Sherwood.

FINDING: The applicant does not meet this standard but can as conditioned below.

CONDITION OF APPROVAL: B4 Prior to Final Plat, any public sanitary sewer located within the subject property that is not within a public sanitary sewer easement shall have a public sanitary sewer easement dedicated to the city of Sherwood meeting the approval of the Sherwood Engineering Department.

16.112– WATER SUPPLY

16.112.010 Required Improvements

Water lines and fire hydrants conforming to City and Fire District standards shall be installed to serve all building sites in a proposed development. All waterlines shall be connected to existing water mains or shall construct new mains appropriately sized and located in accordance with the Water System Master Plan.

Currently, the existing shopping center on Parcel 1 is served by public water. The proposed eastern parcel, Parcel 2, has access to a nearby public water line within SW Langer Drive. Since both new parcels have public water service or access to public water service, there are no public water line extensions necessary as a result of this land use.

Currently, there is an 8-inch diameter public water main west of the commercial building within private property. This public water line will need a public water line easement dedicated to the City of Sherwood.

Currently, there is a 6-inch diameter fire line east of the commercial building within private property. A backflow device within a vault shall be installed on this water line as near as possible to the public right-of-way. Fire line beyond this new backflow will be privately owned. This water line will need a public water line easement dedicated to the city of Sherwood.

FINDING: The applicant does not meet this standard but can as conditioned below.

CONDITION OF APPROVAL: C1 Prior to Approval of the Engineering Public Improvement Plans, a backflow device within a vault shall be installed on the existing water line east of the existing commercial building meeting the approval of the Sherwood Engineering Department.

CONDITION OF APPROVAL: B5 Prior to Final Plat, any public water line located within the subject property that is not within a public water line easement shall have a public water line easement dedicated to the city of Sherwood meeting the approval of the Sherwood Engineering Department.

16.114 – STORM WATER

Storm water facilities, including appropriate source control and conveyance facilities, shall be installed in new developments and shall connect to the existing downstream drainage systems consistent with the Comprehensive Plan and the requirements of the Clean Water Services water quality regulations contained in their Design and Construction Standards R&O 04-9, or its replacement.

ANALYSIS: The following items have been identified from the applicant's submittal:

Currently, the existing shopping center on Parcel 1 is served by public storm sewer. The proposed eastern parcel, Parcel 2, has access to a nearby public storm sewer within SW Langer Drive. Since both new parcels have public storm sewer service or access to public storm sewer service, there are no public storm sewer extensions necessary as a result of this land use unless otherwise required by Clean Water Services (CWS).

Currently, there is an 18-inch diameter public storm sewer within the southwest corner of the subject property. This public storm sewer will need a public storm sewer easement dedicated to the City of Sherwood.

Currently, there are two catch basins within SW Langer Drive that have storm sewer piping that connects to on-site private storm sewer piping. This public storm sewer will need a public storm sewer easement dedicated to the City of Sherwood. Also, the private storm sewer on-site receiving storm runoff from these catch basins will need a public drainage easement dedicated to the City of Sherwood to allow for this storm runoff conveyance.

No new/modified impervious area is part of this land use application, therefore no conditions for water quality/hydro-modification facilities is required at this time unless otherwise conditioned by CWS.

The applicant included a CWS Pre-Screening Site Assessment dated September 8, 2022 (Case File No. 22-002509) stating that the project will not significantly impact the existing or potentially sensitive area(s) found near the site, see **applicant's Exhibit F.** Furthermore, Jackie Humphreys memorandum dated April 11, 2023, reviewed the proposal, and requires a CWS Storm Water Connection Permit Authorization prior to plat approval and recordation. **Exhibit C**

FINDING: The applicant does not meet this standard but can as conditioned below.

CONDITION OF APPROVAL: B6 Prior to Final Plat, any private storm sewer lines within the subject property receiving water from a public catch basin shall have a public storm drainage easement dedicated to the city of Sherwood meeting the approval of the Sherwood Engineering Department.

CONDITION OF APPROVAL: B7 Prior to Final Plat, any public storm sewer located within the subject property that is not within a public storm sewer easement shall have a public storm sewer easement dedicated to the city of Sherwood meeting the approval of the Sherwood Engineering Department.

CONDITION OF APPROVAL: B8 Prior to Final Plat, a CWS Storm Water Connection Permit Authorization shall be obtained.

<u>CONDITION OF APPROVAL: B9 9 Prior to Final Plat, an Engineering Compliance Agreement shall be executed between the developer and the City of Sherwood.</u>

16.116 FIRE PROTECTION

16.116.010 Required Improvements

When land is developed so that any commercial or industrial structure is further than two hundred and fifty (250) feet or any residential structure is further than five hundred (500) feet from an adequate water supply for fire protection, as determined by the Fire District, the developer shall provide fire protection facilities necessary to provide adequate water supply and fire safety.

ANALYSIS: The applicant provided a Service Provider Permit from TVF&R, No. 2023-0027 dated March 8, 2023, **applicant's Exhibit K**. The proposed partition was approved by Jason Arn, Deputy Fire Marshall.

FINDING: Based on the analysis above, this standard is met.

16.118 PUBLIC AND PRIVATE UTILITIES

16.118.010 Purpose

Public telecommunication conduits as well as conduits for franchise utilities including, but not limited to, electric power, telephone, natural gas, lighting, and cable television shall be installed to serve all newly created lots and developments in Sherwood.

16.118.020 Standard

- A. Installation of utilities shall be provided in public utility easements and shall be sized, constructed, located and installed consistent with this Code, Chapter 7 of the Community Development Code, and applicable utility company and City standards.
- B. Public utility easements shall be a minimum of eight (8) feet in width unless a reduced width is specifically exempted by the City Engineer. An eight-foot wide public utility easement (PUE) shall be provided on private property along all public street frontages. This standard does not apply to developments within the Old Town Overlay.

ANALYSIS: There are currently overhead utility lines along the subject property frontage, however, since no site development is occurring at this time, undergrounding of the overhead utilities is not required.

Since the subject development does not include land use for a site plan, no Sherwood Broadband improvements will be required at this time.

FINDING: Based on the analysis above, these standards will be met when a land use application is submitted and is reviewed for compliance with this standard.

Based upon review of the applicant's submittal information, review of the code, agency comments, and consideration of the applicant's submittal, staff finds that the proposed Zone Change and Partition does not fully comply with the standards but can be conditioned to comply.

Therefore, staff recommends <u>APPROVAL</u> of Sherwood Plaza Zone Change and Minor Land **Division Land Use Application (Case File No: LU 2023-005 PA/MLP)** with the following conditions of approval:

VII. CONDITIONS OF APPROVAL

A. <u>General Conditions</u>

- 1. Compliance with the Conditions of Approval is the responsibility of the developer or its successor in interest.
- 2. This land use approval shall substantially comply with the submitted preliminary site plans and narrative dated March 23, 2023 and prepared by AKS Engineering & Forestry, except as indicated in the following conditions of the Notice of Decision.
- 3. The developer/owner/applicant is responsible for all costs associated with private/public facility improvements.
- 4. This approval does not negate the need to obtain permits, as appropriate from other local, state or federal agencies even if not specifically required by this decision.
- 5. Within 12 months of approval of this land partition, the final plat shall be submitted to the County in accordance with final plat standards and/or conditions and all required recording requirements.

B. Prior to Recording of Final Plat

- 1. Prior to Final Plat, the developer shall dedicate right-of-way along the subject property frontage of SW Langer Drive as necessary for a 38-foot half street right-of-way section meeting the approval of the Sherwood Engineering Department.
- 2. Prior to Final Plat, the developer shall dedicate an 8-foot wide PUE along the subject property frontage of SW Langer Drive meeting the approval of the Sherwood Engineering Department unless otherwise approved by the City Engineer.
- 3. Prior to Final Plat, the developer shall dedicate/obtain a private access easement(s) to the benefit of the proposed Parcel 2 for vehicular access to SW Langer Drive meeting the approval of the Sherwood Engineering Department.
- 4. Prior to Final Plat, any public sanitary sewer located within the subject property that is not within a public sanitary sewer easement shall have a public sanitary sewer easement dedicated to the city of Sherwood meeting the approval of the Sherwood Engineering Department.
- 5. Prior to Final Plat, any public water line located within the subject property that is not within a public water line easement shall have a public water line easement dedicated to the city of Sherwood meeting the approval of the Sherwood Engineering Department.
- 6. Prior to Final Plat, any private storm sewer lines within the subject property receiving water from a public catch basin shall have a public storm drainage easement dedicated to the city of Sherwood meeting the approval of the Sherwood Engineering Department.
- 7. Prior to Final Plat, any public storm sewer located within the subject property that is not within a public storm sewer easement shall have a public storm sewer easement dedicated to the city of Sherwood meeting the approval of the Sherwood Engineering Department.
- 8. Prior to Final Plat, a CWS Storm Water Connection Permit Authorization shall be obtained.
- 9. Prior to Final Plat, an Engineering Compliance Agreement shall be executed between the developer and the City of Sherwood.

C. Prior to Engineering Plan Approval of the Public Improvement Plans:

1. Prior to Approval of the Engineering Public Improvement Plans, a backflow device within a vault shall be installed on the existing water line east of the existing commercial building meeting the approval of the Sherwood Engineering Department.

VIII. Exhibits

- A. Applicant's submittal with narrative and supporting documents dated March 23, 2023
- B. Engineering comments dated April 23, 2019
- C. Clean Water Services comments dated April 11, 2023
- D. ODOT comments dated April 12, 2019



March 23, 2023

Joy Chang, Senior Planner Planning Department City of Sherwood 22560 SW Pine Street Sherwood, OR 97140

RE: Sherwood Plaza Apartments, Zone Change and Partition Case File LU 2023-005 PA / MLP – Completeness Review

Dear Joy,

Thank you for reviewing the Zone Change and Partition application for the Sherwood Plaza Apartments. This letter and accompanying information respond to your request for additional information that we received in the letter dated March 14, 2023 (attached). The list of additional information requested is shown below in italics, with the Applicant's response directly below.

Required Information

- 1. Existing Conditions Plan The application has included an existing conditions plan. The existing conditions plan needs to show the public water line and easements. Furthermore, the plans need to show any sanitary sewer easements within the property to the east.
- **Response:** As discussed with engineering staff, the offsite public water and sanitary sewer lines described above were not able to be field located and do not appear to be within public utility easements (i.e. only a 30-foot public ingress-egress easement is shown). An as-built request form was submitted to the City on March 21 and staff provided the Sunfield Lakes Apartments Water and Sanitary Sewer Plans dated June 6, 1996 (i.e. as-builts were not found). The Existing Conditions Plan (Exhibit A) has been updated to show the items above, as described in Note 7. It is worth noting feasible connection to public services is planned to be made on the north side of the site along SW Langer Drive, as discussed in the application materials. All of the requested information has been provided.
 - 2. Transportation Of any access easements are necessary through Parcel 1 of the partition, add to the preliminary partition plan.
- **<u>Response:</u>** Please see the Preliminary Partition Plan (Exhibit A) updated to show a proposed access easement through Parcel 1. All of the requested information has been provided.
 - 3. Water Show the public water line that is located within the property to the east of the subject property.
- **Response:** As discussed with engineering staff, the offsite public water and sanitary sewer lines described above were not able to be field located and do not appear to be within public utility easements (i.e. only a 30-foot public ingress-egress easement is shown). An as-built request form was submitted to the City on March 21 and staff provided the Sunfield Lakes Apartments Water and Sanitary Sewer Plans dated June 6, 1996 (i.e. as-builts were not

found). The Existing Conditions Plan (Exhibit A) has been updated to show the items above, as described in Note 7. It is worth noting feasible connection to public services is planned to be made on the north side of the site along SW Langer Drive, as discussed in the application materials. All of the requested information has been provided.

Advisory Comments

4. Economic Needs Analysis (Exhibit G) and the Narrative – Staff has reviewed the applicant's Economic Needs Analysis and compared the data to the Adopted HNA. Some of the data quoted are incorrect. The analysis and narrative needs to be updated with the correct data. See attached Ordinance 2020-010 Adopted HNA pages 41-42.

<u>Response:</u> Please see the updated Economic Needs Analysis (Exhibit G) and revised narrative reflecting the comment above. All of the requested information has been provided.

Thank you for your review of the updated materials for the Zone Change and Partition application involving the Sherwood Plaza Apartments site. With this information, we believe the application is now complete. Due to project time constraints, we respectfully request, per Oregon Revised Statute (ORS) 227.178(2)(a), below, that the subject application be deemed complete with this resubmittal so that the land use review process may proceed.

If you have any questions, please contact me at (503) 563-6151. We appreciate your assistance in reviewing our application.

Sincerely, AKS ENGINEERING & FORESTRY, LLC

Marie Holladay, Land Use Planner 12965 SW Herman Road, Suite 100 Tualatin, OR 97062 (503) 563-6151 | holladaym@aks-eng.com

Attachments: Case File LU 2023-005 PA / MLP – Completeness Review (letter dated March 14, 2023) Updated Zone Change and Partition Land Use Application (ten copies)

- Updated Written Narrative
- Updated Exhibit A Preliminary Plans
- Updated Exhibit G Economic Need Analysis
- Updated Exhibit K Tualatin Valley Fire & Rescue Service Provider Letter
 - o Dated March 8, 2023 and submitted to the City on March 9, 2023



March 23, 2023 Page 2 of 2

EXHIBIT A, Page 3 of 202



City of Sherwood 22560 SW Pine St. Sherwood, OR 97140 Tel 503-625-5522 Fax 503-625-5524 www.sherwoodoregon.gov

Mayor Tim Rosener

Council President Keith Mays

Councilors

Renee Brouse Taylor Giles Doug Scott Dan Standke Kim Young

City Manager Keith Campbell March 14, 2023

Applicant/Owner Six Corners LLC 121 SW Morrison Road, Suite 600 Portland OR 97204 Applicant's Representative Marie Holladay, AKS Engineering & Forestry LLC 12965 SW Herman Rd, Suite 100 Tualatin, OR 97062

RE: Sherwood Plaza Apartments, Zone Change and Partition Case File LU 2023-005 PA / MLP - Completeness Review

This letter is to confirm that the City received your application for a Plan Amendment (Zone Change) and Partition Reviews on February 20, 2023. A review by staff has determined that your application is **incomplete** at this time. Please provide the following for staff to deem the application complete and schedule this matter for a hearing.

Sherwood Engineering Department reviewed your application and deemed the application incomplete per comments dated March 7, 2023 (attached).

- **Existing Conditions Plan** -The application has included an existing conditions plan. The existing condition plans needs to the public water line and easements. Furthermore, the plans need to show any sanitary sewer easement within the property to the east.
- **Transportation** Of any access easements are necessary through Parcel 1 of the partition, add to preliminary partition plan.
- Water Show the public water line that is located within the property to the east of the subject property.

While not specifically a completeness issue, the following must be addressed to comply with City requirements:

• Economic Needs Analysis (Exhibit G) and the Narrative – Staff has reviewed the applicant's Economic Needs Analysis and compared the data to the Adopted HNA. Some of the data quoted are incorrect. The analysis and narrative needs to be updated with the correct data. See attached Ordinance 2020-010 Adopted HNA pages 41-42.

Once your application is complete, we will schedule this matter for a hearing. Note that once the application is deemed complete, the applicant will need to provide ten (10) folded sets of the application along with one full electronic copy of the application including all associated materials at least 14 days prior to the scheduled hearing date.

If you have any questions, please contact me at 503-625-4214 or changj@sherwoodoregon.gov.

In accordance with ORS 227.178(2) your application will be deemed complete once we have received:

- 1. All of the missing information noted; or
- 2. Some of the missing information and written notice that no additional information will be provided; or
- 3. Written notice that no additional information will be provided.

Please note that you have 180-days from the date of this letter to bring your application into completeness or the application becomes void per ORS 227.178(4).

Sincerely,

Joy L. Chang, Senior Planner

City of Sherwood

Attachments: Engineering Department Completeness Review Comments Ordinance 2020-010 Adopted HNA Pages 41-42

CC: Craig Christensen, Engineering Department Case File

Engineering Department Land Use Application Completeness Review Comments



To:	Joy Chang, Senior Planner
From:	Craig Christensen P.E., Civil Engineer
Project:	Sherwood Plaza Apartments LU 2023-005
Date:	March 7, 2023

Engineering staff has reviewed the information provided for the above referenced private development project for submittal completeness. LU submittals will need to meet the standards established by the City of Sherwood Engineering Department and Public Works Department, Clean Water Services (CWS) and Tualatin Valley Fire & Rescue (TVF&R), in addition to requirements established by other jurisdictional agencies providing land use comments. City of Sherwood Engineering agencies are as follows:

Engineering Department – Overall Completeness Review Decision

Based on the individual public infrastructure reviews listed below, the LU submittal for the Sherwood Plaza Apartments (LU 2023-005) is <u>deemed incomplete</u> at this time.

General Description

The subject site has consists of 1 parcel with an existing retail center on the western portion. The parcel is approximately 13.26 acre in size. The proposed work is to partition the eastern portion of the parcel (approximately 3.37 acres) and rezone for a future apartment complex.

Existing Conditions Plan

The application has included an existing conditions plan. There is an existing public water line within the property to the east of the subject property that has a 2-inch service line extending to the subject property that is not show on the existing conditions plan. Show the public water line and easement. There is a public sanitary sewer within the property east of the subject property. The existing conditions plan does not show a public easement around this manhole that would allow for extension/connection of the sanitary sewer to the subject property. Show any sanitary sewer easement within the property to the east.

Review and Conclusion: For the purposes of the Existing Condition Plan section, the application is <u>deemed incomplete</u> for Engineering LU review.

Grading and Erosion Control

The application has not included a grading plan and erosion control plan, however since site development is not part of this application these plans are not needed.

Review and Conclusion: For the purposes of Grading and Erosion Control, the application is <u>deemed complete</u> for Engineering LU review.

Transportation

Currently the proposed parcel 2 (future apartments) shows having right of access from the driveway within the property to the east via an existing easement. It appears from some of the sheets submitted that the future apartment complex on parcel 2 will obtain access through parcel 1. No easement(s) are shown on the preliminary partition plat to convey this access. A trip analysis has been submitted by the applicant showing that a residential use will produce

less traffic than a retail development. If any access easements are necessary through parcel 1 of the partition, add to preliminary partition plan.

Review and Conclusion: For the purposes of the Transportation section, the application is **<u>deemed incomplete</u>** for Engineering LU review.

Sanitary Sewer

The proposed new parcel has no public sanitary sewer along its frontage, however, there is a nearby sanitary sewer within SW Langer Drive that is approximately 30 feet from the eastern property line of the subject property.

Review and Conclusion: For the purposes of the Sanitary Sewer section, the application is <u>deemed complete</u> for Engineering LU review.

Storm Sewer

The existing conditions plan show that a public storm sewer exists along the subject property frontage of SW Langer Drive.

Review and Conclusion: For the purposes of the Storm Sewer section, the application is <u>deemed complete</u> for Engineering LU review.

Water

The existing conditions plan show that a public water line exists near the northwest corner of the subject property frontage of SW Langer Drive. Show the public water line that is located within the property to the east of the subject property.

Review and Conclusion: For the purposes of the Water section, the application is <u>deemed</u> <u>incomplete</u> for Engineering LU review.

Natural Resources

A Clean Water Services Service Provider Letter has been included in the application.

Review and Conclusion: For the purposes of the Natural Resources section, the application is <u>deemed complete</u> for Engineering LU review.

POTENTIAL GROWTH IN SHERWOOD WEST

Development capacity in Sherwood West will vary from 3,300 to 6,500 dwelling units. The Concept Plan will begin to identify housing types and development scenarios that fit with the community's vision for Sherwood West and that are possible, given likely development and infrastructure costs The Concept Planning work for Sherwood West is ongoing. The results of the Concept Planning work and later concept and master planning phases will determine more precisely the type and amount of housing in Sherwood West. Table 10 presents estimates of capacity in Sherwood West based on a range of density assumptions, from an average of 6.0 to 12.0 dwelling units per acre. The purpose of the information in Table 10 is to provide some idea of potential development capacity in Sherwood West.

The timing of development in Sherwood West is being discussed through the Concept Planning process. A number of factors will affect the timing of development in Sherwood West, such as when the area is brought into the Metro UGB, provisions of services, and future concept planning for the area. Sherwood

West may not be fully built out until 2065. The areas expected to develop first in Sherwood West are Areas A, B, and a portion of C in the Concept Plan, which are located in the southeast part of Sherwood West, adjacent to the Brookman Area. The Sherwood School District has plans to develop a high school in Area A in the next few years.

	Dwelling Units	Notes
Estimate of Buildable Land		
Gross Acres	670	
Net Acres	546	We assumed an average net-to-gross factor of 18.5% for rights-of- way, regardless of parcel size.
Potential Capacity based on Density Assumptions		
Required average from OAR 660-007 - 6 DU/net acre	3,276	Under this assumption, Sherwood West would be primarily built-out with single-family detached housing. Given Sherwood's historical development densities and the City's requirement to provide opportunity that half of new development is single-family attached and multifamily, this density seems too low for Sherwood West. Issues related to costs of services and development density will be discussed in the pre-concept planning process (and again in the concept planning process) may indicate that this density assumption is too low to support development costs for Sherwood West.
Historical Development Density* - 7.8 DU/net acre	4,259	Issues related to costs of services and development density will be discussed in the pre-concept planning process (and again in the concept planning process) may indicate that this density assumption is too low to support development costs for Sherwood West.
10 DU/net acre	5,460	Metro's forecast for capacity in Sherwood West (4.844) would be accommodated at an average of 10 dwelling units per acre, with some additional capacity for other development.
12 DU/net acre	6,552	

Table 10. Potential residential development capacity, Sherwood West

Source: Buildable Lands Estimate from OTAK and analysis by ECONorthwest

*Note: Historical Development Density includes only development in residential zones over the 2000-2014 period.

CONCLUSIONS AND RECOMMENDED OPTIONS

The key findings and recommendations from the housing needs analysis are as follows:

- Sherwood is able to meet state requirements for housing mix and density. The City's primary obligations are to (1) designate land in a way that 50% of new housing could be either multifamily or single-family attached housing (e.g., townhouses) and (2) achieve an average density of six dwelling units per net acre. Put another way, the City is required to plan that 50% of their new housing will have the opportunity to be multifamily or single-family attached housing (e.g., townhouses), with all housing at an average density of 6 dwelling units per net acre. Sherwood is able to meet these requirements.
- Sherwood is meeting its obligation to plan for needed housing types for households at all income levels. Sherwood's residential development policies include those that allow for development of a range of housing types (e.g., duplexes, manufactured housing, and apartments) and that allow government-subsidized housing. This conclusion is supported by the fact that Metro's 2016 *Compliance Report* concluded that Sherwood was in compliance with Metro Functional Plan and Title 7 (Housing Choice). Sherwood will have an ongoing need for providing affordable housing to households with all income levels.
- Sherwood has a deficit of land for housing. Sherwood can accommodate about 65% of the forecast for new housing on areas within the city limits and Brookman Area. However, Sherwood has a deficit of land for 608 dwelling units. The largest deficits are in Medium Density Residential-Low (154 dwelling units), Medium Density Residential-High (252 dwelling units), and High Density Residential (145 dwelling units).
- To provide adequate supply, Sherwood will need to continue to annex the Brookman area. Sherwood will need to continue to annex the Brookman area in order to accommodate the City's forecast of residential growth. The City recently annexed about 98 acres in the Brookman Area. The annexed land is in the center of the Brookman Area and has relatively few owners (about 8 property owners). Annexing and developing other parts of the Brookman area, with a larger number of owners, may be more challenging, to the extent that the property owners have to come to agreement about development.
- Sherwood will need Sherwood West to accommodate future growth beyond the existing city limits and Brookman Area. The growth rate of Metro's forecast for household growth (1.1% average annual growth) is considerably lower than the City's historical population growth rate over the last two decades (8% average annual growth). Metro's forecast only includes growth that can be accommodated with the Sherwood Planning area, which does not include Sherwood West.

Sherwood is able to accommodate 65% of the forecast for growth within the Sherwood Planning Area.

Sherwood Plaza Apartments Partition and Zone Change Application

Date:	Updated March 2023
Submitted to:	City of Sherwood Planning Department 22560 SW Pine Street Sherwood, OR 97140
Applicant:	Six Corners, LLC 121 SW Morrison Street, Suite 600 Portland, OR 97204
AKS Job Number:	9539




Table of Contents

Ι.	Executive Summary2
II.	Site Description/Setting2
III.	Background Information3
IV.	Applicable Review Criteria3
	FINDINGS FOR TRANSPORTATION PLANNING RULE COMPLIANCE
	OAR 660-012-0060
	CITY OF SHERWOOD 2040 COMPREHENSIVE PLAN
	Strategic and Collaborative Governance6
	Attractive and Attainable Housing7
	SHERWOOD ZONING AND COMMUNITY DEVELOPMENT CODE
	Title 16 - Zoning and Community Development Code9
	Division II LAND USE AND DEVELOPMENT9
	Chapter 16.12 - RESIDENTIAL LAND USE DISTRICTS9
	Division III ADMINISTRATIVE PROCEDURES11
	Chapter 16.70 - GENERAL PROVISIONS11
	Chapter 16.72 - PROCEDURES FOR PROCESSING DEVELOPMENT PERMITS12
	Division IV PLANNING PROCEDURES14
	Chapter 16.80 - PLAN AMENDMENTS14
	Division VI PUBLIC INFRASTRUCTURE16
	Chapter 16.106 - TRANSPORTATION FACILITIES16
	Chapter 16.108 - IMPROVEMENT PLAN REVIEW
	Chapter 16.110 - SANITARY SEWERS21
	Chapter 16.112 - WATER SUPPLY*21
	Chapter 16.114 - STORM WATER*22
	Chapter 16.116 - FIRE PROTECTION*22
	Chapter 16.118 - PUBLIC AND PRIVATE UTILITIES23
	Division VII LAND DIVISIONS, SUBDIVISIONS, PARTITIONS, LOT LINE ADJUSTMENTS AND
	MODIFICATIONS24
	Chapter 16.122 - LAND PARTITIONS24
	Chapter 16.128 - LAND DIVISION DESIGN STANDARDS27
۷.	Conclusion

Tables

 Table 1: Description of Surrounding Area
 3

Exhibits

Exhibit A [Updated March 2023]: Preliminary Plans

Exhibit B: City of Sherwood Land Use Application Forms & Checklists

Exhibit C: Washington County Assessor's Map

Exhibit D: Title Insurance Policy

Exhibit E: Transportation Documentation

Exhibit F: Clean Water Services (CWS) Service Provider Letter

Exhibit G [Updated March 2023]: Economic Need Analysis

Exhibit H: Mailing Labels

Exhibit I: Pre-Application Conference Notes

Exhibit J: Neighborhood Meeting Documentation

Exhibit K [Updated March 2023]: Tualatin Valley Fire & Rescue (TVF&R) Service Provider Letter

Sherwood Plaza Apartments Partition and Zone Change Application

Submitted to:	City of Sherwo Planning Depa 22560 SW Pine Sherwood, OR	rtment e Street
Applicant/ Property Owner:	Six Corners, LLC 121 SW Morrison Street, Suite 600 Portland, OR 97204	
Applicant's Consultant:	AKS Engineering & Forestry, LLC 12965 SW Herman Road, Suite 100 Tualatin, OR 97062	
	Contact: Email: Phone:	Marie Holladay holladaym@aks-eng.com (503) 563-6151
Applicant's Transportation Consultant:	Kittelson & Associates, Inc. 851 SW 6 th Avenue, Suite 600 Portland, OR 97204	
	Contact: Email: Phone:	Chris Brehmer cbrehmer@kittelson.com (503) 228-5230
Applicant's Land Use Economics Consultant:	Johnson Economics 621 SW Alder Street Portland, OR 97205	
	Contact: Email: Phone:	Brendan Buckley bwb@johnsoneconomics.com (503) 295-7832
Site Location:	16440 SW Lan	ger Drive
Washington County Assessor's Map:	2S129CB, Tax I	Lot 400
Site Size:	±13.25 total ad	cres
City Zoning:	-	l Commercial (RC) ensity Residential (HDR)

I. Executive Summary

This land use application for Partition and Zone Change is submitted on behalf of Six Corners, LLC (Applicant) to facilitate the development of needed housing. The subject property is within Sherwood and is located south of Oregon Route (OR) 99W and northeast of SW Sherwood Boulevard, more specifically addressed 16440 SW Langer Drive. The site is currently zoned Retail Commercial (RC), totals ±13.25 acres in size, and is improved with the Sherwood Plaza shopping mall and associated commercial entities. The ± 3.37 -acre eastern portion of the site is vacant and envisioned for a Zone Change to High Density Residential (HDR) to provide multi-family homes. As such, this project involves a Partition to divide the vacant site area from the remainder of the improved property and a Type V Plan Map Amendment (from RC to HDR).

This Partition application will divide the property into two parcels, matching the site plan boundary for future needed housing. The Partition is intended to facilitate an ownership transaction to help fund site and infrastructure improvements associated with the residential project. However, this application does not include alterations to the site or the construction of improvements. Therefore, after the Partition is included to illustrate a potential multi-family residential layout and demonstrate the site is planned to serve a diverse housing market. As designed, the community is anticipated to provide a variety of housing types including upper-floor and ground-level one-, two-, and three-bedroom units to accommodate future residents at an array of incomes. The thriving neighborhoods adjacent to the subject site demonstrate this area is a suitable location for homes within proximity to walkable retail amenities and service establishments available to nearby residents. The City of Sherwood (City) will benefit from the addition of needed housing and residential infill this project will ultimately provide.

This application is consistent with the relevant goals and policies within the December 2021 City of Sherwood *Comprehensive Plan* and satisfies the City of Sherwood Zoning and Community Development Code (SZCDC). This application includes the City application forms, written materials, and preliminary plans necessary for City staff to review and determine compliance with the applicable approval criteria. The evidence supports the City's approval of the application.

II. Site Description/Setting

The subject property (Tax Lot 400 of Washington County Assessor's Map 2S129CB) is ±13.25 acres and located along SW Langer Drive south of OR 99W and north of SW Sherwood Boulevard. The property is currently zoned Retail Commercial (RC) district and is improved with the Sherwood Plaza shopping mall and associated commercial entities. The ±3.37-acre east side of the property is vacant, currently a grassy field, and envisioned for a Zone Change to High Density Residential (HDR). The properties surrounding the subject site are characterized in the table below.

Area	Jurisdiction	Zoning	Land Uses
North	City of Sherwood	Retail Commercial (RC)	Retail shops, restaurants, fast-
			food, service stations, etc.
East	City of Sherwood	High Density Residential Planned	Attached townhomes, apartment
		Unit Development (HDR-PUD)	complex, etc.
South	City of Sherwood	High Density Residential Planned	Congregational care facility,
		Unit Development (HDR-PUD)	apartment complex, etc.
		Retail Commercial Planned Unit	
		Development (RC-PUD)	
West	City of Sherwood	Retail Commercial (RC)	Service stations, salon, medical
			facility, etc.

Table 1: Description of Surrounding Area

III. Background Information

This property has been the subject of previous land use permits over the years. Most relevantly, a site plan review (Sherwood Local File No. SP16-04) for the Sherwood Plaza Apartments was approved in July 2016. At that time, the proposal included an ±82-unit apartment complex located behind (east of) the Sherwood Plaza building and commercial entities. Although SP16-04 was approved with conditions, the site plan approval expired in 2018, and the ±3.3-acre property remains vacant. Since that time, transportation improvements along SW Langer Drive and the OR 99W right-in/right-out access road were implemented as part of a City-initiated project, including Americans with Disabilities Act (ADA) improvements and a pedestrian crosswalk.

IV. Applicable Review Criteria

FINDINGS FOR TRANSPORTATION PLANNING RULE COMPLIANCE

Response: Oregon Administrative Rules (OAR) Chapter 660, Division 12, is the Transportation Planning Rule (TPR) adopted by the Land Conservation & Development Commission (LCDC). The TPR implements Goal 12, Transportation, and is an independent approval standard in addition to Goal 12 for map amendments. OAR 660-012-0060(1) and (2) apply to amendments to acknowledged maps, and applies to this application's Plan Map Amendment.

The TPR requires a two-step analysis. First, under OAR 660-012-0060(1), the Applicant must determine if the application has a "significant affect," as that term is defined in OAR 660-012-0060(1). The City may rely on transportation improvements found in transportation system plans (TSPs), as allowed by OAR 660-012-0060(3)(a), (b), and (c), to show that failing intersections are not made worse or intersections not now failing will not fail. If there is a "significant affect," then the Applicant must demonstrate appropriate mitigation under OAR 660-012-0060(2), et seq.

OAR 660-012-0060

(1) If an amendment to a functional plan, an acknowledged comprehensive plan, or a land use regulation (including a zoning map) would significantly affect an existing or planned transportation facility, then the local government must put in place measures as provided in section (2) of this rule, unless the amendment is allowed under section (3), (9) or (10) of this rule. A plan or land use regulation amendment significantly affects a transportation facility if it would:

- (a) Change the functional classification of an existing or planned transportation facility (exclusive of correction of map errors in an adopted plan);
- (b) Change standards implementing a functional classification system; or
- (c) Result in any of the effects listed in paragraphs (A) through (C) of this subsection based on projected conditions measured at the end of the planning period identified in the adopted TSP. As part of evaluating projected conditions, the amount of traffic projected to be generated within the area of the amendment may be reduced if the amendment includes an enforceable, ongoing requirement that would demonstrably limit traffic generation, including, but not limited to, transportation demand management. This reduction may diminish or completely eliminate the significant effect of the amendment.
 - (A) Types or levels of travel or access that are inconsistent with the functional classification of an existing or planned transportation facility;
 - (B) Degrade the performance of an existing or planned transportation facility such that it would not meet the performance standards identified in the TSP or comprehensive plan; or
 - (C) Degrade the performance of an existing or planned transportation facility that is otherwise projected to not meet the performance standards identified in the TSP or comprehensive plan.
- (2) If a local government determines that there would be a significant effect, then the local government must ensure that allowed land uses are consistent with the identified function, capacity, and performance standards of the facility measured at the end of the planning period identified in the adopted TSP through one or a combination of the remedies listed in (a) through (e) below, unless the amendment meets the balancing test in subsection (2)(e) of this section or qualifies for partial mitigation in section (11) of this rule. A local government using subsection (2)(e), section (3), section (10) or section (11) to approve an amendment recognizes that additional motor vehicle traffic congestion may result and that other facility providers would not be expected to provide additional capacity for motor vehicles in response to this congestion.
 - (a) Adopting measures that demonstrate allowed land uses are consistent with the planned function, capacity, and performance standards of the transportation facility.
 - (b) Amending the TSP or comprehensive plan to provide transportation facilities, improvements or services adequate to support the proposed land uses consistent with the requirements of this division; such amendments shall include a funding plan or mechanism consistent with section (4) or include an amendment to the transportation finance plan so that the facility, improvement, or service will be provided by the end of the planning period.
 - (c) Amending the TSP to modify the planned function, capacity or performance standards of the transportation facility.
 - (d) Providing other measures as a condition of development or through a development agreement or similar funding method, including, but not limited to, transportation system management measures or minor transportation improvements. Local governments shall, as part of the amendment, specify when measures or improvements provided pursuant to this subsection will be provided.
 - (e) Providing improvements that would benefit modes other than the significantly affected mode, improvements to facilities other than the significantly affected facility, or improvements at other locations, if:
 - (A) The provider of the significantly affected facility provides a written statement that the system-wide benefits are sufficient to balance the significant effect, even though the improvements would not result in consistency for all performance standards;

- (B) The providers of facilities being improved at other locations provide written statements of approval; and
- (C) The local jurisdictions where facilities are being improved provide written statements of approval.
- **<u>Response:</u>** As described in the Transportation Documentation prepared by Kittelson & Associates, Inc. (Exhibit E), this application will comply with OAR 660-012-0060 (1) and (2) because the change in zoning will result in a decrease in potential trip generation. Please refer to Exhibit E for further information. Therefore, the criteria are met.
 - (4) Determinations under sections (1)–(3) of this rule shall be coordinated with affected transportation facility and service providers and other affected local governments.
 - (a) In determining whether an amendment has a significant effect on an existing or planned transportation facility under subsection (1)(c) of this rule, local governments shall rely on existing transportation facilities and services and on the planned transportation facilities, improvements and services set forth in subsections (b) and (c) below.
 - (b) Outside of interstate interchange areas, the following are considered planned facilities, improvements and services:
 - (A) Transportation facilities, improvements or services that are funded for construction or implementation in the Statewide Transportation Improvement Program or a locally or regionally adopted transportation improvement program or capital improvement plan or program of a transportation service provider.
 - (B) Transportation facilities, improvements or services that are authorized in a local transportation system plan and for which a funding plan or mechanism is in place or approved. These include, but are not limited to, transportation facilities, improvements or services for which: transportation systems development charge revenues are being collected; a local improvement district or reimbursement district has been established or will be established prior to development; a development agreement has been adopted; or conditions of approval to fund the improvement have been adopted.
 - (C) Transportation facilities, improvements or services in a metropolitan planning organization (MPO) area that are part of the area's federally-approved, financially constrained regional transportation system plan.
 - (D) Improvements to state highways that are included as planned improvements in a regional or local transportation system plan or comprehensive plan when ODOT provides a written statement that the improvements are reasonably likely to be provided by the end of the planning period.
 - (E) Improvements to regional and local roads, streets or other transportation facilities or services that are included as planned improvements in a regional or local transportation system plan or comprehensive plan when the local government(s) or transportation service provider(s) responsible for the facility, improvement or service provides a written statement that the facility, improvement or service is reasonably likely to be provided by the end of the planning period.
 - (c) Within interstate interchange areas, the improvements included in (b)(A)–(C) are considered planned facilities, improvements and services, except where:
 - (A) ODOT provides a written statement that the proposed funding and timing of mitigation measures are sufficient to avoid a significant adverse impact on

the Interstate Highway system, then local governments may also rely on the improvements identified in paragraphs (b)(D) and (E) of this section; or

- (B) There is an adopted interchange area management plan, then local governments may also rely on the improvements identified in that plan and which are also identified in paragraphs (b)(D) and (E) of this section.
- (d) As used in this section and section (3):
 - (A) Planned interchange means new interchanges and relocation of existing interchanges that are authorized in an adopted transportation system plan or comprehensive plan;
 - (B) Interstate highway means Interstates 5, 82, 84, 105, 205 and 405; and
 - (C) Interstate interchange area means:
 - (i) Property within one-quarter mile of the ramp terminal intersection of an existing or planned interchange on an Interstate Highway; or
 - (ii) The interchange area as defined in the Interchange Area Management Plan adopted as an amendment to the Oregon Highway Plan.
- (c) For purposes of this section, a written statement provided pursuant to paragraphs (b)(D), (b)(E) or (c)(A) provided by ODOT, a local government or transportation facility provider, as appropriate, shall be conclusive in determining whether a transportation facility, improvement or service is a planned transportation facility, improvement or service. In the absence of a written statement, a local government can only rely upon planned transportation facilities, improvements and services identified in paragraphs (b)(A)-(C) to determine whether there is a significant effect that requires application of the remedies in section (2).
- **Response:** This section of the TPR requires coordination with affected transportation service providers. The City provides the roads that directly serve the subject property. The City TSP designates SW Langer Drive as a Collector facility. The roadway is under the jurisdiction of the City of Sherwood. The Applicant met with City staff prior to submitting this application to discuss the effect of the application on City roads. The City will ensure coordination of the application with the applicable transportation providers (e.g. Washington County, TriMet, Oregon Department of Transportation [ODOT], etc.) as required by ORS 197.015 by providing timely notice of this application, allowing comment on the application, and including the comments as is reasonable in the decision. Therefore, the criteria of OAR 660-012-0060 (4) are met. For additional information, please refer to the Transportation Documentation (Exhibit E).

CITY OF SHERWOOD 2040 COMPREHENSIVE PLAN

Response:The eastern portion of the site is currently designated Retail Commercial (RC) district.
Pursuant to SZCDC Section 16.80.030(B)(1), the following responses and findings address
the City of Sherwood Comprehensive Plan Policies and are intended for consideration in
the Type V Plan Map Amendment to replace the RC zoning designation with HDR on the
eastern ±3.37-acre portion of the property.

Strategic and Collaborative Governance

Goal 1 Coordinate with adjacent jurisdictions, local service provides and regional and state governmental agencies to manage growth and development in Sherwood.

POLICY 1.3 Routinely verify whether the City's supply of developable land is sufficient to meet short- and long-term employment and housing needs and coordinate with Metro and Washington County to request additional lands for urbanization when Sherwood's growth areas will not accommodate the 20-year projected demand for employment and/or housing.

- **Response:** This project involves a Type V Plan Map Amendment from RC to HDR. As demonstrated in the Economic Need Analysis prepared by Johnson Economics, Inc. (Exhibit G), the City's supply of HDR land is insufficient to meet housing needs. This application will rezone ±3.37 acres of commercial land to provide additional residential land for multi-family residential homes. Therefore, the application is consistent with Goal 1 and Policy 1.3 above.
 - Goal 3 Ensure that the rate, amount, type, location and cost of new development will preserve and enhance Sherwood's quality of life so that it is accessible to all community members.

POLICY 3.2 Designate land uses in a manner that accommodates projected population and employment growth and ensure development is consistent and compatible with the community's needs and resources.

Response: The subject site's location and geometry/configuration present challenges to retail use in terms of visibility, access, and effective site planning. As such, this application plans to redesignate ±3.37 acres of commercial land for residential use to accommodate new housing. This project will ensure that the cost of new development at this location is consistent with the surrounding area and compatible with the community's needs for additional housing, as discussed in Economic Need Analysis (Exhibit G). Therefore, this application supports Goal 3 and Policy 3.2, above.

Attractive and Attainable Housing

Goal 1 Preserve and enhance the character of existing neighborhoods.

POLICY 1.1 Plan for a 20-year supply of suitable land for Sherwood to meet housing needs.

Response: The Sherwood 2018 *Housing Needs Analysis* (HNA) identified a significant shortage of residential land capacity across all zoning categories. According to the Economic Need Analysis (Exhibit G), "the HDR zone was found to have land capacity for 253 housing units, vs. a 20-year demand for 398 units." Upon approval, this application will add ±3.37 acres of land to the HDR zoning district, accommodating a range of approximately 56 to 80 units at a density of 16 to 24 units per acre. Therefore, this application will aid Sherwood's 20-year supply of land needed for housing. Goal 1 and Policy 1.1 are satisfied.

POLICY 1.2 Identify opportunities to address land deficits shown in the Housing Needs Analysis within the existing city limits.

Response: The HNA asserts "Sherwood can accommodate about 65 percent of the forecast for new housing on areas within the City limits and Brookman Planning Area." The subject site is within Sherwood's existing city limits and the eastern ±3.37-acre portion of the site is starkly vacant in contrast to the surrounding area, as illustrated on the Preliminary Plans (Exhibit A). The HNA also acknowledges "if the City wants more multifamily housing growth in core areas of Sherwood, the City should evaluate whether to make policy changes that either increase the capacity of MDRH/HDR land or designate more land for these uses." Further, the Economic Need Analysis (Exhibit G) validates many factors that

likely contribute to the site's vacant nature today, including poor business visibility, restricted access, irregular lot configuration, and retail market conditions. As discussed, an efficient site plan and updated zoning could bring life to this uniquely vacant property.

- POLICY 1.10 Maintain the quality of existing neighborhoods and ensure that new neighborhoods fit with Sherwood's character, landform, and urban framework.
- **Response:** The property is located along a bustling mixed-use corridor, south of OR 99W and north of SW Century Drive. North of the site, properties are generally zoned with commercial districts, and south of the site, residential. The surrounding area is characterized by established, high-density residential developments including Sunfield Lakes Apartments, Avamere at Sherwood, Arbor Terrace, and Sherwood Village. This application will provide needed housing that fits with Sherwood's character and urban framework. Further, this area provides many walkable amenities for residents, including restaurants, commercial services, schools, and parks. Therefore, this application supports Policy 1.10.
 - POLICY 1.12 Encourage infill residential development in areas near shopping, parks, transit and other major public facilities and services, with a focus on opportunities in the Old Town.
- Response:This property is located north of the Old Town overlay boundary, but nonetheless
encourages infill residential development in line with Policy 1.12, above. As shown on the
Preliminary Plans (Exhibit A), the western portion of the site is improved with the existing
Sherwood Plaza strip mall and associated commercial entities. The eastern ±3.37-acre
portion of the site is vacant, wedged between the backside of the shopping mall (to the
west) and the carports associated with Sunfield Lakes Apartments (to the south and east).
Although the vacant area of the property does not have ideal visibility or lot configuration
for commercial business, it could provide an optimal residential community. Further,
TriMet's Bus Line 97 route runs along the site's frontage. An eastbound transit stop is
present to the west of the site's driveway approach and a westbound transit stop is
available across SW Langer Drive. The surrounding area is improved with major roadways
(i.e. SW Langer Drive and SW Tualatin-Sherwood Road) and pedestrian facilities,
sidewalks, benches, bus stops, etc. to accommodate Sherwood residents.

POLICY 1.13 Encourage housing that is of a design and quality compatible with the neighborhood in which it is located.

Response: This project involves a Plan Map Amendment from RC to HDR. A future site plan review application will be submitted to determine compliance with specific design standards. The Conceptual Site Plan (Exhibit A) is included to illustrate a potential multi-family residential layout and demonstrate the site is planned to serve a diverse housing market. As designed, the community is anticipated to provide a variety of housing types including upper-floor and ground-level one-, two-, and three-bedroom units to accommodate a diverse range of future residents. The lot dimensional, building height, and design standards for multi-family developments are equivalent across the RC and HDR zoning districts. As such, multi-family housing will be compatible with existing high-density neighborhoods surrounding the site, including two-story townhomes and apartments.

- Goal 2 Plan new residential developments to integrate with existing Sherwood as complete neighborhoods where community members can live, learn, shop and recreate.
 - POLICY 2.1 Foster complete neighborhoods that provide housing choice, serve daily needs, and are walkable, connected, safe and integrated with the natural landscape.
- **Response:** The subject site is ideal for the envisioned multi-family use and is anticipated to be compatible with the surrounding pattern of development in the area. The ±3.37-acre vacant property is nearby walkable commercial amenities and adjacent to existing residential neighborhoods, including attached townhomes and apartments. Nearby restaurants, shopping opportunities, service establishments, and other activities will serve daily needs of residents and foster a complete neighborhood. As shown on the Preliminary Existing Conditions Plan (Exhibit A), a tree grove exists along the rear of the shopping center. Existing trees and vegetation are planned to be preserved to the greatest extent possible to shield the site from neighboring commercial activity and integrate the natural landscape into the future site plan. Therefore, the Plan Map Amendment is consistent with Goal 2 and Policy 2.1.
 - Goal 3 Provide the opportunity for a variety of housing types in locations and at price points that meet the needs of current and future residents.
 - POLICY 3.1 Provide opportunities for the development of a range of housing types that are attainable to current and future households at all income levels, as described in the Sherwood Housing Needs Analysis, to maintain Sherwood's high quality of life.
 - POLICY 3.2 Identify opportunities to support the city's housing mix, to ensure the housing supply includes a variety of housing types and unit sizes that support a range of housing prices.
- **Response:** Upon approval of this Zone Change application, the applicant plans to submit a site plan review application to accommodate multi-family housing. As shown on the Conceptual Site Plan (Exhibit A), the campus is envisioned to include a variety of housing options including upper-floor and ground-level studio, one-, two-, and three-bedroom units that will provide an array of price points for future residents. The subject site is surrounded by walkable amenities, parks, and services that will attract young couples, families, and seniors at a range of incomes. As discussed in greater detail in the Economic Need Analysis (Exhibit G), the City has a deficit of residential housing supply in every category, including HDR. An efficient site plan (subsequent to this application) will bring life to this vacant property and contribute needed housing to the City's inventory. Therefore, this application is consistent with the goals and policies above.

SHERWOOD ZONING AND COMMUNITY DEVELOPMENT CODE

Title 16 - Zoning and Community Development Code

Division II. - LAND USE AND DEVELOPMENT

Chapter 16.12 - RESIDENTIAL LAND USE DISTRICTS

16.12.010 - Purpose and Density Requirements

E. High Density Residential (HDR)

The HDR zoning district provides for higher density multi-family housing and other related uses with density of 16.8 to 24 dwelling units per acre. Minor land partitions shall be exempt from the minimum density requirement.

- 16.12.020 Allowed Residential Land Uses
 - A. Residential Land Uses

The table below identifies the land uses that are allowed in the Residential Districts. The specific land use categories are described and defined in Chapter 16.10.

Uses	HDR
Multi-Family Dwellings	Р

<u>Response:</u> This project involves a Partition and Zone Change (from RC to HDR) that does not require/involve physical improvements to the property. As shown on the Conceptual Site Plan (Exhibit A), the site is planned to accommodate multi-family housing, a permitted use in the HDR district. A future site plan review application will be submitted to determine compliance with specific density standards.

16.12.030 - Residential Land Use Development Standards

A. Generally

. . .

No lot area, setback, yard, landscaped area, open space, off-street parking or loading area, or other site dimension or requirement, existing on, or after, the effective date of this Code shall be reduced below the minimum required by this Code. Nor shall the conveyance of any portion of a lot, for other than a public use or right-of-way, leave a lot or structure on the remainder of said lot with less than minimum Code dimensions, area, setbacks or other requirements, except as permitted by Chapter 16.84. (Variance and Adjustments)

- B. Development Standards
 - 1. Except as modified under Chapter 16.68 (Infill Development), Section 16.144.030 (Wetland, Habitat and Natural Areas), or as otherwise provided, required minimum lot areas, dimensions and setbacks shall be provided in the following table.
- C. Development Standards per Residential Zone

Development Standards by Residential Zone	HDR
Minimum Lot Areas:	
 Multi-family dwelling: for the first 2 units 	8,000 SF
• Multi-family dwelling: each additional unit after first 2	1,500 SF
Minimum lot width at front property line:	25 feet
Minimum lot width at building line:	·
Multi-family dwelling	60 feet
Lot depth	80 feet
Maximum height ³	40 feet or 3 stories
Setbacks:	
Front yard setback ⁵	14 feet
Face of garage	20 feet
Interior side yard setback ⁶	
Multi-family dwelling	
• 18 feet or less in height	5
• Between 18-24 feet in height	7
• If over 24 feet in height	See 16.68 Infill
Rear yard	20 feet
Corner lot street side	
Multi-family dwelling	30 feet
Notes: 1. For townhomes, interior units may have different lot sizes units, as long as the average of all lots is not greater than 1,5 2. Minimum lot width at the building line on cul-de-sac lots required in this Code if a lesser width is necessary to provid 3. Maximum height is the lesser of feet or stories. 4. Some accessory structures, such as chimneys, stacks, wat television antennas, etc. may exceed these height limits with per Chapter 16.62 (Chimneys, Spires, Antennas and Similar 5. Reductions in front yard setbacks for architectural feature are not permitted in the MDRL, MDRH, or HDR zoning di 6. Adjustments and Variances to interior side yard setbacks not allowed.	500 square feet. 6 may be less than that e for a minimum rear yard fer towers, radio or h a conditional use permit, Structures). es as described in 16.50.050 istricts.

Response:This application involves a Partition and Zone Change (from RC to HDR). The minimum lot
area in the HDR district varies with the specific number of dwelling units provided. As
shown on the Conceptual Site Plan (Exhibit A), the site is envisioned to include ±80 multi-
family units. Therefore, the minimum lot area required is ±125,000 square feet (8,000
square feet for the first two units plus an additional 117,000 square feet for the remaining
78 units). As shown on the Preliminary Partition Plan (Exhibit A), the planned area for the
new parcel totals ±3.37 acres or ±143,000 square feet and includes a lot width of at least
25 feet and a lot depth of at least 80 feet. Therefore, the Partition will result in a new
parcel that meets the minimum lot dimensions required, above. A future site plan review
application will be submitted in the future to review specific development standards
related to building siting within the multi-family complex.

Division III. - ADMINISTRATIVE PROCEDURES

Chapter 16.70 - GENERAL PROVISIONS

16.70.010 - Pre-Application Conference

Pre-application conferences are encouraged and shall be scheduled to provide applicants with the informational and procedural requirements of this Code;

to exchange information regarding applicable policies, goals and standards of the Comprehensive Plan; to provide technical and design assistance; and to identify opportunities and constraints for a proposed land use action. An applicant may apply at one time for all permits or zone changes needed for a development project as determined in the pre-application conference.
A pre-application conference (PAC 2022-007) was held on September 29, 2022. The
requirement above is satisfied.

16.70.020 - Neighborhood Meeting

Response:

- A. The purpose of the neighborhood meeting is to solicit input and exchange information about the proposed development.
- B. Applicants of Type III, IV and V applications are required to hold a meeting, at a public location for adjacent property owners and recognized neighborhood organizations that are within 1,000 feet of the subject application, prior to submitting their application to the City. Affidavits of mailing, sign-in sheets and a summary of the meeting notes must be included with the application when submitted. Applicants for Type II land use action are encouraged, but not required to hold a neighborhood meeting.
- **Response:** This application involves a Plan Map Amendment from RC to HDR, to be reviewed through a Type V procedure. A such, a neighborhood meeting was held on January 26, 2023, and the applicable Neighborhood Meeting Documentation is included as Exhibit J in accordance with the standards above. The requirement is met.
 - 1. Projects requiring a neighborhood meeting in which the City or Urban Renewal District is the property owner or applicant shall also provide published and posted notice of the neighborhood meeting consistent with the notice requirements in 16.72.020.
- **<u>Response:</u>** The property is not owned by the City or Urban Renewal District. The requirement above is not applicable.

Chapter 16.72 - PROCEDURES FOR PROCESSING DEVELOPMENT PERMITS

16.72.010 - Generally

A. Classifications

Except for Final Development Plans for Planned Unit Developments, which are reviewed per Section 16.40.030, all ministerial, administrative, and quasi-judicial development permit applications and legislative land use actions shall be classified as one of the following:

1. Residential Design Checklist Review

The Community Development Director, or designee, without public notice and without a public hearing, makes ministerial decisions through the Residential Design Checklist Review procedure. Ministerial decisions are those where City standards and criteria do not require the exercise of discretion (i.e., they are clear and objective standards).

The Community Development Director, or designee, reviews proposals for all residential housing types, except for multi-dwelling development that are subject to Section 16.90, requiring a clear and objective review using the Residential Design Checklist. The Residential Design Checklist is a preliminary review that is intended to ensure a project proposal meets the basic requirements of Chapter 16.14 before more detailed plans are prepared and before the City authorizes the Building Official to issue a building permit.

- •••
- 3. Type II

The following administrative actions shall be subject to a Type II review process:

- a. Land Partitions (creation of 3 or fewer lots within 1 calendar year)
- •••
- 6. Type V

The following legislative actions shall be subject to a Type V review process:

- a. Plan Map Amendments.
- B. Hearing and Appeal Authority
 - 1. The Hearing and Appeal Authorities shall be as follows:
 - •••
 - f. The Type V Hearing Authority is the City Council, upon recommendation from the Planning Commission and the Appeal Authority is the Land Use Board of Appeals (LUBA).
 - 2. Each quasi-judicial development permit application shall potentially be subject to two (2) levels of review, with the first review by a Hearing Authority and the second review, if an appeal is filed, by an Appeal Authority. The decision of the Hearing Authority shall be the City's final decision, unless an appeal is properly filed within fourteen (14) days after the date on which the Hearing Authority took final action. In the event of an appeal, the decision of the Appeal Authority shall be the City's final decision,
 - 3. Each Type V legislative land use action shall be reviewed at a public hearing by the Planning Commission with a recommendation made to the City Council. The City Council shall conduct a public hearing and make the City's final decision.
- **<u>Response:</u>** This application includes a Partition and Zone Change, to be reviewed concurrently through a Type V procedure in accordance with the standards above. The process described above is understood.
 - C. Approval Criteria
 - 1. The approval criteria for each development permit application shall be the approval standards and requirements for such applications as contained in this Code. Each decision made by a Hearing Authority or Appeal

Authority shall list the approval criteria and indicate whether the criteria are met. It is the applicant's burden to demonstrate to the Hearing Authority and Appeal Authority how each of the approval criteria are met. An application may be approved with conditions of approval imposed by the Hearing Authority or Appeal Authority. On appeal, the Appeal Authority may affirm, reverse, amend, refer, or remand the decision of the Hearing Authority.

- 2. In addition to Section 1 above, all Type IV quasi-judicial applications except Residential Design Review shall also demonstrate compliance with the Conditional use criteria of Section 16.82.020.
- **Response:** The criteria above are understood. This application includes a Partition and Zone Change, to be reviewed concurrently through a Type V procedure. The applicable approval criteria are found in Sections 16.80.030 and 16.122.020 and are addressed specifically in this written narrative.

Division IV. - PLANNING PROCEDURES

Chapter 16.80 - PLAN AMENDMENTS

16.80.020 - Amendment Procedures

Zoning Map or Text Amendment

- A. Application An application for a Zoning Map or text amendment shall be on forms provided by the City and shall be accompanied by a fee pursuant to Section 16.74.010.
- B. Public Notice Public notice shall be given pursuant to Chapter 16.72.
- C. Commission Review The Commission shall conduct a public hearing on the proposed amendment and provide a report and recommendation to the Council. The decision of the Commission shall include findings as required in Section 16.80.030.
- D. Council Review Upon receipt of a report and recommendation from the Commission, the Council shall conduct a public hearing. The Council's decision shall include findings as required in Section 16.80.030. Approval of the request shall be in the form of an ordinance.
- **Response:** This application involves a Zoning Map Amendment. The City's Land Use Application Form and Checklist are included within Exhibit B. Public noticing will be performed by the City of Sherwood, and the procedural review process described above is understood. The procedural requirements will be met.

16.80.030 - Review Criteria

- •••
- B. Map Amendment

An amendment to the City Zoning Map may be granted, provided that the proposal satisfies all applicable requirements of the adopted Sherwood Comprehensive Plan, the Transportation System Plan and this Code, and that:

- 1. The proposed amendment is consistent with the goals and policies of the Comprehensive Plan and the Transportation System Plan.
- **Response:** As demonstrated by the responses above, this Zoning Map Amendment is consistent with the applicable goals and policies of the Sherwood *Comprehensive Plan*. Further, the Transportation Documentation (Exhibit E) prepared by Kittelson & Associates, Inc. provides a detailed discussion of the project in relation to the TSP and the Oregon TPR found in OAR 660-012-0060. Therefore, this Zoning Map Amendment is consistent with the criterion above.
 - 2. There is an existing and demonstrable need for the particular uses and zoning proposed, taking into account the importance of such uses to the economy of the City, the existing market demand for any goods or services which such uses will provide, the presence or absence and location of other such uses or similar uses in the area, and the general public good.
- **Response:** As discussed in this written document, the property is currently zoned RC, which permits multi-family housing at an equivalent density to the HDR district if all buildings' ground floors are put to commercial uses. However, as discussed in the Economic Need Analysis (Exhibit G), the site's location and configuration present challenges to retail use in terms of access, visibility, and cost of development. Further, according to the Sherwood's HNA, the City has a deficit of HDR designated land necessary for multifamily units. As such, although the site is unsuitable for commercial development, the Conceptual Site Plan (Exhibit A), illustrates a residential multi-family campus that has potential to thrive at this location. Therefore, this application will benefit the City by providing needed housing for current and future residents. The criterion is met.
 - 3. The proposed amendment is timely, considering the pattern of development in the area, surrounding land uses, any changes which may have occurred in the neighborhood or community to warrant the proposed amendment, and the availability of utilities and services to serve all potential uses in the proposed zoning district.
- **Response:** As discussed in this written document, this application involves a Zone Change from RC to HDR. This project will provide land for needed housing to the City of Sherwood where there is currently a demonstrable deficit of housing units. The Economic Need Analysis (Exhibit G) further details the City's housing and economic need in relation to the planned multi-family project. Additionally, the ±3.37-acre vacant property is near walkable commercial amenities and adjacent to existing residential neighborhoods, including attached townhomes and apartments. As such, this location is ideal for the envisioned use and is anticipated to be compatible with the surrounding pattern of development in the area. As discussed at the pre-application conference, public utilities and infrastructure are currently, or will be, made available to serve the use. The criterion is satisfied.
 - 4. Other lands in the City already zoned for the proposed uses are either unavailable or unsuitable for immediate development due to location, size or other factors.

2023-005, Exhibit ay 16, 2023 Partition and Zone Change Application Page 55 of 239

Response: According to the Sherwood HNA (2018) a significant shortage of residential land across all zoning categories was identified. More specifically, the city has 17 acres of HDR land and the HNA supports the on-going need for residential land at all densities, including HDR zoning. As such, alternative sites are limited due to availability. This project will provide needed housing to Sherwood where there is currently a demonstrable deficit of housing units. For further information, the Economic Need Analysis (Exhibit G) details the City's housing and economic need in relation to the planned Zone Change and subsequent multi-family project.

Although not relevant to the approval criteria, the property is currently zoned RC, which permits multi-family housing only if the ground floors of all buildings are restricted to commercial use only. However, as discussed in the Economic Need Analysis (Exhibit G), the site's location and configuration present challenges to retail use in terms of access, visibility, and cost of development. Further, according to the Sherwood's HNA, the city has a deficit of 145 HDR units. Therefore, although the site is unsuitable for immediate commercial development, the Conceptual Site Plan (Exhibit A) illustrates a residential multi-family campus has potential to thrive at this location.

C. Transportation Planning Rule Consistency

- 1. The applicant shall demonstrate consistency with the Transportation Planning Rule, specifically by addressing whether the proposed amendment creates a significant effect on the transportation system pursuant to OAR 660-012-0060. If required, a Traffic Impact Analysis (TIA) shall be prepared pursuant to Section 16.106.080.
- **Response:** As described in the Transportation Documentation, this Comprehensive Plan Map/Zoning Map Amendment complies with OAR 660-012-0060 (1) and (2) because it will not result in a significant effect on the transportation system because the change in zoning will result in a decrease in potential trip generation. Please refer to Exhibit E for further information. Therefore, the criteria are met.

Division VI. - PUBLIC INFRASTRUCTURE

Chapter 16.106 - TRANSPORTATION FACILITIES

16.106.080 - Traffic Impact Analysis (TIA)

A. Purpose

The purpose of this section is to implement Sections 660-012-0045(2)(b) and -0045(2)(e) of the State Transportation Planning Rule (TPR), which require the City to adopt performance standards and a process to apply conditions to land use proposals in order to minimize impacts on and protect transportation facilities. This section establishes requirements for when a traffic impact analysis (TIA) must be prepared and submitted; the analysis methods and content involved in a TIA; criteria used to review the TIA; and authority to attach conditions of approval to minimize the impacts of the proposal on transportation facilities.

This section refers to the TSP for performance standards for transportation facilities as well as for projects that may need to be constructed as mitigation measures for a proposal's projected impacts. This section also relies on the City's Engineering Design Manual to provide street design standards and construction specifications for improvements and projects that may be constructed as part of the proposal and mitigation measures approved for the proposal.

B. Applicability

A traffic impact analysis (TIA) shall be required to be submitted to the City with a land use application at the request of the City Engineer or if the proposal is expected to involve one (1) or more of the following:

- 1. An amendment to the Sherwood Comprehensive Plan or zoning map.
- 2. A new direct property approach road to Highway 99W is proposed.
- 3. The proposed development generates fifty (50) or more PM peak-hour trips on Highway 99W, or one hundred (100) PM peak-hour trips on the local transportation system.
- 4. An increase in use of any adjacent street or direct property approach road to Highway 99W by ten (10) vehicles or more per day that exceed the twenty thousand-pound gross vehicle weight.
- 5. The location of an existing or proposed access driveway does not meet minimum spacing or sight distance requirements, or is located where vehicles entering or leaving the property are restricted, or such vehicles are likely to queue or hesitate at an approach or access connection, thereby creating a safety hazard.
- 6. A change in internal traffic patterns that may cause safety problems, such as back up onto the highway or traffic crashes in the approach area.
- C. Requirements

The following are typical requirements that may be modified in coordination with Engineering Staff based on the specific application.

- 1. Pre-application Conference. The applicant shall meet with the City Engineer prior to submitting an application that requires a TIA. This meeting will be coordinated with Washington County and ODOT when an approach road to a County road or Highway 99W serves the property, so that the TIA will meet the requirements of all relevant agencies.
- 2. Preparation. The TIA shall be prepared by an Oregon Registered Professional Engineer qualified to perform traffic Engineering analysis and will be paid for by the applicant.
- 3. Typical Average Daily Trips and Peak Hour Trips. The latest edition of the Trip Generation Manual, published by the Institute of Transportation Engineers (ITE), shall be used to gauge PM peak hour vehicle trips, unless a specific trip generation study that is approved by the City Engineer indicates an alternative trip generation rate is appropriate.
- 4. Intersection-level Analysis. Intersection-level analysis shall occur at every intersection where the analysis shows that fifty

(50) or more peak hour vehicle trips can be expected to result from the development.

- 5. Transportation Planning Rule Compliance. The requirements of OAR 660-012-0060 shall apply to those land use actions that significantly affect the transportation system, as defined by the Transportation Planning Rule.
- D. Study Area

The following facilities shall be included in the study area for all TIAs:

- 1. All site-access points and intersections (signalized and unsignalized) adjacent to the proposed development site. If the site fronts an arterial or collector street, the analysis shall address all intersections and driveways along the site frontage and within the access spacing distances extending out from the boundary of the site frontage.
- 2. Roads and streets through and adjacent to the site.
- 3. All intersections needed for signal progression analysis.
- 4. In addition to these requirements, the City Engineer may require analysis of any additional intersections or roadway links that may be adversely affected as a result of the proposed development.
- E. Analysis Periods

To adequately assess the impacts of a proposed land use action, the following study periods, or horizon years, should be addressed in the transportation impact analysis where applicable:

- 1. Existing Year.
- 2. Background Conditions in Project Completion Year. The conditions in the year in which the proposed land use action will be completed and occupied, but without the expected traffic from the proposed land use action. This analysis should account for all City-approved developments that are expected to be fully built out in the proposed land use action horizon year, as well as all planned transportation system improvements.
- 3. Full Buildout Conditions in Project Completion Year. The background condition plus traffic from the proposed land use action assuming full build-out and occupancy.
- 4. Phased Years of Completion. If the project involves construction or occupancy in phases, the applicant shall assess the expected roadway and intersection conditions resulting from major development phases. Phased years of analysis will be determined in coordination with City staff.
- 5. Twenty-Year or TSP Horizon Year. For planned unit developments, comprehensive plan amendments or zoning map amendments, the applicant shall assess the expected future roadway, intersection, and land use conditions as compared to approved comprehensive planning documents.
- F. Approval Criteria

When a TIA is required, a proposal is subject to the following criteria, in addition to all criteria otherwise applicable to the underlying land use proposal:

- 1. The analysis complies with the requirements of 16.106.080.C;
- 2. The analysis demonstrates that adequate transportation facilities exist to serve the proposed development or identifies mitigation measures that resolve identified traffic safety problems in a manner that is satisfactory to the City Engineer and, when County or State highway facilities are affected, to Washington County and ODOT;
- 3. For affected non-highway facilities, the TIA demonstrates that mobility and other applicable performance standards established in the adopted City TSP have been met; and
- 4. Proposed public improvements are designed and will be constructed to the street standards specified in Section 16.106.010 and the Engineering Design Manual, and to the access standards in Section 16.106.040.
- 5. Proposed public improvements and mitigation measures will provide safe connections across adjacent right-of-way (e.g., protected crossings) when pedestrian or bicycle facilities are present or planned on the far side of the rightof-way.
- G. Conditions of Approval

The City may deny, approve, or approve a development proposal with conditions needed to meet operations and safety standards and provide the necessary right-of-way and improvements to ensure consistency with the future planned transportation system. Improvements required as a condition of development approval, when not voluntarily provided by the applicant, shall be roughly proportional to the impact of the development on transportation facilities, pursuant to Section 16.106.090. Findings in the development approval shall indicate how the required improvements are directly related to and are roughly proportional to the impact of development.

- 16.106.090 Rough Proportionality
 - A. Purpose

The purpose of this section is to ensure that required transportation facility improvements are roughly proportional to the potential impacts of the proposed development. The rough proportionality requirements of this section apply to both frontage and non-frontage improvements. A proportionality analysis will be conducted by the City Engineer for any proposed development that triggers transportation facility improvements pursuant to this chapter. The City Engineer will take into consideration any benefits that are estimated to accrue to the development property as a result of any required transportation facility improvements. A proportionality determination can be appealed pursuant to Chapter 16.76. The following general provisions apply whenever a proportionality analysis is conducted.

B. Mitigation of impacts due to increased demand for transportation facilities associated with the proposed development shall be provided

in rough proportion to the transportation impacts of the proposed development. When applicable, anticipated impacts will be determined by the TIA in accordance with Section 16.106.080. When no TIA is required, anticipated impacts will be determined by the City Engineer.

- C. The following shall be considered when determining proportional improvements:
 - 1. Condition and capacity of existing facilities within the impact area in relation to City standards. The impact area is generally defined as the area within a one-half-mile radius of the proposed development. If a TIA is required, the impact area is the TIA study area.
 - 2. Existing vehicle, bicycle, pedestrian, and transit use within the impact area.
 - 3. The effect of increased demand on transportation facilities and other approved, but not yet constructed, development projects within the impact area that is associated with the proposed development.
 - 4. Applicable TSP goals, policies, and plans.
 - 5. Whether any route affected by increased transportation demand within the impact area is listed in any City program including school trip safety; neighborhood traffic management; capital improvement; system development improvement, or others.
 - 6. Accident history within the impact area.
 - 7. Potential increased safety risks to transportation facility users, including pedestrians and cyclists.
 - 8. Potential benefit the development property will receive as a result of the construction of any required transportation facility improvements.
 - 9. Other considerations as may be identified in the review process pursuant to Chapter 16.72.
- **<u>Response:</u>** As described in the Transportation Documentation, this Comprehensive Plan Map/Zoning Map Amendment complies with OAR 660-012-0060 (1) and (2) because it will not result in a significant effect on the transportation system because the change in zoning will result in a decrease in potential trip generation. Please refer to Exhibit E for further information. Further, a transportation impact study will be prepared and submitted with the site plan review application to reflect planned trip generation and potential associated impacts from the project. Therefore, the criteria are met.

Chapter 16.108 - IMPROVEMENT PLAN REVIEW

16.108.010 - Preparation and Submission

An improvement plan shall be prepared and stamped by a Registered Civil Engineer certifying compliance with City specifications. Two (2) sets of the plan shall be submitted to the City for review. An improvements plan shall be accompanied by a review fee as per this Section.

A. Review Fee

Plan review fees are calculated as a percentage of the estimated total cost of improvements and are set by the "Schedule of Development and Business Fees" adopted by Resolution of the Council. This schedule is included herein for the purposes of information, but is deemed to be separate from and independent of this Code.

B. Engineering Agreement

A copy of an agreement or contract between the applicant and Registered Civil Engineer for:

- 1. Surveying sufficient to prepare construction plans.
- 2. Preparation of construction plans and specifications.
- 3. Construction staking, and adequate inspection.
- 4. Construction notes sufficient to develop accurate as-built plans.
- 5. Drawing of accurate as-built plans and submission of reproducible mylars for finals to the City.
- 6. Certificate stating that construction was completed in accordance with required plans and specifications.
- **<u>Response:</u>** Physical improvements to the site are not anticipated to be necessary as part of this Map Amendment or Partition. That said, in the future after a site plan application is submitted and approved, plans prepared by a registered civil engineer certifying compliance with City specifications can be submitted as part of construction permit submittal.

Chapter 16.110 - SANITARY SEWERS

16.110.030 - Service Availability

Approval of construction plans for new facilities pursuant to Chapter 16.106, and the issuance of building permits for new development to be served by existing sewer systems shall include certification by the City that existing or proposed sewer facilities are adequate to serve the development.

Response: According to comments provided by the City's Engineering Department in conjunction with the pre-application conference (PAC 2022-007), sanitary sewer service is available within SW Langer Drive to the northeast of the project site. There is also an existing private sanitary sewer line within the west side of the developed property. Further, all surrounding properties are improved with public sanitary sewer service whose existing laterals can be used, and a public sanitary sewer main extension is not anticipated. Therefore, sanitary sewer service is available to serve the site and the applicable standards are met. Specific planned improvements related to sanitary sewer will be shown and reviewed through the subsequent site design review application process.

Chapter 16.112 - WATER SUPPLY*

16.112.030 - Service Availability

Approval of construction plans for new water facilities pursuant to Chapter 16.106, and the issuance of building permits for new development to be served by existing water systems shall include certification by the City that existing or proposed water systems are adequate to serve the development.

<u>Response</u>: According to comments provided by the City's Engineering Department in conjunction with the pre-application conference (PAC 2022-007), there is currently a 10-inch diameter public water line within SW Langer Drive along the full length of the project site frontage. Therefore, water service is available to the site and the applicable standards are met. Specific planned improvements related to water lines will be shown and reviewed through the subsequent site design review application process.

Chapter 16.114 - STORM WATER*

16.114.030 - Service Availability

Approval of construction plans for new storm water drainage facilities pursuant to Chapter 16.106, and the issuance of building permits for new development to be served by existing storm water drainage systems shall include certification by the City that existing or proposed drainage facilities are adequate to serve the development.

Response: According to comments provided by the City's Engineering Department in conjunction with the pre-application conference (PAC 2022-007), there is currently a 12-inch diameter public storm sewer main within SE Langer Drive, along the north side of the project site. There is also an existing private storm sewer line within the west side of the developed property. Further, all surrounding properties are improved with public storm sewer main extension is not anticipated. Additionally, a Service Provider Letter (SPL) from Clean Water Services (CWS) is included as Exhibit F. As such, storm sewer service is available to the site and the applicable standards are met. Specific planned improvements related to stormwater infrastructure will be shown and reviewed through the subsequent site design review application process.

Chapter 16.116 - FIRE PROTECTION*

Response: This application involves a Zone Change and Partition that will not result in physical improvements to the property. Adequate water supply is currently available to the subject site. Existing fire hydrants are illustrated on the Existing Conditions Plan (Exhibit A), located east of the easternmost existing driveway and behind (east of) the Sherwood Plaza building. No serviceability deficiencies were identified at the pre-application conference (PAC 2022-007). An SPL from Tualatin Valley Fire & Rescue (TVF&R) will be included with the subsequent site plan review application that will demonstrate adequate access and flows are met for the future multi-family structures. The applicable criteria are met.

16.116.030 - Miscellaneous Requirements

A. Timing of Installation

When fire protection facilities are required, such facilities shall be installed and made serviceable prior to or at the time any combustible construction begins on the land unless, in the opinion of the Fire District, the nature or circumstances of said construction makes immediate installation impractical.

B. Maintenance of Facilities

All on-site fire protection facilities, shall be maintained in good working order. The Fire District may conduct periodic tests and inspection of fire protection and may order the necessary repairs or changes be made within ten (10) days.

C. Modification of Facilities

On-site fire protection facilities, may be altered or repaired with the consent of the Fire District; provided that such alteration or repairs shall be carried out in conformity with the provisions of this Chapter.

<u>Response</u>: These standards are understood, and fire protection installation will be timed so as to be serviceable prior to or at the time that combustible construction begins on the project site. These criteria are met or will be met as applicable.

Chapter 16.118 - PUBLIC AND PRIVATE UTILITIES

16.118.010 - Purpose

Public telecommunication conduits as well as conduits for franchise utilities including, but not limited to, electric power, telephone, natural gas, lighting, and cable television shall be installed to serve all newly created lots and developments in Sherwood.

16.118.020 - Standard

- A. Installation of utilities shall be provided in public utility easements and shall be sized, constructed, located and installed consistent with this Code, and applicable utility company and City standards.
- B. Public utility easements shall be a minimum of eight (8) feet in width unless a reduced width is specifically exempted by the City Engineer. An eight-foot wide public utility easement (PUE) shall be provided on private property along all public street frontages. This standard does not apply to developments within the Old Town Overlay.
- C. Where necessary, in the judgment of the City Manager or his designee, to provide for orderly development of adjacent properties, public and franchise utilities shall be extended through the site to the edge of adjacent property(ies).
- D. Franchise utility conduits shall be installed per the utility design and specification standards of the utility agency.
- E. Public Telecommunication conduits and appurtenances shall be installed per the City of Sherwood telecommunication design standards.
- F. Exceptions: Installation shall not be required if the development does not require any other street improvements. In those instances, the developer shall pay a fee in lieu that will finance installation when street or utility improvements in that location occur.
- **<u>Response</u>:** This application involves a Zone Change and Partition that will not result in physical improvements to the property. According to comments provided by the City's Engineering Department in conjunction with the pre-application conference (PAC 2022-007), an 8-foot-wide public utility easement (PUE) will likely be required along the property's frontage on SW Langer Drive. Franchise utilities are anticipated to be located and installed consistent with SZCDC, City, and utility company standards. These criteria

can be met and reviewed for compliance with the subsequent site plan review application.

16.118.030 - Underground Facilities

Except as otherwise provided, all utility facilities, including but not limited to, electric power, telephone, natural gas, lighting, cable television, and telecommunication cable, shall be placed underground, unless specifically authorized for above ground installation, because the points of connection to existing utilities make underground installation impractical, or for other reasons deemed acceptable by the City.

16.118.040 - Exceptions

Surface-mounted transformers, surface-mounted connection boxes and meter cabinets, temporary utility service facilities during construction, high capacity electric and communication feeder lines, and utility transmission lines operating at fifty thousand (50,000) volts or more may be located above ground. The City reserves the right to approve location of all surface-mounted transformers.

<u>Response</u>: Existing on-site utilities are located underground and new utilities are not anticipated to be necessary.

Division VII. - LAND DIVISIONS, SUBDIVISIONS, PARTITIONS, LOT LINE ADJUSTMENTS AND MODIFICATIONS

Chapter 16.122 - LAND PARTITIONS

16.122.010 - Generally

A. Approval Required

A tract of land or contiguous tracts under a single ownership shall not be partitioned into two (2) or more parcels until a partition application has been approved by the City Manager or his/her designee.

<u>Response</u>: This application involves a Partition application to create an additional parcel as shown on the Preliminary Partition Plan (Exhibit A).

16.122.020 - Approval Criteria: Preliminary Plat

Partitions shall not be approved unless:

- A. The partition complies with applicable zoning district standards and design standards in Division II, and all provisions of Divisions IV, VI, VIII and IX, and complies with Chapter 16.128 (Land Division Design Standards).
- **<u>Response</u>:** This application involves a Zoning Map Amendment from RC to HDR and a "paper" Partition to create a parcel for future needed housing. Upon approval, this application will result in no physical improvements to the property. As such, the applicable HDR district standards are addressed previously in this narrative. Pursuant to feedback received at the pre-application conference (PAC 2022-007), a subsequent site plan review application will be submitted to ensure compliance with specific design standards of Division II, as well as provision of public infrastructure, community design, etc. listed above. Chapter 16.128 is addressed later in this narrative.

Sherwood Plaza Apartments – City of Sherwood 2023 Partition and Zone Change Application Page 64 of 239

- B. The partition dedicates to the public all required common improvements and areas including but not limited to streets, parks, floodplains, and sanitary sewer, storm water, and water supply systems.
- **<u>Response</u>**: As shown on the Preliminary Partition Plan (Exhibit A), appropriate right-of-way is planned to be provided for a complete 36-foot half-street dedication. Dedication of other common improvements listed above will be reviewed at the time of future site plan review. The criterion is met, as applicable.
 - C. Adequate water, sanitary sewer and other public facilities exist to support the proposed use of the partitioned land, as determined by the City and are in compliance with City standards. For the purposes of this section:
 - 1. Connection to the City water supply system shall be deemed to be adequate water service.
- **Response:** A 10-inch diameter public water main exists within SW Langer Drive along the property's frontage and currently serves the western portion of the site. According to the Preapplication Conference Notes (Exhibit I) a new public water main is not anticipated to be necessary and adequate connection to the new parcel (future multi-family site) can be made. A future site plan review application will demonstrate compliance with SZCDC Chapter 16.112 Water Supply and provide verification of necessary easements. The criterion is met, as applicable.
 - 2. Connection to the City sewer system shall be deemed to be adequate sanitary sewer service if sewer lines are within three-hundred (300) feet of the partition or if the lots created are less than 15,000 square feet in area. Installation of private sewage disposal facilities shall be deemed adequate on lots of 15,000 square feet or more if the private system is permitted by County Health and City sewer lines are not within three-hundred (300) feet.
- **Response:** An 8-inch diameter private sanitary sewer main currently serves the western portion of the site. This application involves a Partition to facilitate a new parcel for needed housing, and as such, connection to a public sewer main is planned in the future. A future site plan review application will demonstrate compliance with the provisions of SZCDC Chapter 16.110 Sanitary Sewers and provide verification of necessary easements. The criterion is met, as applicable.
 - 3. The adequacy of other public facilities such as storm water and streets shall be determined by the City Manager or his/her designee based on applicable City policies, plans and standards for said facilities.
- **<u>Response:</u>** Pursuant to feedback received at the pre-application conference (PAC 2022-007), there were no serviceability deficiencies identified that would preclude approval of the two-parcel Partition shown on the Preliminary Partition Plan (Exhibit A). As discussed above, the property can be adequately served by public facilities and adequate right-of-way dedication is planned to be provided. Compliance with specific public infrastructure

standards will be reviewed through the subsequent site plan review process. Therefore, the criterion above is satisfied, as applicable.

D. Adjoining land can be developed, or is provided access that will allow future development, in accordance with this Code.

Response: As shown on the Existing Conditions Plan (Exhibit A), adjoining land is developed, and this application will not preclude development on adjacent properties.

E. Future Development Ability

In addition to the findings required by Section 16.122.010, the City Manager or his/her designee must find, for any partition creating lots averaging one (1) acre or more, that the lots may be re-partitioned or resubdivided in the future in full compliance with the standards of this Code. The City Manager or his/her designee may require the applicant to submit partition drawings or other data confirming that the property can be resubdivided. If re-partitioning or resubdividing in full compliance with this Code is determined not to be feasible, the City Manager or his/her designee shall either deny the proposed partition, require its redesign, or make a finding and condition of approval that no further partitioning or subdivision may occur, said condition to be recorded against the property.

Response: As shown on the Preliminary Partition Plan (Exhibit A), future Parcel 2 is approximately 3.37 acres in size. The property is envisioned to accommodate future multi-family housing, as demonstrated by the Conceptual Site Plan (Exhibit A). Further, the City may find that re-division of this property is not feasible due to the site dimensions and configuration, Collector facility access standards, and size. It is understood that a condition of approval may be imposed that no further division may occur.

16.122.030 - Final Partition Plat

By means of a Type I procedure, the City shall review the final plat based on findings regarding compliance with the following criteria:

<u>Response:</u> The final partition plat process is understood and does not require action by the Applicant at this time.

16.122.040 - Future Subdivision Compliance

If a partition exceeds two (2) acres and within one (1) year is repartitioned into more than two (2) parcels, and any single parcel is less than one (1) acre in size, full compliance with the subdivision regulations of this Code may be required.

- **<u>Response:</u>** As discussed previously, following approval of this Zone Change and Partition application, a subsequent site plan review application for multi-family housing is planned to be submitted. The Conceptual Site Plan (Exhibit A) illustrates the envisioned community and demonstrates future division of the property is not desired or planned. The criterion above is understood and is not relevant.
 - 16.122.050 Filing and Recording Requirements
 - A. Generally

Within twelve (12) months after City approval of a land partition, a partition plat shall be submitted to the County in accordance with its final partition plat and recording requirements.

B. Time Limit

The applicant shall submit the copy of the recorded partition to the City within 30 days of recording, and shall be completed prior to the issuance of any building permits on the re-configured lots.

C. Extension

After expiration of the twelve (12) months period following partition approval, the partition must be resubmitted for new approval. The City Manager or his/her designee may, upon written request by the applicant, grant an extension up to twelve (12) months upon a written finding that the facts have not changed to an extent sufficient to warrant re-filing of the partition and that no other development approval would be affected. For partitions granted between January 1, 2007 and December 31, 2009, the approval shall be extended until December 31, 2013.

<u>Response:</u> The City's process above is understood and can be met within the timeframe allotted.

Chapter 16.128 - LAND DIVISION DESIGN STANDARDS

- 16.128.010 Blocks
 - A. Connectivity
 - 1. Block Size

The length, width, and shape of blocks shall be designed to provide adequate building sites for the uses proposed, and for convenient access, circulation, traffic control and safety.

2. Block Length

Block length standards shall be in accordance with Section 16.108.040. Generally, blocks shall not exceed five-hundred thirty (530) feet in length, except blocks adjacent to principal arterial, which shall not exceed one thousand eight hundred (1,800) feet. The extension of streets and the formation of blocks shall conform to the Local Street Network map contained in the Transportation System Plan.

- 3. Pedestrian and Bicycle Connectivity. Paved bike and pedestrian accessways shall be provided on public easements or right-of-way consistent with Figure 7.401.
- **Response:** This application involves a two-parcel Partition and does not include the creation of new streets or blocks. The Conceptual Site Plan (Exhibit A) illustrates access is planned from the property's existing easternmost driveway on SW Langer Drive and internal sidewalks will connect to the public street system. Specific community design standards will be reviewed for compliance at time of future site plan review. As relevant, the connectivity standards are satisfied.
 - B. Utilities Easements for sewers, drainage, water mains, electric lines, or other utilities shall be dedicated or provided for by deed. Easements shall be a minimum of ten (10) feet in width and centered on rear or side lot lines; except for tie-back easements, which shall be

six (6) feet wide by twenty (20) feet long on side lot lines at the change of direction.

- **Response:** This application involves dividing the property into two separate parcels by way of a Partition. It does not include physical site alterations or require public or private improvements at this time. As discussed above, the property can be adequately served by public facilities and compliance with specific public infrastructure standards, including provision of necessary easements, will be reviewed through the subsequent site plan review process. Therefore, the criterion above is satisfied, as applicable.
 - C. Drainages

Where a subdivision is traversed by a watercourse, drainage way, channel or street, drainage easements or rights-of-way shall be provided conforming substantially to the alignment and size of the drainage.

<u>Response:</u> Watercourses, drainage ways, and channels are not present on the property. The criterion is not applicable.

16.128.020 - Pedestrian and Bicycle Ways

Pedestrian or bicycle ways may be required to connect cul-de-sacs, divide through an unusually long or oddly shaped block, or to otherwise provide adequate circulation.

<u>Response:</u> Pedestrian and bicycle connections are planned to provide adequate circulation to the public street system along SW Langer Drive. The specific alignment of facilities will be reviewed through the subsequent site plan review process. The criterion is satisfied, as applicable.

16.128.030 - Lots

A. Size and Shape

Lot size, width, shape, and orientation shall be appropriate for the location and topography of the subdivision or partition, and shall comply with applicable zoning district requirements, with the following exception:

- 1. Lots in areas not served by public sewer or water supply shall conform to any special County Health Department standards.
- **<u>Response:</u>** As discussed previously in this narrative, the new parcel is designed with appropriate lot dimensions for the HDR district and planned use. Additionally, the property is planned to be served by public sewer and water, as discussed above. The criteria above are met.
 - B. Access

All lots in a subdivision shall abut a public street, except as allowed for infill development under Chapter 16.68.

- **Response:** This application does not involve a subdivision. As shown on the Preliminary Partition Plan (Exhibit A), the new parcel has frontage on SW Langer Drive, a public street.
 - C. Double Frontage

Double frontage and reversed frontage lots are prohibited except where essential to provide separation of residential development from railroads, traffic arteries, adjacent nonresidential uses, or to overcome specific topographical or orientation problems. A five (5) foot wide or greater easement for planting and screening may be required.

- **<u>Response:</u>** As shown on the Preliminary Plans (Exhibit A), the new parcel does not have double or reversed frontage. The criterion is not applicable.
 - D. Side Lot Lines Side lot lines shall, as far as practicable, run at right angles to the street upon which the lots face, except that on curved streets side lot lines shall be radial to the curve of the street.
- **<u>Response:</u>** As shown on the Preliminary Partition Plan (Exhibit A), the new parcel is designed with side lot lines that are oriented 90 degrees (as far as practicable) to SW Langer Drive. The criterion is met.
 - E. Grading

Grading of building sites shall conform to the following standards, except when topography of physical conditions warrants special exceptions:

- 1. Cut slopes shall not exceed one (1) and one-half (1 1/2) feet horizontally to one (1) foot vertically
- 2. Fill slopes shall not exceed two (2) feet horizontally to one (1) foot vertically.
- **<u>Response:</u>** This application involves dividing the property into two separate parcels by way of a Partition. It does not include physical site alterations or require public or private improvements at this time. Preliminary site grading design and private and public infrastructure improvements will be reviewed at time of future site plan review application submittal.

V. Conclusion

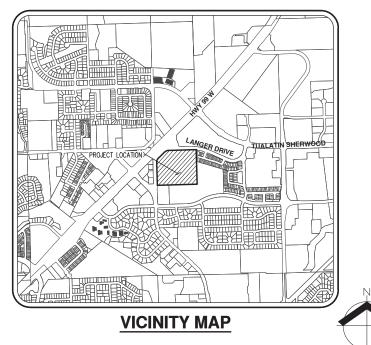
The required findings have been made, and this narrative and accompanying documentation demonstrate that the application is consistent with the applicable provisions of the City of Sherwood Zoning and Community Development Code. The evidence in the record is substantial and supports approval of the application. The City of Sherwood can rely upon this information in its approval of the application.



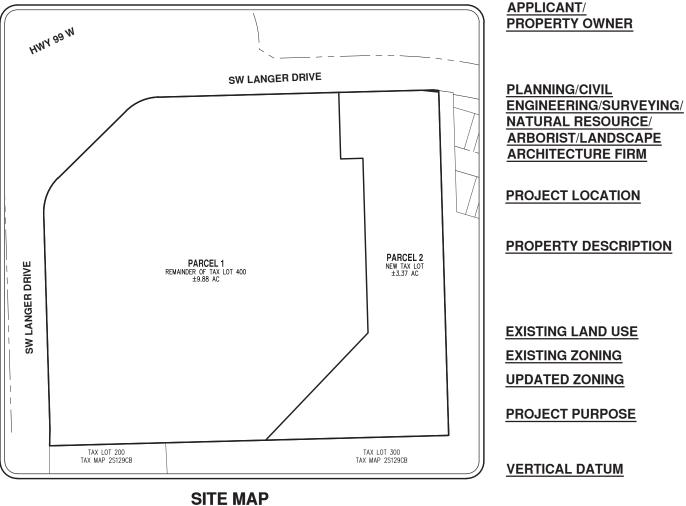
Exhibit A [Updated March 2023]: Preliminary Plans

SHERWOOD PLAZA

PRELIMINARY PARTITION AND ZONE CHANGE PLANS



LEGEND EXISTING PROPOSED **EXISTING** PROPOSED • DECIDUOUS TREE \odot STORM DRAIN CLEAN OUT STORM DRAIN CATCH BASIN 쑸 ★ CONIFEROUS TREE STORM DRAIN AREA DRAIN STORM DRAIN MANHOLE 0 FIRE HYDRANT Q ۲ GAS METER Ø WATER BLOWOFF Ŷ GAS VALVE Ø K WATER METER GUY WIRE ANCHOR (______ M WATER VALVE UTILITY POLE DOUBLE CHECK VALVE \boxtimes -0--POWER VAULT Ρ P AIR RELEASE VALVE ഗ് POWER JUNCTION BOX Δ SANITARY SEWER CLEAN OUT O 4 SANITARY SEWER MANHOLE POWER PEDESTAL COMMUNICATIONS VAULT C C SIGN ----Communications junction box \square STREET LIGHT . . ά COMMUNICATIONS RISER MAIL BOX MB Ó [MB] **EXISTING** PROPOSED RIGHT-OF-WAY LINE BOUNDARY LINE PROPERTY LINE CENTERLINE _ _ _ _ _ _ _ DITCH _ _ > _ _ _ _ > _ CURB EDGE OF PAVEMENT EASEMENT FENCE LINE GRAVEL EDGE POWER LINE OVERHEAD WIRE COMMUNICATIONS LINE _____ COM _____ ___ COM ____ FIBER OPTIC LINE GAS LINE STORM DRAIN LINE _____ m___ m___ SANITARY SEWER LINE _ _ _ _ _ SAN _ _ _ _ SAN _ WATER LINE Ordinance 2023-005, Exhibit 1 May 16, 2023



1"=80'

SHEET INDEX

P01 COVER SHEET WITH PLAN LEGEND
P02 EXISTING CONDITIONS PLAN
P03 PRELIMINARY PARTITION PLAN
P04 EXISTING SITE ZONING
P05 UPDATED SITE ZONING
SP6 CONCEPTUAL SITE PLAN

DRAWING FILE: 9539 COVER.DWG | LAYOUT: P01

Page 71 of 239

EXHIBIT A, Page 42 of 2 SIX CORNERS, LLC 121 SW MORRISON ROAD, SUITE 600 PORTLAND, OR 97204	AKS ENGINEERING & FORESTRY, LLC 12965 SW HERMAN FD. STE 100 TUALATIN, OR 97062 503:563:6151 WWLAKS-ENG.COM	ENGINEERING • SURVEYING • NATURAL RESOURCES FORESTRY • PLANNING • LANDSCAPE ARCHITECTURE
AKS ENGINEERING & FORESTRY, LLC CONTACT: MARIE HOLLADAY 12965 SW HERMAN ROAD, SUITE 100 TUALATIN, OR 97062 PH: 503–563–6151	D PLAZA ION	OREGON TAX MAP 2S129CB
LOCATED SOUTH AND EAST OF SW LANGER DRIVE IN THE CITY OF SHERWOOD, WASHINGTON COUNTY, OREGON TAX LOT 400 (WASHINGTON COUNTY ASSESSOR'S MAP 2S 129 CB) LOCATED IN THE NORTHWEST 1/4 OF THE SOUTHWEST 1/4 OF SECTION 29, TOWNSHIP 2 SOUTH, RANGE 1 WEST, WILLAMETTE MERIDIAN, WASHINGTON COUNTY, OREGON	SHERWOOD P PARTITION	RWOOD
COMMERCIAL SITE AND OPEN SPACE		SHE IAX LOT 400
RETAIL COMMERCIAL HIGH DENSITY RESIDENTIAL		
A TWO-PARCEL PARTITION AND SUBSEQUENT ZONE CHANGE ELEVATIONS ARE BASED ON WASHINGTON COUNTY BENCHMARK NO. 39, LOCATED AT THE SOUTH SIDE OF EASTBOUND HWY 99W AND WEST SIDE OF SW LANGER DRIVE. ELEVATION = 210.23 FEET (NGVD 29).	COVER SHEET WITH PLAN	
	DESIGNED BY: DRAWN BY: MANAGED BY: CHECKED BY: DATE: 03/23/2023 DATE: 03/23/2023 BABON REVEWAL DATE: 6 REVISIONS JOB NUMB 95339 SHEET PO ⁻	/30/24 ER

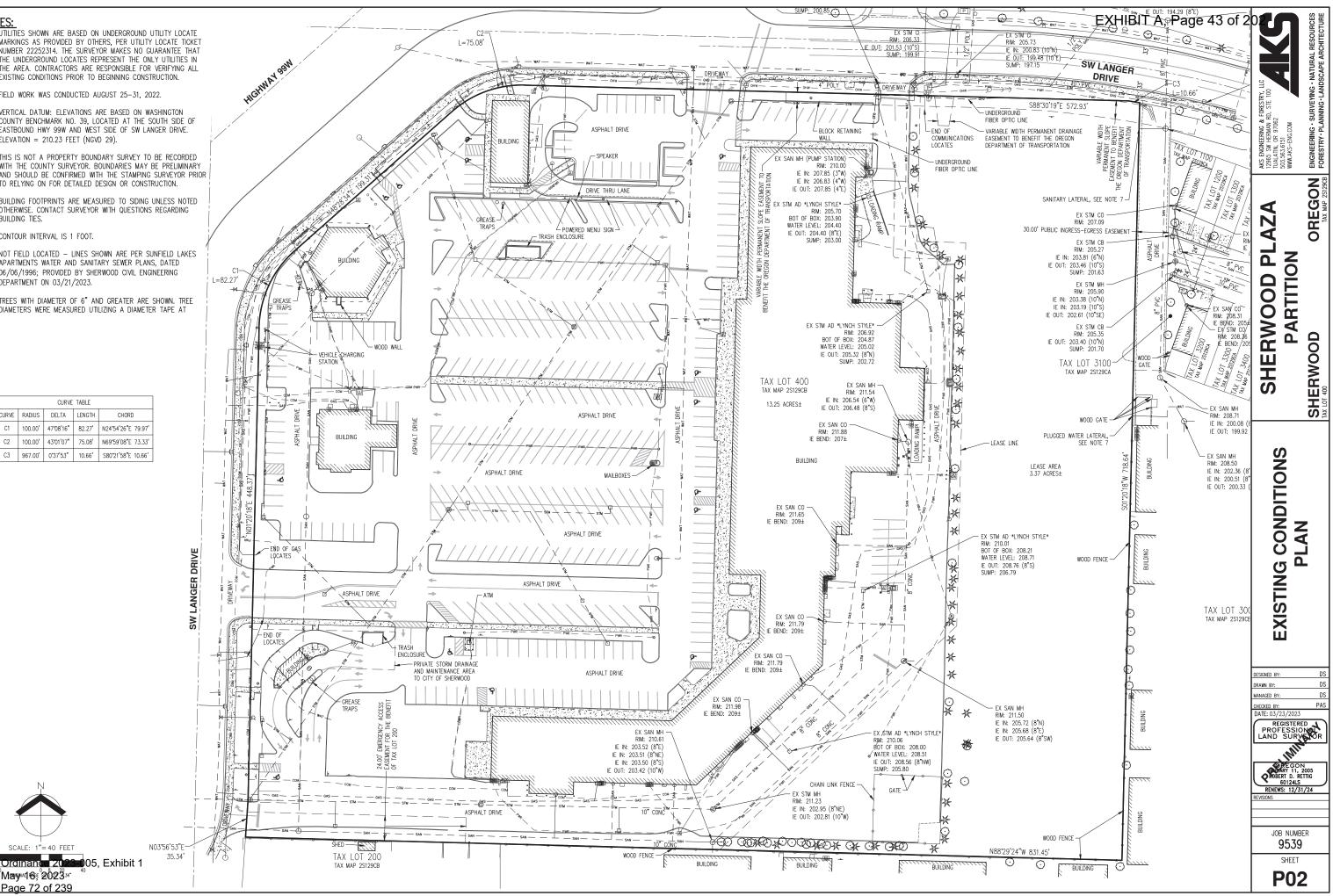
NOTES:

- UTILITIES SHOWN ARE BASED ON UNDERGROUND UTILITY LOCATE MARKINGS AS PROVIDED BY OTHERS, PER UTILITY LOCATE TICKET NUMBER 22252314. THE SURVEYOR MAKES NO GUARANTEE THAT THE UNDERGROUND LOCATES REPRESENT THE ONLY UTILITIES IN THE AREA. CONTRACTORS ARE RESPONSIBLE FOR VERIFYING ALL EXISTING CONDITIONS PRIOR TO BEGINNING CONSTRUCTION.
- FIELD WORK WAS CONDUCTED AUGUST 25-31, 2022.
- VERTICAL DATUM: ELEVATIONS ARE BASED ON WASHINGTON COUNTY BENCHMARK NO. 39, LOCATED AT THE SOUTH SIDE OF EASTBOUND HWY 99W AND WEST SIDE OF SW LANGER DRIVE. ELEVATION = 210.23 FEET (NGVD 29).
- THIS IS NOT A PROPERTY BOUNDARY SURVEY TO BE RECORDED WITH THE COUNTY SURVEYOR. BOUNDARIES MAY BE PRELIMINARY AND SHOULD BE CONFIRMED WITH THE STAMPING SURVEYOR PRIOR TO RELYING ON FOR DETAILED DESIGN OR CONSTRUCTION.
- BUILDING FOOTPRINTS ARE MEASURED TO SIDING UNLESS NOTED OTHERWISE. CONTACT SURVEYOR WITH QUESTIONS REGARDING BUILDING TIES.
- CONTOUR INTERVAL IS 1 FOOT.
- NOT FIELD LOCATED LINES SHOWN ARE PER SUNFIELD LAKES APARTMENTS WATER AND SANITARY SEWER PLANS, DATED 06/06/1996; PROVIDED BY SHERWOOD CIVIL ENGINEERING DEPARTMENT ON 03/21/2023.
- TREES WITH DIAMETER OF 6" AND GREATER ARE SHOWN. TREE DIAMETERS WERE MEASURED UTILIZING A DIAMETER TAPE AT



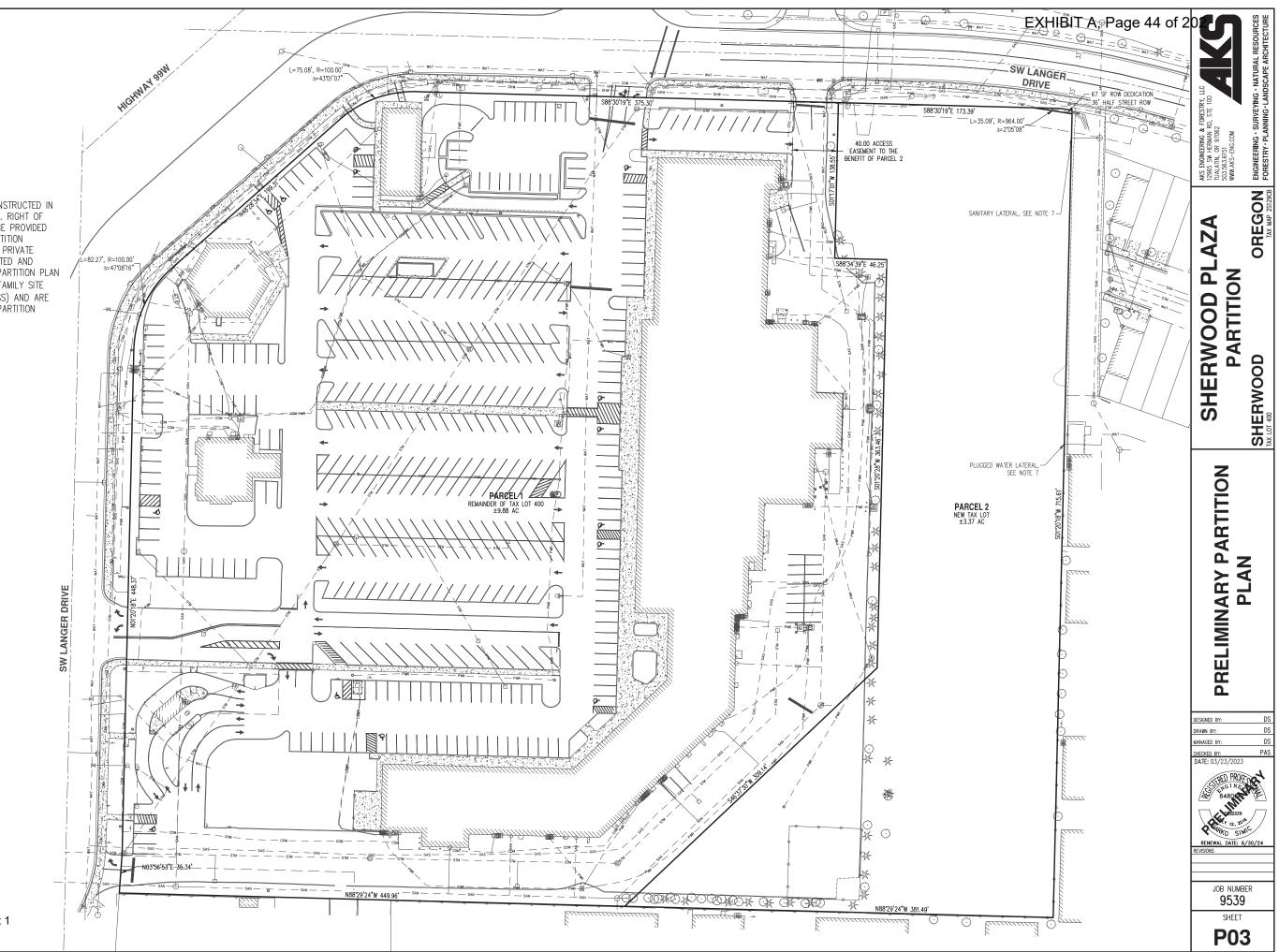
SCALE: 1"= 40 FEET

May+16; 20233 Page 72 of 239

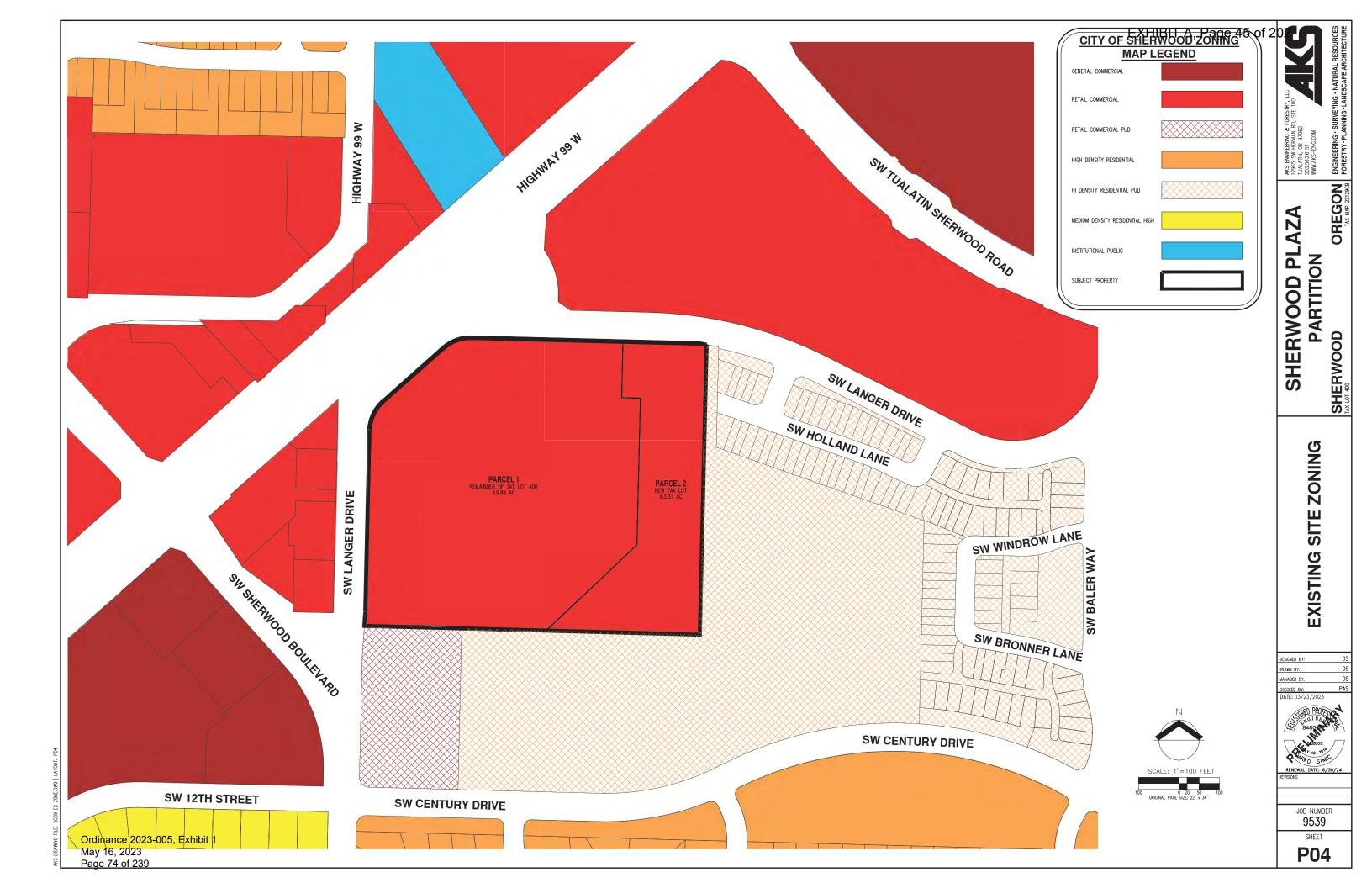


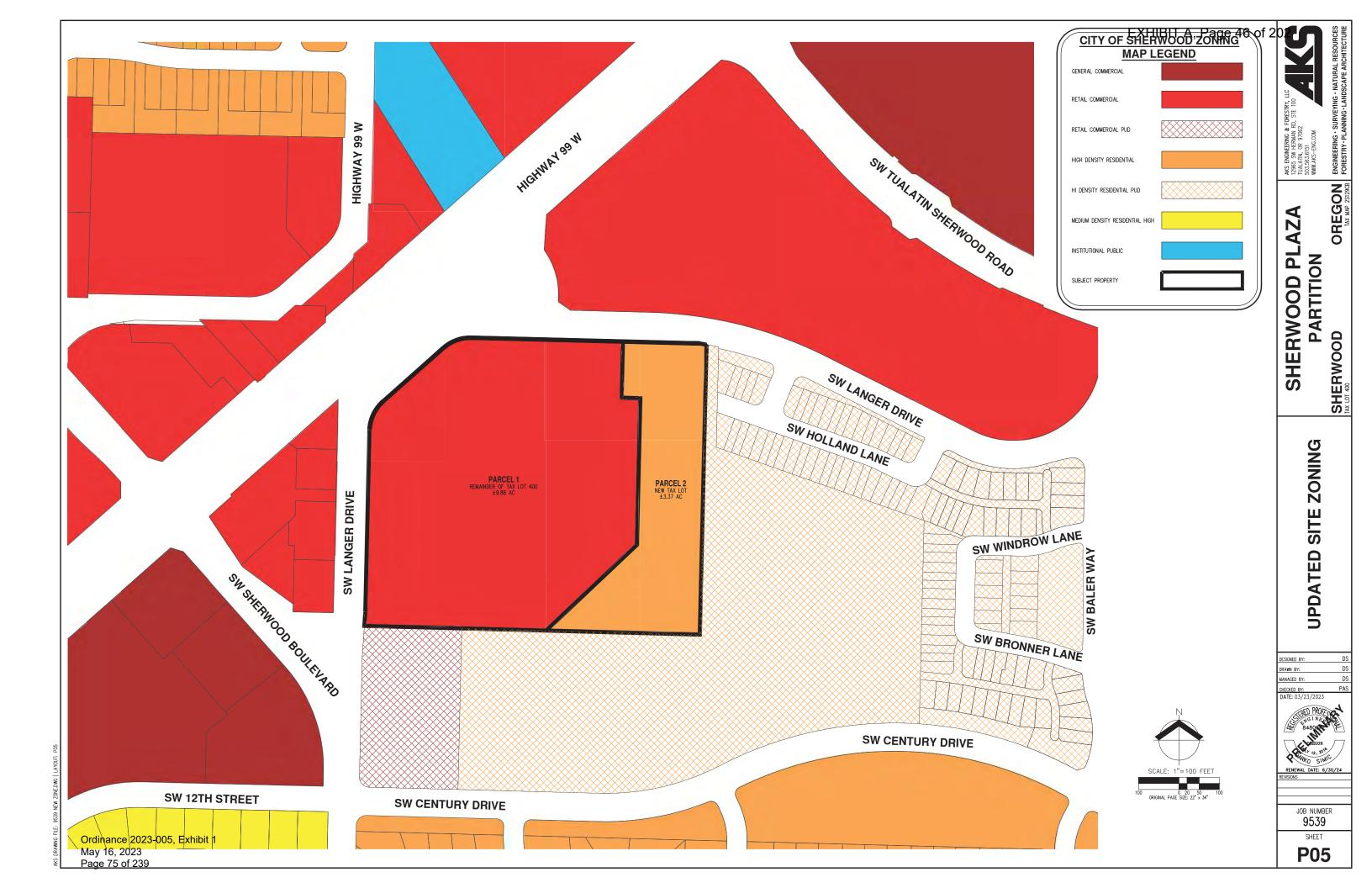
NOTE:

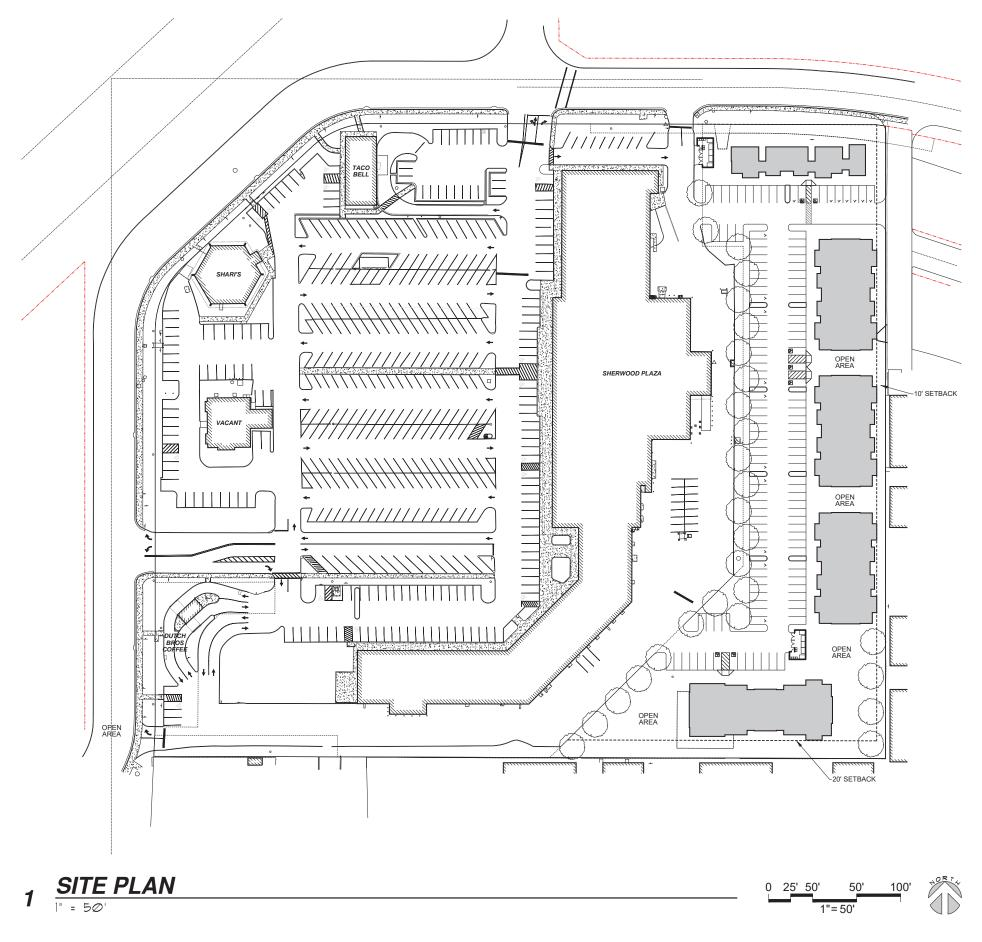
NO IMPROVEMENTS ARE TO BE CONSTRUCTED IN CONJUNCTION WITH THIS PARTITION. RIGHT OF WAY DEDICATION IS PLANNED TO BE PROVIDED AS SHOWN, AS PART OF THIS PARTITION APPLICATION. FUTURE PUBLIC AND PRIVATE IMPROVEMENTS ARE TO BE PERMITTED AND CONSTRUCTED APART FROM THIS PARTITION PLAN (THROUGH A SUBSEQUENT MULTI-FAMILY SITE PLAN REVIEW APPLICATION PROCESS) AND ARE NOT INCLUDED AS PART OF THIS PARTITION APPLICATION.











Ordinance 2023-005, Exhibit 1 May 16, 2023 Page 76 of 239 EXHIBIT A, Page 47 of 202



SHERWOOD PLAZA APARTMENTS HIGHWAY 99 AND SW LANGER DRIVE SHERWOOD, OREGON 97140 LANGER FAMILY LLC

PROJECT NO.
2022-151
DATE :
@1-23-2@23
DRAWN BY : KDM/TWG
CHECKED BY : FMS
REVISIONS
2022-151 SP6 / Site Plan 6
ODC
SP6



Exhibit B: City of Sherwood Land Use Application Forms & Checklists

Sherwood Oregon
U
Home of the Tualatin River National Wildlife Refuge

Case No. _____ Fee _____ Receipt #_____ Date _____ TYPE_____

City of Sherwood Application for Land Use Action

Type of Land Use Action Requested: (check all that apply)

nnexation

Plan Amendment (Proposed Zone HDR)

Planned Unit Development

Site Plan (square footage of building and parking area) Variance (list standards to be varied in description)

Conditional Use	
Partition (# of lots 2)
Subdivision (# of lots)
Other:	

By submitting this form the Owner, or Owner's authorized agent/ representative, acknowledges and agrees that City of Sherwood employees, and appointed or elected City Officials, have authority to enter the project site at all reasonable times for the purpose of inspecting project site conditions and gathering information related specifically to the project site.

Note: See City of Sherwood current Fee Schedule, which includes the "Publication/Distribution of Notice" fee, at <u>www.sherwoodoregon.gov.</u> Click on Government/Finance/Fee Schedule.

Owner/Applicant Information:

Applicant: Same as owner	Phone: Please contact consultant, below
Applicant Address: Same as owner	Email: Please contact consultant
Owner: Six Corners LLC	Phone: Please contact consultant
Owner Address: 121 SW Morrison Road, Suite 600, Portland	d OR 97204Email: <u>Please contact consulta</u> nt
Contact for Additional Information: Consultant: Marie Holladay; AKS Engineering & Forestry, LLC	
	N Herman Road, Suite 100, Tualatin, OR 97062
Property Information: holladayr	m@aks-eng.com; (503) 563-6151
Street Location: 16112 SW Langer Drive	

Tax Lot and Map No: Tax Lot 400 of Washington County Assessor's Map 2S129CBExisting Structures/Use: Commercial/±3.3-acre vacant portion of property east of Sherwood PlazaExisting Plan/Zone Designation: Retail Commercial (RC)Size of Property(ies)±13.25 total acres

Proposed Action:

Purpose and Description of Proposed Action:

A two-parcel partition to create a ±3.3-acre parcel intended for a subsequent zone change from RC to HDR.

Proposed Use: Future multifamily housing

Proposed No. of Phases (one year each): N/A

Authorizing Signatures:

1/1

I am the owner/authorized agent of the owner empowered to submit this application and affirm that the information submitted with this application is correct to the best of my knowledge.

I further acknowledge that I have read the applicable standards for review of the land use action I am requesting and understand that I must demonstrate to the City review authorities compliance with these standards prior to approval of my request.

Mm1/hAttorney/Agent	01/30/23	
Applicant's Signature	Date	
Wmi / Attorney/Agent	01/30/23	
Owner's Signature	Date	

The following materials must be submitted with your application or it will not be accepted at the counter. Once taken at the counter, the City has up to 30 days to review the materials submitted to determine if we have everything we need to complete the review. Applicant can verify submittal includes specific materials necessary for the application per checklist.

3 Copies of Application Form* completely filled out and signed by the property owner (or person with authority to make decisions on the property.

Copy of Deed to verify ownership, easements, etc.

At least 3 folded sets of plans*

At least 3 copies of narrative addressing application criteria*

Fee (along with calculations utilized to determine fee if applicable)

Neighborhood Meeting Verification including affidavit, sign-in sheet and meeting summary (required for Type III, IV and V projects)

* **Note** that the required numbers of copies identified on the checklist are required for completeness; however, upon initial submittal applicants are encouraged to submit only 3 copies for completeness review. Prior to completeness, the required number of copies identified on the checklist and one full electronic copy will be required to be submitted.



APPLICATION MATERIALS REQUIRED FOR

MINOR LAND PARTITION

Submit the following to the City of Sherwood Planning Department, 22560 SW Pine St., Sherwood, OR 97140: (503) 925-2308.

It is strongly suggested that you have a pre-application meeting with the City prior to submitting for a Minor Land Partition. (See *Pre-application Process* form for information.)

Fees: See City of Sherwood current Fee Schedule, which includes the "Publication/Distribution of Notice" fee, at <u>www sherwoodoregon.gov</u>. Click on Government/Planning/Planning Fees.

Note: The above fees are required at the time you submit for a minor land partition. Additional fees will be charged for building permit, system development charges, impact fees and other fees applicable to the development. These fees will be charged when you make application for building permit. Building permit application will not be accepted until the final plat is recorded.

II. <u>**BACKGROUND INFORMATION**</u> (all materials collated and folded (not rolled) to create *ten (10) sets)

*Note that the *final* application must contain ten (10) folded sets of the above, however, upon initial submittal of the application and prior to completeness review, the applicant may submit three (3) complete folded sets with the application in lieu of ten (10), with the understanding that ten (10) complete sets of the application materials will be required before the application is deemed complete and scheduled for review.



N

I.

Application Form – One original and nine (9) copies of a completed **City of Sherwood Application for Land Use Application** form. All owners must sign the application form.

Tax Map - Ten (10) copies of the latest Tax Map available from the Washington County Assessor's Office showing property within at least 300 feet with scale (1"=100' or 1"= 200') north point, date and legend.



Mailing Labels – Two (2) sets of mailing labels for property owners within 1,000 feet of the subject site, including a map of the area showing the properties to receive notice. Mailing labels are available from the Washington County Assessors office or a private title insurance company. Ownership records shall be based on the most current available information from the Tax Assessor's office. It is the applicant's responsibility to provide mailing labels that accurately reflect all property owners that reside within 1,000 feet of the subject site.



Vicinity Map – Ten (10) copies of a vicinity map showing the City limits and the Urban Growth Boundary.



Narrative – Ten (10) copies and <u>an electronic copy in Microsoft Word Format</u> of a narrative explaining the proposal in detail and a response to the Required Findings for Minor Land Partition located in Chapter 16 of the Municipal Code/Zoning & Development, Section 16.128. The Municipal Code/Zoning & Development is available online at <u>www.sherwoodoregon.gov</u>. Click on Government/Municipal Code.



Electronic Copy – An electronic copy of the entire application packet. This should include all submittal materials (narrative, vicinity map, mailing labels, site plan, preliminary plat, etc.).

III. <u>REQUIRED PLANS</u>

Submit ten (10) sets of the following <u>folded</u> full-size plans and <u>an electronic copy in PDF format</u>. Plans must have:

1) The proposed name of the development. If a proposed project name is the same as or similar to other existing projects in the City of Sherwood, the applicant may be required to modify the project name.

2) The name, address and phone of the owner, developer, applicant and plan producer.

3) North arrow,

4) Legend,

5) Date plans were prepared and date of any revisions

6) Scale clearly shown. Other than architectural elevations, all plans must be drawn to engineer scale.

7) All dimensions clearly shown.



Existing Conditions Plan - Existing conditions plan drawn to scale showing: property lines and dimensions, existing structures and other improvements such as streets and utilities, existing vegetation including trees, any floodplains or wetlands and any easements on the property. The existing conditions plan shall also include the slope of the site at 5-foot contour intervals



Preliminary Development Plans- Plans must be sufficient for the Hearing Authority to determine compliance with applicable standards. The following information is typically needed for adequate review:

included as applicable

- 1. The subject parcel(s), its dimensions and area and the buildable area of each lot.
- 2. The location and dimensions of proposed development, including the following:

Transportation

- a. Public and private streets with proposed frontage improvements including curb, gutters, sidewalks, planter strip, street lighting, distances to street centerline, pavement width, right-of-way width, bike lanes and driveway drops.
- b. Public and private access easements, width and location.
- c. General circulation plan showing location, widths and direction of existing streets, bicycle and pedestrian ways and transit routes and facilities.
- d. Show the location and distance to neighboring driveways and the width and locations of driveways located across the street.

- e. The location and size of accesses, sight distance and any fixed objects on collectors or arterial streets.
- f. Emergency accesses.
- Grading and Erosion Control
- g. Indicate the proposed grade at two (2)-foot contour intervals.
- h. Indicate the proposed erosion control measures to CWS standards (refer to CWS R&O 07-20).
- i. Show areas of cut and fill with areas of structural fill.
- j. Show the location of all retaining walls, the type of material to be used, the height of the retaining wall from the bottom of the footing to the top of the wall and the exposed height of the wall.

<u>Utilities</u>

- k. Utilities must be shown after proposed grade with 2-foot contour intervals.
- 1. Map location, purpose, dimensions and ownership of easements.
- m. Fire hydrant locations and fire flows.
- n. Water, sewer and stormwater line locations, types and sizes.
- o. Clearly indicate the private and public portions of the system.
- p. Above-ground utilities and manhole locations

Preliminary Stormwater Plan

- q. Show location, size and slope of water quality facility.
- r. Preliminary calculations justifying size of facility.
- s. The total square footage of the new and existing impervious area.
- t. Indicate a stormwater facility to CWS standards (CWS R&O 07-20).

Sensitive Areas

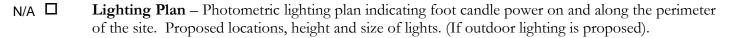
- u. Show any and all streams, ponds, wetlands and drainage ways.
- v. Indicate the vegetative corridor for sensitive areas to CWS standards. (CWS R&O 07-20).
- w. Indicate measures to avoid environmental degradation that meet CWS, DSL and Army Corp requirements.
- x. Flood elevation.
- y. Wetland delineation and buffering proposed.

Land Use

- z. Existing trees proposed to remain and trees to be removed and the drip-lines of trees proposed to remain.
- aa. Street tree location, size and type. (refer to Section 8.304.06 of the Community Development Code).
- bb. Structures proposed to remain and structures proposed to be built with their dimensions and the distances to property lines.
- cc. Location, size and height of proposed free-standing signs.
- dd. Location, height and type of fencing and walls.
- ee. For each lot, indicate the building envelope.



Reduced - Proposed Development Plans – One (1) reduced copy of the Proposed Development Plans on 8 1/2" by 11" sheets and one (1) reduced copy on 11" by 17" sheets.





Surrounding Land Uses – Existing land use including nature, size and location of existing structures within 300 feet.

MINOR LAND PARTITION UpdQrdihanae 20235005, Exhibit 1 May 16, 2023 Page 82 of 239

IV. DOCUMENTS REQUIRED



Title Report – Two (2) copies of a current preliminary title report available from a private title insurance company.



CWS Service Provider Letter – Four (4) copies of the CWS service provider letter if applicable. Note: The Clean Water Services (CWS) requires a pre-screening to determine if water quality sensitive areas exist on the property. If these sensitive areas exist, a Site Assessment and Service Provider Letter are required prior to submitting for a land partition or undertaking any development. This application will not be accepted without a completed Pre-Screening Form and if required a Service Provider Letter. Please contact CWS at (503) 846-3795.

V. ADDITIONAL DOCUMENTS THAT MAY BE REQUIRED

N/A Army Corps and DSL wetland applications and/or permits – Four (4) copies of required Divisions of State Lands and/or Army Corp of Engineers permits and/or permit applications if applicable.



Traffic Study – Four (4) copies of a traffic study (if required by the City Engineer).

- N/A If the proposal is next to a Washington County roadway, the applicant must submit an Access Report (Traffic Study) to Washington County Department of Land Use and Transportation (503) 846-8761. This application will not be accepted until an Access Report (Traffic Study) is submitted to Washington County and the Access Report is deemed complete by the County; or written verification from Washington County that an Access Report is not required is provided.
- N/A Soils Analysis and/or Geotechnical Report Four (4) copies completed by a registered Soils Engineer or Geologist including measures to protect natural hazards. (If required by the City Engineer).
- N/A Tree Report Two (2) copies of a tree report prepared by an arborist, forester, landscape architect, botanist or other qualified professional. (If trees are on-site).
- N/A D Natural Resource Assessment If required by Clean Water Services (CWS). The CWS Pre-Screening indicates as to whether this report is required or not.
- N/A D Wetland Delineation Study if required by Oregon Division of State Lands (DSL) or the Army Corps of Engineers.
- N/A D Other Special Studies and/or Reports if required by the Planning Director or the City Engineer to address issues identified in the pre-application meeting or during project review.
- N/A D Verification of compliance with other agency standards such as CWS, DSL, Army Corps of Engineers, ODOT, PGE, BPA, Washington County.



Exhibit C: Washington County Assessor's Map

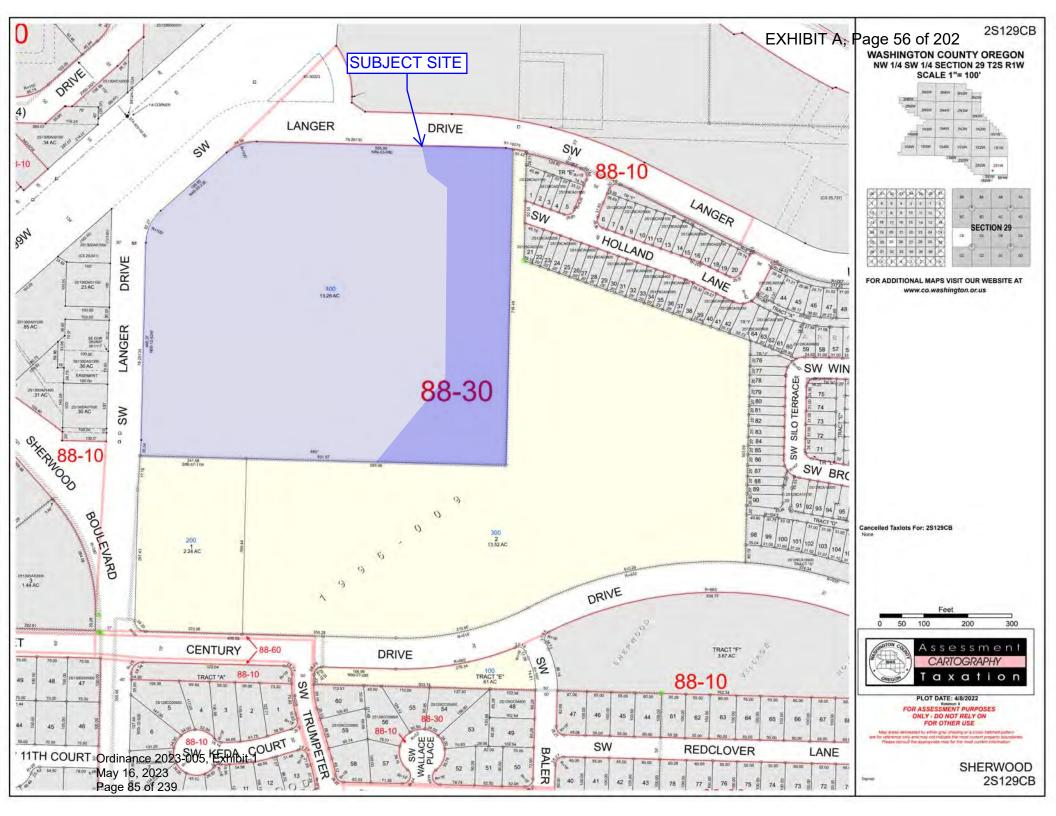




Exhibit D: Title Insurance Policy

OWNER'S POLICY OF TITLE INSURANCE

Issued By:

Policy Number:



36262201838

Any notice of claim and any other notice or statement in writing required to be given to the Company under this Policy must be given to the Company at the address shown in Section 18 of the Conditions.

COVERED RISKS

SUBJECT TO THE EXCLUSIONS FROM COVERAGE, THE EXCEPTIONS FROM COVERAGE CONTAINED IN SCHEDULE B, AND THE CONDITIONS, CHICAGO TITLE INSURANCE COMPANY, a Florida corporation (the "Company") insures, as of Date of Policy and, to the extent stated in Covered Risks 9 and 10, after Date of Policy, against loss or damage, not exceeding the Amount of Insurance, sustained or incurred by the Insured by reason of:

- 1. Title being vested other than as stated in Schedule A.
- 2. Any defect in or lien or encumbrance on the Title. This Covered Risk includes but is not limited to insurance against loss from
 - (a) A defect in the Title caused by
 - (i) forgery, fraud, undue influence, duress, incompetency, incapacity, or impersonation;
 - (ii) failure of any person or Entity to have authorized a transfer or conveyance;
 - (iii) a document affecting Title not properly created, executed, witnessed, sealed, acknowledged, notarized, or delivered;
 - (iv) failure to perform those acts necessary to create a document by electronic means authorized by law;
 - (v) a document executed under a falsified, expired, or otherwise invalid power of attorney;
 - (vi) a document not properly filed, recorded, or indexed in the Public Records including failure to perform those acts by electronic means authorized by law; or
 - (vii) a defective judicial or administrative proceeding.
 - (b) The lien of real estate taxes or assessments imposed on the Title by a governmental authority due or payable, but unpaid.
 - (c) Any encroachment, encumbrance, violation, variation, or adverse circumstance affecting the Title that would be disclosed by an accurate and complete land survey of the Land. The term "encroachment" includes encroachments of existing improvements located on the Land onto adjoining land, and encroachments onto the Land of existing improvements located on adjoining land.
- 3. Unmarketable Title.
- 4. No right of access to and from the Land.
- 5. The violation or enforcement of any law, ordinance, permit, or governmental regulation (including those relating to building and zoning) restricting, regulating, prohibiting, or relating to
 - (a) the occupancy, use, or enjoyment of the Land;
 - (b) the character, dimensions, or location of any improvement erected on the Land;
 - (c) the subdivision of land; or
 - (d) environmental protection

if a notice, describing any part of the Land, is recorded in the Public Records setting forth the violation or intention to enforce, but only to the extent of the violation or enforcement referred to in that notice.

Copyright American Land Title Association. All rights reserved.

CHICAGO TITLE INSURANCE COMPANY

- 6. An enforcement action based on the exercise of a governmental police power not covered by Covered Risk 5 if a notice of the enforcement action, describing any part of the Land, is recorded in the Public Records, but only to the extent of the enforcement referred to in that notice.
- 7. The exercise of the rights of eminent domain if a notice of the exercise, describing any part of the Land, is recorded in the Public Records.
- 8. Any taking by a governmental body that has occurred and is binding on the rights of a purchaser for value without Knowledge.
- 9. Title being vested other than as stated in Schedule A or being defective
 - (a) as a result of the avoidance in whole or in part, or from a court order providing an alternative remedy, of a transfer of all or any part of the title to or any interest in the Land occurring prior to the transaction vesting Title as shown in Schedule A because that prior transfer constituted a fraudulent or preferential transfer under federal bankruptcy, state insolvency, or similar creditors' rights laws; or
 - (b) because the instrument of transfer vesting Title as shown in Schedule A constitutes a preferential transfer under federal bankruptcy, state insolvency, or similar creditors' rights laws by reason of the failure of its recording in the Public Records
 - (i) to be timely, or
 - (ii) to impart notice of its existence to a purchaser for value or to a judgment or lien creditor.
- 10. Any defect in or lien or encumbrance on the Title or other matter included in Covered Risks 1 through 9 that has been created or attached or has been filed or recorded in the Public Records subsequent to Date of Policy and prior to the recording of the deed or other instrument of transfer in the Public Records that vests Title as shown in Schedule A.

The Company will also pay the costs, attorneys' fees, and expenses incurred in defense of any matter insured against by this Policy, but only to the extent provided in the Conditions.

IN WITNESS WHEREOF, CHICAGO TITLE INSURANCE COMPANY has caused this policy to be signed and sealed by its duly authorized officers.

Issuing Office or Agent: **Ticor Title Company of Oregon** 1433 SW 6th Avenue Portland, OR 97201 (503)646-4444 FAX (503)219-9984

Countersigned By:

Maik

Matthew London Authorized Officer or Agent



By:

Michael J. Nolan, President Attest:

Marjorie Nemzura, Secretary

Copyright American Land Title Association. All rights reserved.



EXCLUSIONS FROM COVERAGE

The following matters are expressly excluded from the coverage of this policy, and the Company will not pay loss or damage, costs, attorneys' fees, or expenses that arise by reason of:

- 1. (a) Any law, ordinance, permit, or governmental regulation (including those relating to building and zoning) restricting, regulating, prohibiting, or relating to
 - (i) the occupancy, use, or enjoyment of the Land;
 - (ii) the character, dimensions, or location of any improvement erected on the Land;
 - (iii) the subdivision of land; or
 - (iv) environmental protection;

or the effect of any violation of these laws, ordinances, or governmental regulations. This Exclusion 1(a) does not modify or limit the coverage provided under Covered Risk 5.

- (b) Any governmental police power. This Exclusion 1(b) does not modify or limit the coverage provided under Covered Risk 6.
- 2. Rights of eminent domain. This Exclusion does not modify or limit the coverage provided under Covered Risk 7 or 8.
- 3. Defects, liens, encumbrances, adverse claims, or other matters
 - (a) created, suffered, assumed, or agreed to by the Insured Claimant;
 - (b) not Known to the Company, not recorded in the Public Records at Date of Policy, but Known to the Insured Claimant and not disclosed in writing to the Company by the Insured Claimant prior to the date the Insured Claimant became an Insured under this policy;
 - (c) resulting in no loss or damage to the Insured Claimant;
 - (d) attaching or created subsequent to Date of Policy (however, this does not modify or limit the coverage provided under Covered Risk 9 and 10); or
 - (e) resulting in loss or damage that would not have been sustained if the Insured Claimant had paid value for the Title.
- 4. Any claim, by reason of the operation of federal bankruptcy, state insolvency, or similar creditors' rights laws, that the transaction vesting the Title as shown in Schedule A, is
 - (a) a fraudulent conveyance or fraudulent transfer; or
 - (b) a preferential transfer for any reason not stated in Covered Risk 9 of this policy.
- 5. Any lien on the Title for real estate taxes or assessments imposed by governmental authority and created or attaching between Date of Policy and the date of recording of the deed or other instrument of transfer in the Public Records that vests Title as shown in Schedule A.

Copyright American Land Title Association. All rights reserved.



SCHEDULE A

Name and Address of Title Insurance Company: Chicago Title Insurance Company c/o Tami Conn Ticor Title Company of Oregon 1433 SW 6th Avenue Portland, OR 97201

Address Reference: 16260 SW Langer Dr, Sherwood, OR 97140

Date of Policy	Amount of Insurance	Premium
June 30, 2022 at 01:41 PM	\$17,800,000.00	\$8,515.00

1. Name of Insured:

Six Corners LLC, an Oregon limited liability company

2. The estate or interest in the Land that is insured by this policy is:

A Fee

3. Title is vested in:

Six Corners LLC, an Oregon limited liability company

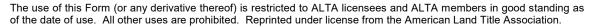
4. The Land referred to in this policy is described as follows:

SEE EXHIBIT "A" ATTACHED HERETO AND MADE A PART HEREOF

THIS POLICY VALID ONLY IF SCHEDULE B IS ATTACHED

END OF SCHEDULE A

Copyright American Land Title Association. All rights reserved.





This policy does not insure against loss or damage, and the Company will not pay costs, attorneys' fees or expenses that arise by reason of:

SPECIFIC ITEMS AND EXCEPTIONS:

- 1. Rights of the public to any portion of the Land lying within streets, roads and highways.
- 2. Easement(s) for the purpose(s) shown below and rights incidental thereto, as granted in a document:

Granted to:	State of Oregon, by and through its Department of Transportation, Highway Division
Purpose:	Permanent drainage easement and permanent slope easement
Recording Date:	April 3, 1991
Recording No:	91016075
Affects:	See document for specifics

3. Easement(s) for the purpose(s) shown below and rights incidental thereto, as granted in a document:

Granted to:	Owners of adjoining property to the South
Purpose:	Emergency access
Recording Date:	February 29, 2000
Recording No:	2000016135
Affects:	See document for specifics

4. Private Stormwater Facility Access & Maintenance Covenant, including the terms and provisions thereof,

Recording Date:	April 10, 2013
Recording No.:	2013-032032

5. Easement(s) for the purpose(s) shown below and rights incidental thereto, as granted in a document:

Granted to:	Portland General Electric Company
Purpose:	Transmission, distribution and sale of electricity and communications
Recording Date:	April 30, 2013
Recording No:	2013-038591
Affects:	A strip of land approximately 10 feet in width, whose exact location is not specified

6. Easement(s) for the purpose(s) shown below and rights incidental thereto, as granted in a document:

Granted to:	Portland General Electric Company
Purpose:	Transmission, distribution and sale of electricity and communication
Recording Date:	May 21, 2018
Recording No:	2018-035042
Affects:	A strip of land approximately 10 feet in width whose exact location is not specified

Copyright American Land Title Association. All rights reserved.



(continued)

7. A Deed of Trust, Assignment of Leases and Rents, Security Agreement and Fixture Filing, to secure an indebtedness in the amount shown below,

Amount:	\$17,400,000.00
Dated:	June 28, 2022
Trustor/Grantor:	Six Corners LLC, an Oregon limited liability company
Trustee:	Kevin P. Moran, Attorney at Law
Beneficiary:	OnPoint Community Credit Union
Loan No.:	not provided
Recording Date:	June 30, 2022
Recording No.:	2022-043210

8. An unrecorded lease with certain terms, covenants, conditions and provisions set forth therein as disclosed by the document

Entitled:	Memorandum of Lease
Lessor:	Clarence D. Langer and Lillian L. Langer, husband and wife
Lessee:	Portland Fixture Co., an Oregon corporation
Recording Date:	February 22, 1973
Recording No:	Book 910, Page 388

By multiple assignments and conveyances, the most recent of which runs to:

Assignee:	Six Corners, LLC, an Oregon limited liability company
Recording Date:	April 19, 2007
Recording No.:	2007-043813

The Lessor's interest is now held by the above referenced assignee.

By multiple assignments, the most recent of which runs to:

Assignee:Portland Fixture Limited Partnership, an Oregon limited partnershipRecording Date:December 31, 1986Recording No.:86061761

The lessee's interest is now held by the above referenced assignee.

By multiple assignments, the most recent of which runs to:

Assignee:	Six Corners LLC
Recording Date:	June 30, 2022
Recording No.:	2022-043209

The lessee's interest is now held by the above referenced assignee.

Copyright American Land Title Association. All rights reserved.



(continued)

A Lease Subordination Agreement, recorded June 30, 2022 at 2022-043211 which states that said lease has been made subordinate to the document

Entitled:Deed of Trust, Assignment of Leases and Rents, Security Agreement and Fixture FilingRecording Date:June 30, 2022Recording No:2022-043210

9. An unrecorded lease with certain terms, covenants, conditions and provisions set forth therein as disclosed by the document

Entitled:	Memorandum of Lease
Lessor:	Portland Fixture Limited Partnership
Lessee:	Shari's Management Corporation, an Oregon corporation
Recording Date:	October 20, 1997
Recording No:	97098196

Affects: A portion of the subject property.

The present ownership of the leasehold created by said lease and other matters affecting the interest of the lessee are not shown herein.

Subordination, Nondisturbance and Attornment Agreement, and the terms and conditions thereof:

OnPoint Community Credit Union
Shari's Management Corporation
Six Corners LLC
June 30, 2022
2022-043212

10. An unrecorded lease with certain terms, covenants, conditions and provisions set forth therein as disclosed by the document

Entitled:	Memorandum of Lease
Lessor:	Portland Fixture Limited Partnership, an Oregon limited partnership
Lessee:	Ross Dress for Less, Inc., a Virginia corporation
Recording Date:	February 25, 2018
Recording No:	2018-013466

Affects: A portion of the subject property.

Subordination, Nondisturbance and Attornment Agreement, and the terms and conditions thereof:

Lender:	OnPoint Community Credit Union
Tenant:	Ross Dress For Less, Inc.
Landlord:	Six Corners LLC
Recording Date:	June 30, 2022
Recording No:	2022-043225

Copyright American Land Title Association. All rights reserved.



(continued)

- 11. Rights of tenants, as tenants only, in unrecorded leases, with no rights to purchase.
- 12. Any rights, interests, or claims which may exist or arise by reason of the following matters disclosed by survey,

Job No.:	9539
Dated:	June 27, 2022
Prepared by:	AKS Engineering & Forestry, LLC
Matters shown:	

a) Building overhangs .3 feet over Northwest of property and 1.3 feet over Southeast of property line.

b) Wood/Chain link fence varies from .5 feet to 1.0 feet South of property line.

c) Power line, overhead wire, gas line, storm sewer line, sanitary sewer line and water line going into and out of property boundaries.

END OF SCHEDULE B

Copyright American Land Title Association. All rights reserved.

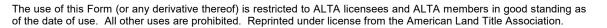




EXHIBIT "A" LEGAL DESCRIPTION

A tract of land in the Southwest one-quarter of Section 29, Township 2 South, Range 1 West, Willamette Meridian, in the City of Sherwood, County of Washington and State of Oregon, more particularly described as follows:

Beginning at the Northwest corner of the Southwest one-guarter of said Section 29; thence South 0°12'52" East a distance of 770.00 feet; thence North 89°56'49" East, parallel with the North line of the Southwest one-quarter of said Section 29, a distance of 48.43 feet to a point in the East line of that certain tract of land conveyed to the City of Sherwood by Deed recorded June 28, 1978, recorders Fee No. 78-029130 and the true point of beginning of the tract herein described; thence along the Easterly and Southerly line of said City of Sherwood Tract North 2°19'49" East a distance of 35.34 feet to a point opposite and 50.00 feet Easterly from Engineer's Center line Station 42+00 of said City of Sherwood tract: thence North 0°12'52" West a distance of 448.37 feet to the beginning of a 100.00 foot radius tangent curve to the right: thence along the arc of said curve a distance of 82.27 feet through a central angle of 47°08'15" (the long chord bears North 23°21'16" East a distance of 79.97 feet); thence North 46°55'23" East a distance of 199.85 feet to the beginning of a 100.00 foot radius tangent curve to the right; thence along the arc of said curve a distance of 74.98 feet through a central angle of 42°57'45" (the long chord bears North 68°24'16" East a distance of 73.24 feet); thence North 89°53'08" East a distance of 565.89 feet to a point opposite and 50.00 feet Southerly from Engineer's center line Station 56+50 of said City of Sherwood tract; thence North 84°12'42" East a distance of 17.53 feet; thence leaving the Southerly line of said City of Sherwood tract South 0°12'52" East, parallel with the West line of the Southwest one-quarter of said Section 29, a distance of 722.68 feet; thence South 89°56'49" West, parallel with the North line of the Southwest one-quarter of said Section 29, a distance of 831.57 feet to the point of beginning.

EXCEPT that portion that was conveyed to the State of Oregon by and through its Department of Transportation, Highway Division by Deed recorded April 3, 1991, Fee No. 91-016075.

Copyright American Land Title Association. All rights reserved.

CONDITIONS

1. DEFINITION OF TERMS

- The following terms when used in this policy mean:
- (a) "Amount of Insurance": The amount stated in Schedule A, as may be increased or decreased by endorsement to this policy, increased by Section 8(b), or decreased by Sections 10 and 11 of these Conditions.
- (b) "Date of Policy": The date designated as "Date of Policy" in Schedule A.
- (c) "Entity": A corporation, partnership, trust, limited liability company, or other similar legal entity.
- (d) "Insured": The Insured named in Schedule A.
 - (i) The term "Insured" also includes
 - (A) successors to the Title of the Insured by operation of law as distinguished from purchase, including heirs, devisees, survivors, personal representatives, or next of kin;
 - (B) successors to an Insured by dissolution, merger, consolidation, distribution, or reorganization;
 - (C) successors to an Insured by its conversion to another kind of Entity;
 - (D) a grantee of an Insured under a deed delivered without payment of actual valuable consideration conveying the Title
 - (1) if the stock, shares, memberships, or other equity interests of the grantee are wholly-owned by the named Insured,
 - (2) if the grantee wholly owns the named Insured,
 - (3) if the grantee is wholly-owned by an affiliated Entity of the named Insured, provided the affiliated Entity and the named Insured are both wholly-owned by the same person or Entity, or
 - (4) if the grantee is a trustee or beneficiary of a trust created by a written instrument established by the Insured named in Schedule A for estate planning purposes.
 - (ii) With regard to (A), (B), (C), and (D) reserving, however, all rights and defenses as to any successor that the Company would have had against any predecessor Insured.
- (e) "Insured Claimant": An Insured claiming loss or damage.
- (f) "Knowledge" or "Known": Actual knowledge, not constructive knowledge or notice that may be imputed to an Insured by reason of the Public Records or any other records that impart constructive notice of matters affecting the Title.
- (g) "Land": The land described in Schedule A, and affixed improvements that by law constitute real property. The term "Land" does not include any property beyond the lines of the area described in Schedule A, nor any right, title, interest, estate, or easement in abutting streets, roads, avenues, alleys, lanes, ways, or waterways, but this does not modify or limit the extent that a right of access to and from the Land is insured by this policy.
- (h) "Mortgage": Mortgage, deed of trust, trust deed, or other security instrument, including one evidenced by electronic means authorized by law.
- (i) "Public Records": Records established under state statutes at Date of Policy for the purpose of imparting constructive notice of matters relating to real property to purchasers for value and without Knowledge. With respect to Covered Risk 5(d), "Public Records" shall also include environmental protection liens filed in the records of the clerk of the United States District Court for the district where the Land is located.
- (j) "Title": The estate or interest described in Schedule A.
- (k) "Unmarketable Title": Title affected by an alleged or apparent matter that would permit a prospective purchaser or lessee of the Title or lender on the Title to be released from the obligation to purchase, lease, or lend if there is a contractual condition requiring the delivery of marketable title.

2. CONTINUATION OF INSURANCE

The coverage of this policy shall continue in force as of Date of Policy in favor of an Insured, but only so long as the Insured retains an estate or interest in the Land, or holds an obligation secured by a purchase money Mortgage given by a purchaser from the Insured, or only so long as the Insured shall have liability by reason of warranties in any transfer or conveyance of the Title. This policy shall not continue in force in favor of any purchaser from the Insured of either (i) an estate or interest in the Land, or (ii) an obligation secured by a purchase money Mortgage given to the Insured.

3. NOTICE OF CLAIM TO BE GIVEN BY INSURED CLAIMANT

The Insured shall notify the Company promptly in writing (i) in case of any litigation as set forth in Section 5(a) of these Conditions, (ii) in case Knowledge shall come to an Insured hereunder of any claim of title or interest that is adverse to the Title, as insured, and that might cause loss or damage for which the Company may be liable by virtue of this policy, or (iii) if the Title, as insured, is rejected as Unmarketable Title. If the Company is prejudiced by the failure of the Insured Claimant to provide prompt notice, the Company's liability to the Insured Claimant under the policy shall be reduced to the extent of the prejudice.

4. PROOF OF LOSS

In the event the Company is unable to determine the amount of loss or damage, the Company may, at its option, require as a condition of payment that the Insured Claimant furnish a signed proof of loss. The proof of loss must describe the defect, lien, encumbrance, or other matter insured against by this policy that constitutes the basis of loss or damage and shall state, to the extent possible, the basis of calculating the amount of the loss or damage.

Copyright American Land Title Association. All rights reserved.



(continued)

5. DEFENSE AND PROSECUTION OF ACTIONS

- (a) Upon written request by the Insured, and subject to the options contained in Section 7 of these Conditions, the Company, at its own cost and without unreasonable delay, shall provide for the defense of an Insured in litigation in which any third party asserts a claim covered by this policy adverse to the Insured. This obligation is limited to only those stated causes of action alleging matters insured against by this policy. The Company shall have the right to select counsel of its choice (subject to the right of the Insured to object for reasonable cause) to represent the Insured as to those stated causes of action. It shall not be liable for and will not pay the fees of any other counsel. The Company will not pay any fees, costs, or expenses incurred by the Insured in the defense of those causes of action that allege matters not insured against by this policy.
- (b) The Company shall have the right, in addition to the options contained in Section 7 of these Conditions, at its own cost, to institute and prosecute any action or proceeding or to do any other act that in its opinion may be necessary or desirable to establish the Title, as insured, or to prevent or reduce loss or damage to the Insured. The Company may take any appropriate action under the terms of this policy, whether or not it shall be liable to the Insured. The exercise of these rights shall not be an admission of liability or waiver of any provision of this policy. If the Company exercises its rights under this subsection, it must do so diligently.
- (c) Whenever the Company brings an action or asserts a defense as required or permitted by this policy, the Company may pursue the litigation to a final determination by a court of competent jurisdiction, and it expressly reserves the right, in its sole discretion, to appeal from any adverse judgment or order.

6. DUTY OF INSURED CLAIMANT TO COOPERATE

- (a) In all cases where this policy permits or requires the Company to prosecute or provide for the defense of any action or proceeding and any appeals, the Insured shall secure to the Company the right to so prosecute or provide defense in the action or proceeding, including the right to use, at its option, the name of the Insured for this purpose. Whenever requested by the Company, the Insured, at the Company's expense, shall give the Company all reasonable aid (i) in securing evidence, obtaining witnesses, prosecuting or defending the action or proceeding, or effecting settlement, and (ii) in any other lawful act that in the opinion of the Company may be necessary or desirable to establish the Title or any other matter as insured. If the Company is prejudiced by the failure of the Insured to furnish the required cooperation, the Company's obligations to the Insured under the policy shall terminate, including any liability or obligation to defend, prosecute, or continue any litigation, with regard to the matter or matters requiring such cooperation.
- (b) The Company may reasonably require the Insured Claimant to submit to examination under oath by any authorized representative of the Company and to produce for examination, inspection, and copying, at such reasonable times and places as may be designated by the authorized representative of the Company, all records, in whatever medium maintained, including books, ledgers, checks, memoranda, correspondence, reports, e-mails, disks, tapes, and videos whether bearing a date before or after Date of Policy, that reasonably pertain to the loss or damage. Further, if requested by any authorized representative of the Company, the Insured Claimant shall grant its permission, in writing, for any authorized representative of the Company to examine, inspect, and copy all of these records in the custody or control of a third party that reasonably pertain to the loss or damage. All information designated as confidential by the Insured Claimant provided to the Company pursuant to this Section shall not be disclosed to others unless, in the reasonable judgment of the Company, it is necessary in the administration of the claim. Failure of the Insured Claimant to submit for examination under oath, produce any reasonably requested information, or grant permission to secure reasonably necessary information from third parties as required in this subsection, unless prohibited by law or governmental regulation, shall terminate any liability of the Company under this policy as to that claim.

7. OPTIONS TO PAY OR OTHERWISE SETTLE CLAIMS; TERMINATION OF LIABILITY

In case of a claim under this policy, the Company shall have the following additional options:

(a) To Pay or Tender Payment of the Amount of Insurance.

To pay or tender payment of the Amount of Insurance under this policy together with any costs, attorneys' fees, and expenses incurred by the Insured Claimant that were authorized by the Company up to the time of payment or tender of payment and that the Company is obligated to pay.

Upon the exercise by the Company of this option, all liability and obligations of the Company to the Insured under this policy, other than to make the payment required in this subsection, shall terminate, including any liability or obligation to defend, prosecute, or continue any litigation.

- (b) To Pay or Otherwise Settle With Parties Other Than the Insured or With the Insured Claimant.
 - (i) to pay or otherwise settle with other parties for or in the name of an Insured Claimant any claim insured against under this policy. In addition, the Company will pay any costs, attorneys' fees, and expenses incurred by the Insured Claimant that were authorized by the Company up to the time of payment and that the Company is obligated to pay; or
 - (ii) to pay or otherwise settle with the Insured Claimant the loss or damage provided for under this policy, together with any costs, attorneys' fees, and expenses incurred by the Insured Claimant that were authorized by the Company up to the time of payment and that the Company is obligated to pay.

Upon the exercise by the Company of either of the options provided for in subsections (b)(i) or (ii), the Company's obligations to the Insured under this policy for the claimed loss or damage, other than the payments required to be made, shall terminate, including any liability or obligation to defend, prosecute, or continue any litigation.

Copyright American Land Title Association. All rights reserved.



(continued)

8. DETERMINATION AND EXTENT OF LIABILITY

This policy is a contract of indemnity against actual monetary loss or damage sustained or incurred by the Insured Claimant who has suffered loss or damage by reason of matters insured against by this policy.

- (a) The extent of liability of the Company for loss or damage under this policy shall not exceed the lesser of
 - (i) the Amount of Insurance; or
 - (ii) the difference between the value of the Title as insured and the value of the Title subject to the risk insured against by this policy.
- (b) If the Company pursues its rights under Section 5 of these Conditions and is unsuccessful in establishing the Title, as insured,
 - (i) the Amount of Insurance shall be increased by Ten percent (10%), and
 - (ii) the Insured Claimant shall have the right to have the loss or damage determined either as of the date the claim was made by the Insured Claimant or as of the date it is settled and paid.
- (c) In addition to the extent of liability under (a) and (b), the Company will also pay those costs, attorneys' fees, and expenses incurred in accordance with Sections 5 and 7 of these Conditions.

9. LIMITATION OF LIABILITY

- (a) If the Company establishes the Title, or removes the alleged defect, lien, or encumbrance, or cures the lack of a right of access to or from the Land, or cures the claim of Unmarketable Title, all as insured, in a reasonably diligent manner by any method, including litigation and the completion of any appeals, it shall have fully performed its obligations with respect to that matter and shall not be liable for any loss or damage caused to the Insured.
- (b) In the event of any litigation, including litigation by the Company or with the Company's consent, the Company shall have no liability for loss or damage until there has been a final determination by a court of competent jurisdiction, and disposition of all appeals, adverse to the Title, as insured.
- (c) The Company shall not be liable for loss or damage to the Insured for liability voluntarily assumed by the Insured in settling any claim or suit without the prior written consent of the Company.

10. REDUCTION OF INSURANCE; REDUCTION OR TERMINATION OF LIABILITY

All payments under this policy, except payments made for costs, attorneys' fees, and expenses, shall reduce the Amount of Insurance by the amount of the payment.

11. LIABILITY NONCUMULATIVE

The Amount of Insurance shall be reduced by any amount the Company pays under any policy insuring a Mortgage to which exception is taken in Schedule B or to which the Insured has agreed, assumed, or taken subject, or which is executed by an Insured after Date of Policy and which is a charge or lien on the Title, and the amount so paid shall be deemed a payment to the Insured under this policy.

12. PAYMENT OF LOSS

When liability and the extent of loss or damage have been definitely fixed in accordance with these Conditions, the payment shall be made within thirty (30) days.

13. RIGHTS OF RECOVERY UPON PAYMENT OR SETTLEMENT

(a) Whenever the Company shall have settled and paid a claim under this policy, it shall be subrogated and entitled to the rights of the Insured Claimant in the Title and all other rights and remedies in respect to the claim that the Insured Claimant has against any person or property, to the extent of the amount of any loss, costs, attorneys' fees, and expenses paid by the Company. If requested by the Company, the Insured Claimant shall execute documents to evidence the transfer to the Company of these rights and remedies. The Insured Claimant shall permit the Company to sue, compromise, or settle in the name of the Insured Claimant and to use the name of the Insured Claimant in any transaction or litigation involving these rights and remedies.

If a payment on account of a claim does not fully cover the loss of the Insured Claimant, the Company shall defer the exercise of its right to recover until after the Insured Claimant shall have recovered its loss.

(b) The Company's right of subrogation includes the rights of the Insured to indemnities, guaranties, other policies of insurance, or bonds, notwithstanding any terms or conditions contained in those instruments that address subrogation rights.

14. INTENTIONALLY DELETED

15. LIABILITY LIMITED TO THIS POLICY; POLICY ENTIRE CONTRACT

- (a) This policy together with all endorsements, if any, attached to it by the Company is the entire policy and contract between the Insured and the Company. In interpreting any provision of this policy, this policy shall be construed as a whole.
- (b) Any claim of loss or damage that arises out of the status of the Title or by any action asserting such claim shall be restricted to this policy.
- (c) Any amendment of or endorsement to this policy must be in writing and authenticated by an authorized person, or expressly incorporated by Schedule A of this policy.
- (d) Each endorsement to this policy issued at any time is made a part of this policy and is subject to all of its terms and provisions. Except as the endorsement expressly states, it does not (i) modify any of the terms and provisions of the policy, (ii) modify any prior endorsement, (iii) extend the Date of Policy, or (iv) increase the Amount of Insurance.

Copyright American Land Title Association. All rights reserved.



(continued)

16. SEVERABILITY

In the event any provision of this policy, in whole or in part, is held invalid or unenforceable under applicable law, the policy shall be deemed not to include that provision or such part held to be invalid, but all other provisions shall remain in full force and effect.

17. CHOICE OF LAW; FORUM

(a) Choice of Law: The Insured acknowledges the Company has underwritten the risks covered by this policy and determined the premium charged therefor in reliance upon the law affecting interests in real property and applicable to the interpretation, rights, remedies, or enforcement of policies of title insurance of the jurisdiction where the Land is located.

Therefore, the court or an arbitrator shall apply the law of the jurisdiction where the Land is located to determine the validity of claims against the Title that are adverse to the Insured and to interpret and enforce the terms of this policy. In neither case shall the court or arbitrator apply its conflicts of law principles to determine the applicable law.

(b) Choice of Forum: Any litigation or other proceeding brought by the Insured against the Company must be filed only in a state or federal court within the United States of America or its territories having appropriate jurisdiction.

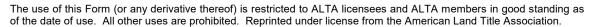
18. NOTICES, WHERE SENT

Any notice of claim and any other notice or statement in writing required to be given to the Company under this policy must be given to the Company at:

Chicago Title Insurance Company P.O. Box 45023 Jacksonville, FL 32232-5023 Attn: Claims Department

END OF CONDITIONS

Copyright American Land Title Association. All rights reserved.





ENDORSEMENT

Date: June 30, 2022

Issued By:

Attached to Policy Number:

36262201838



Premium: \$0.00

The Company hereby incorporates into the Conditions and Stipulations of the policy the following:

This policy is issued simultaneously with a Policy No. 36262201838 Owners Policy to . Any payment by the Company under said policy shall reduce pro tanto the liability of the Company under this policy.

This endorsement is issued as part of the policy. Except as it expressly states, it does not (i) modify any of the terms and provisions of the policy, (ii) modify any prior endorsements, (iii) extend the Date of Policy, or (iv) increase the Amount of Insurance. To the extent a provision of the policy or a previous endorsement is inconsistent with an express provision of this endorsement, this endorsement controls. Otherwise, this endorsement is subject to all of the terms and provisions of the policy and of any prior endorsements.

Order Reference: Six Corners LLC, an Oregon limited liability company

Chicago Title Insurance Company

Countersigned By:

Maggiemetcath

Authorized Officer or Agent Maggie Metcalf



Exhibit E: Transportation Documentation



January 24, 2023

Project# 28511

To:	Joy Chang, City of Sherwood
From:	Chris Brehmer, PE, Julia Kuhn, PE
Cc:	Marie Holladay, AKS Engineering & Forestry, LLC
RE:	Sherwood Plaza Apartments Rezone Transportation Planning Rule (TPR) Assessment

Six Corners, LLC is proposing to rezone approximately 3.3 acres of land from Retail Commercial (RC) to High Density Residential (HDR) to facilitate future development of apartments on the site. The proposed apartments are located at 16440 SW Langer Drive; the overall site is 13.2 acres but only 3.3 acres are proposed for rezoning. The change in zoning designation requires preparation of a Transportation Planning Rule (TPR) analyses per Oregon Administrative Rule (OAR) 066-012-060.

As summarized herein, the proposed change in zoning from RC to HDR would not result in a significant effect on the transportation system, as defined by the TPR because fewer vehicle trips could be realized assuming site development under the proposed zoning compared to the existing zoning. The remainder of this memorandum provides the details supporting this conclusion.

Transportation Planning Rule (TPR) Evaluation

Two sections of Oregon's Transportation Planning Rule apply to amendments to acknowledged land use designations. Per OAR 660-012-0060(1) and (2), the first step in assessing an amendment's potential transportation impact is to compare the vehicular trip generation of the site assuming a "reasonable worst-case" development scenario under the existing and proposed zoning. If the trip generation potential increases under the proposed zoning, additional analysis is required to assess whether the rezone will "significantly affect" the transportation system. Conversely, if the trip generation under the proposed zoning is equal to or less than that under the existing zoning, no additional quantitative analysis is necessary to conclude that the proposal does not "significantly affect" the transportation system.

Trip Generation Comparison

To test for a significant effect, we reviewed the change in trip generation potential of the permitted land uses associated with the existing RC versus the proposed HDR designation. Based on the City's Municipal Code, the following represents the "reasonable worse case" scenarios in trip making:

Per Title 16.220.020 of the Sherwood Municipal Code¹, permitted uses under RC zoning include, but are not limited to, a range of residential, civic, and commercial buildings. Assuming a floor-area-ratio of 0.25 on 3.3-acre parcel (consistent with other zone changes in Oregon) would yield a total of 36,000 square feet of building space (i.e., 3.3 acres × 0.25 × 43,560 square feet/acre). Based on the list of permitted uses and the potential trip generation on a per square foot basis, the highest potential trip generation would be associated with 36,000 square feet of medical office space.

¹ Source: <u>https://library.municode.com/or/sherwood/codes/code_of_ordinances?nodeld=TIT16ZOCODECO</u>

- Per Title 16.12.020 of the Sherwood Municipal Code, the permitted uses that could be considered under the HDR include a range of residential, accessory uses, as well as commercial and civic uses. Considering the development standards of Title 16.12.030.C, HDR zoning would allow development of detached homes, duplexes and multi-family units. Considering the zoning provisions and assuming a total FAR of 1.0, a 3.3-acre parcel would yield approximately 144,000 square feet of residential building size, in turn allowing approximately:
 - o 28 single family detached homes (at 5,000 square feet per home)
 - o 79 townhomes (at a maximum density of 24 dwelling units per acre per 16.12.010.E)
 - 92 apartment units (at 8,000 square feet for the first two units and 1,500 square feet for each additional unit)

Based on the above potential residential uses, 79 attached single family homes (i.e., townhomes) would result in the highest trip generation potential for the site.

Table 1 presents trip generation estimates for the potential zoning designation scenarios. These trip estimates are based on information contained in the *Trip Generation Manual* (11th Edition, as published by the Institute of Transportation Engineers). The daily and peak hour trip estimates all reflect the fitted equation trip rates.

Table 1. Trip Generation Comparison

Land Use	ITE Size	Cino	Average Daily Trips	Weekday AM Peak Hour			Weekday PM Peak Hour		
		Size		Total	In	Out	Total	In	Out
Existing RC Zoning									
Medical Office	720	36,000 sq ft	1,439	96	76	20	143	43	100
	Proposed HDR Zoning								
Single Family Attached	215	79 units	552	35	11	24	43	25	18
Proposed HDR Zoning - Existing RC Zoning									
Total Trips			-887	-61	-65	4	-100	-18	-82

In reviewing Table 1, Policy 1F.5 of the Oregon Highway Plan establishes the following thresholds for determining significance:

- Any proposed amendment that does not increase the average daily trips by more than 400 is not considered significant.
- Any proposed amendment that increases the average daily trips by more than 400 but less than 1,000 for state facilities is not considered significant where:
 - The annual average daily traffic is less than 5,000 for a two-lane highway
 - The annual average daily traffic is less than 15,000 for a three-lane highway
 - The annual average daily traffic is less than 10,000 for a four-lane highway
 - The annual average daily traffic is less than 25,000 for a five-lane highway
- If the increase in traffic between the existing plan and the proposed amendment is more than 1,000 average daily trips, then it is not considered a small increase in traffic and the amendment causes further degradation of the facility and would be subject to existing processes for resolution.

As shown, the rezone would result in a decrease in daily trips and accordingly, this does not constitute a significant impact per OHP Policy 1F.5.

Summary of Applicable Oregon Administrative Rule Criteria

OAR Section 660-12-0060 of the TPR sets forth the relative criteria for evaluating plan and land use regulation amendments. Table 2 summarizes the criteria in Section 660-012-0060 and the applicability to the proposed redesignation from RC to HDR.

Table 2. Summary of Criteria in OAR 660-012-0060

Section	Criteria	Applicable?
1	Describes how to determine if a proposed land use action results in a significant effect.	Yes
2	Describes measures for complying with Criteria #1 where a significant effect is determined.	No
3	Describes measures for complying with Criteria #1 and #2 without assuring that the allowed land uses are consistent with the function, capacity and performance standards of the facility.	No
4	Determinations under Criteria #1, #2, and #3 are coordinated with other local agencies.	Yes
5	Indicates that the presence of a transportation facility shall not be the basis for an exception to allow development on rural lands.	No
6	Indicates that local agencies should credit developments that provide a reduction in trips.	No
7	Outlines requirements for a local street plan, access management plan, or future street plan.	No
8	Defines a mixed-use, pedestrian-friendly neighborhood.	No
9	A significant effect may not occur if the rezone is identified on the City's Comprehensive Plan and assumed in the adopted Transportation System Plan.	No
10	Agencies may consider measures other than vehicular capacity if within an identified multimodal mixed-use area (MMA).	No
11	Allows agencies to override the finding of a significant effect if the application meets the balancing test.	No

As shown in Table 2, there are eleven criteria that apply to Plan and Land Use Regulation Amendments. Of these, two are applicable to the proposed land use action. These criteria are provided below in italics with our response shown in standard font.

OAR 660-12-0060(1) If an amendment to a functional plan, an acknowledged comprehensive plan, or a land use regulation (including a zoning map) would significantly affect an existing or planned transportation facility, then the local government must put in place measures as provided in section (2) of this rule, unless the amendment is allowed under section (3), (9) or (10) of this rule. A plan or land use regulation amendment significantly affects a transportation facility if it would:

(a) Change the functional classification of an existing or planned transportation facility (exclusive of correction of map errors in an adopted plan);

(b) Change standards implementing a functional classification system; or

(c) Result in any of the effects listed in paragraphs (A) through (C) of this subsection based on projected conditions measured at the end of the planning period identified in the adopted TSP. As part of evaluating projected conditions, the amount of traffic projected to be generated within the area of the amendment may be reduced if the amendment includes an enforceable, ongoing requirement that would demonstrably limit traffic generation, including, but not limited to, transportation demand management. This reduction may diminish or completely eliminate the significant effect of the amendment.

(A) Types or levels of travel or access that are inconsistent with the functional classification of an existing or planned transportation facility;

(B) Degrade the performance of an existing or planned transportation facility such that it would not meet the performance standards identified in the TSP or comprehensive plan; or

(C) Degrade the performance of an existing or planned transportation facility that is otherwise projected to not meet the performance standards identified in the TSP or comprehensive plan.

Response: The proposed change in zoning designation could result in a decrease in daily trip making and as such does not constitute a significant impact per OHP Policy 1F.5. Further, no changes to the City's functional street classification designations or standards are warranted by the change in designation and the adjacent facilities are appropriate for the designations.

(4) Determinations under sections (1)–(3) of this rule shall be coordinated with affected transportation facility and service providers and other affected local governments.

Response: The Applicant is coordinating the proposed zone change with the City of Sherwood and ODOT.

Conclusions

As discussed herein, our review concluded that:

The change in zoning from RC to HDR would result in a decrease in potential trip generation, therefore no significant impact would occur as defined by the TPR and OHP Policy 1F.5.

Please let us know if you need any additional information as part of your review.





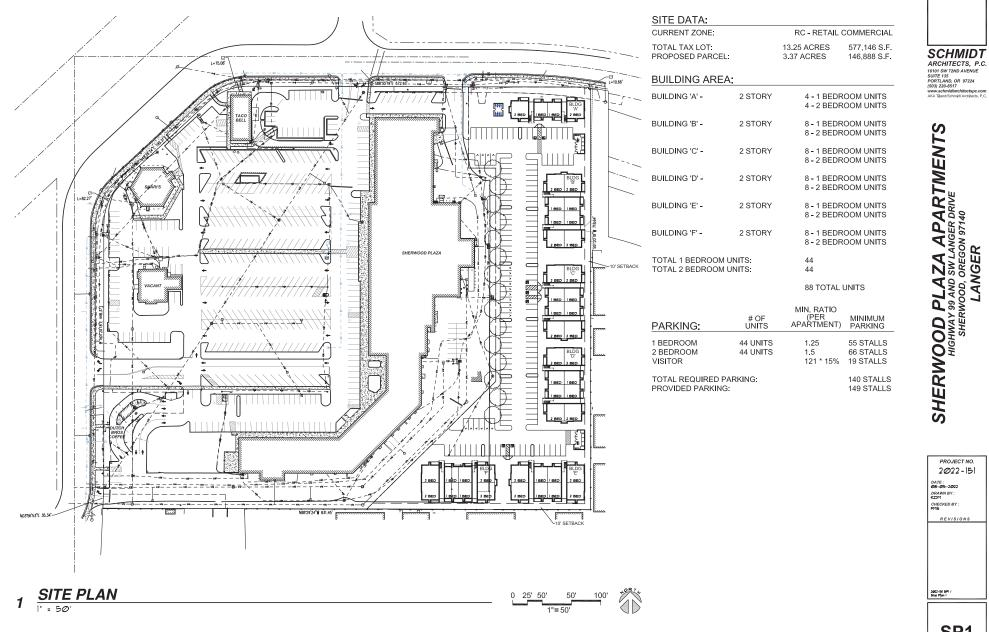
Exhibit F: Clean Water Services (CWS) Service Provider Letter

EXHIBIT A, Page 78 of 262 CleanWater Services

SENSITIVE AREA PRE-SCREENING SITE ASSESSMENT

Cl	ean Water Services File Number
 Jurisdiction: Property Information (example: 1S234AB01400) Tax lot ID(s): 	_
OR Site Address: City, State, Zip:	Phone/fax:
 Development Activity (check all that apply) Addition to single family residence (rooms, deck, garage) Lot line adjustment Minor land partition Residential condominium Commercial condominium Residential subdivision Single lot commercial Multi lot commercial Other 	4. Applicant Information Name: Company: Address: City, State, Zip: Phone/fax: Email:
6. Will the project involve any off-site work? Yes No	
Location and description of off-site work: 7. Additional comments or information that may be needed to ι	Inderstand your project:
Services have authority to enter the project site at all reasonable time information related to the project site. I certify that I am familiar wit knowledge and belief, this information is true, complete, and accura Print/type name	DE. All required permits and approvals must be obtained and presentative, acknowledges and agrees that employees of Clean Water es for the purpose of inspecting project site conditions and gathering h the information contained in this document, and to the best of my te.
Signature Cum Cuhhm	Date
 Resources Assessment Report may also be required. Based on review of the submitted materials and best available inform site. This Sensitive Area Pre-Screening Site Assessment does NOT elim they are subsequently discovered. This document will serve as your St 3.02.1, as amended by Resolution and Order 19-22. All required per local, State and federal law. Based on review of the submitted materials and best available inform existing or potentially sensitive area(s) found near the site. This Sensiti evaluate and protect additional water quality sensitive areas if they are Provider Letter as required by Resolution and Order 19-5, Section 3.0 approvals must be obtained and completed under applicable local, st THIS SERVICE PROVIDER LETTER IS NOT VALID UNLESS The proposed activity does not meet the definition of development or OR SERVICE PROVIDER LETTER IS REQUIRED. Reviewed by 	s exist on the site or within 200 feet on adjacent properties, a Natural ation sensitive areas do not appear to exist on site or within 200' of the inate the need to evaluate and protect water quality sensitive areas if ervice Provider Letter as required by Resolution and Order 19-5, Section mits and approvals must be obtained and completed under applicable ation the above referenced project will not significantly impact the ive Area Pre-Screening Site Assessment does NOT eliminate the need to re subsequently discovered. This document will serve as your Service 2.1, as amended by Resolution and Order 19-22. All required permits and ate and federal law. CWS APPROVED SITE PLAN(S) ARE ATTACHED. r the lot was platted after 9/9/95 ORS 92.040(2). NO SITE ASSESSMENT Date Materservices.org • Fax: (503) 681-4439 50 SW Hillsboro Highway, Hillsboro, Oregon 97123
May 16, 2023	Revised 2/2020

EXHIBIT A, Page 79 of 202



Ordinance 2023-005, Exhibit 1 May 16, 2023 Page 108 of 239

File: XNL_PRD.EC.SO22 PRD.EC.SO22 PRD.EC.SO22 - ISINDreamont File: XNL_PRD.EC.SO22 PRD.EC.SO22 - BRD.EC.SO22 - ISINDreamont Updatestic Jobi2 - 080-05115:29:32 Current: 2022 - 080-05115:29:44.55 Luper: staten-6 Luper: Site Plan 1

SP1



Exhibit G [Updated March 2023]: Economic Need Analysis



MEMORANDUM

DATE: March 14, 2023

- TO: SIX CORNERS, LLC 121 SW Morrison Rd. Suite 600 Portland, OR 97204
- FROM: Brendan Buckley Johnson Economics, LLC

SUBJECT: Need Analysis of Retail vs. High Density Housing Uses at a Site in Sherwood, OR

JOHNSON ECONOMICS have completed an analysis of the appropriateness of a site located in central Sherwood, Oregon for the common uses under its current and proposed zoning. The 3.3-acre site is portion of a larger 13.2-acre parcel that is current zoned Retail Commercial (RC). An application has been submitted to rezone this portion of the parcel to High Density Residential (HDR) in order to allow a multi-family housing development.

This analysis examines the site for appropriateness for these uses from a market perspective, assessing the layout and location for successful retail or multi-family housing. This memo reviews the findings of our analysis of demand and supply of land for retail commercial and housing uses in Sherwood.

CONTENTS

2
2
4
4
4
7
11
12
12



I. EXECUTIVE SUMMARY

The analysis presented in this memo supports a zone change at the subject site from a retail commercial zone to a high-density residential zone based on market factors and land need findings. The following is a summary of major findings:

- The subject site's location and configuration present challenges to retail use in terms of visibility and access, as well as effective site planning. Retail uses at this ±3.3 site would be unlikely to form a cohesive retail environment with the existing nearby shopping centers which are oriented away from the subject site.
- Residential uses at the site do not face similar challenges and are likely feasible as evidenced by the existing multi-family development in the adjoining HDR zones to the east and south. Multi-family development is a common transitional use found at the border of residential and commercial areas with proper buffering.
- Vertical mixed-use residential/commercial development is currently allowed in the RC zone at the density of the HDR zone, but this mixed-use building type is highly infeasible in this location do to increased cost of development, and low chances of success for the ground floor uses.
- Recent studies of 20-year land need adopted by the City forecasted a likely shortage of residential land in all zoning categories, including HDR, and recommended a range of strategies to address this shortage, including possible rezoning.
- The study of employment land needs forecasted slow growth in retail space demand in coming years, and a likely surplus of retail commercial zoned land to accommodate it. Recent retail market trends support a finding of relatively steady retail need in Sherwood in recent decades and slow growth in total retail space use. There is currently vacant retail space available in Sherwood's major shopping centers that would likely outcompete retail offered at the subject site with much better visibility and access.

Analysis supporting these findings is presented in the following sections.

II. SUBJECT SITE AND PROPOSED USE

The subject site is located on SW Langer Drive in north-central Sherwood. The site is roughly 3.3 vacant acres located on the eastern edge of a larger 13.2 acre parcel that is predominantly occupied by the existing Sherwood Plaza shopping mall.

The subject site is physically and visually separated from the rear of the shopping center by a grove of trees. To the east and south of the subject site are high density housing developments. The proposed zone change would allow the subject site to be developed in a similar manner to these adjacent residential uses.





Figure 1: Subject Site Location, North Central Sherwood

Source: Google, Johnson Economics

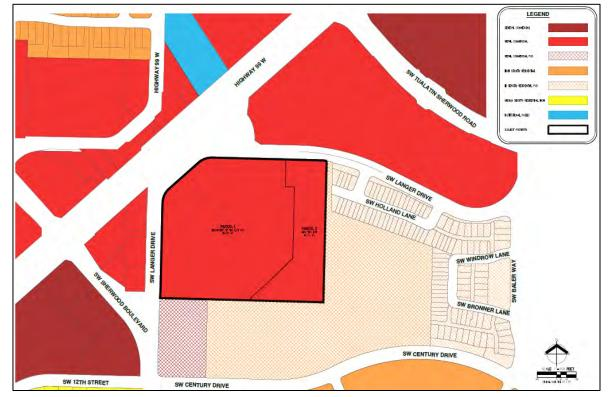


Figure 2: Current Zoning, Subject Site & Area, North Central Sherwood

Source: AKS Engineering



CURRENT ZONE: Retail Commercial (RC), Purpose and Permitted Uses

The City of Sherwood Municipal Code defines the purpose of the RC zone as follows:

The RC zoning district provides areas for general retail and service uses that neither require larger parcels of land, nor produce excessive environmental impacts.... (Chapter 16.22.010)

The RC zone permits a range of commercial uses including general retail and office uses, while prohibiting or placing conditions on some businesses that would have negative impacts (such as traffic, noise, outdoor yard space, and others.)

The RC zone allows for multi-family housing units at the same permitted density as the HDR zone. However, the RC zone requires that this housing be on the upper floors of vertical mixed-use development with non-residential use on the ground floor, among other standards. It does not permit standalone multi-family housing.

PROPOSED ZONE: High Density Residential (HDR), Purpose and Permitted Uses

The proposed new zone for the subject site is HDR, which the Municipal Code describes as follows:

The HDR zoning district provides for higher density multi-family housing and other related uses with density of 16.8 to 24 dwelling units per acre.... (Chapter 16.12.010)

The zone allows for almost all standard types of housing, other than manufactured home parks, so long as density and other standards are met.

The proposed zone change would allow for the development of a multi-family housing complex of roughly 80 units. In accordance with the HDR zone, approximately 80 units on 3.3 acres, would translate to a housing density of 24 units per acre.

III. SITE AND LOCATION ANALYSIS

From a market perspective the subject site, like any property, will have strengths and weaknesses as a physical location for different potential land uses. While zoning determines what is allowed on a specific property, real estate market forces will determine if or when a property is actually developed. In some cases, the disparity between what is permitted and what is economically feasible may lead to properties languishing indefinitely. In the case of the vacant subject property, the surrounding area provides some examples of some typical uses in the RC or HDR zones as a guide to potential successful development scenarios.

RETAIL USE OF THE SUBJECT SITE

The subject site is likely to face some challenges as a retail commercial site due to the property'sconfiguration and location. The key determinants of retail success and strength of location are:Sherwood Zone Change: Retail and Housing Market Analysis4 | P a g e



- Visibility
- Access
- Traffic volumes to take advantage of these factors
- Site plan/format

Outside of a more compact downtown district, retail is commonly located along major arterials and highways to improve visibility and access. This is the case in Sherwood, where much of the general and retail commercial land (outside of the downtown core) is located along Highway 99W and SW Tualatin-Sherwood Rd.

Access: The subject site is located on SW Langer Dr. which is classified as a collector street. For reference, Tualatin-Sherwood Rd. is classified as an arterial, and Highway 99W as a principal arterial. Langer Drive, as a collector roadway connecting these two larger arterial streets, supports traffic volumes that would likely be technically sufficient for modest retail businesses at the subject site, but at much lower volumes than the two arterials.

Determining the permissible vehicle access into and out of the site for retail use is beyond the scope of this analysis, but the location would appear to support non-signalized access.

Visibility: In contrast to the large shopping centers to the west and north, which share the site's current RC zone, businesses at the subject site would not be visible from major arterials. The physical layouts of the Sherwood Plaza to the west, and Sherwood Market Center to the north, demonstrate that the tenant businesses and their signage are oriented towards the two arterials, and away from the interior location of the subject site. (Sherwood Plaza is located on Langer Drive which loops around the property – but has unobstructed visibility from the highway, and highway access points to the north and south.)

In fact, the subject site faces the back of both shopping centers, with blank walls, freight access lanes and employee parking facing the site. This configuration will create challenges for future retail at the subject site as this stretch of Langer Drive is not a "double loaded" retail street, with active businesses facing the street from both sides. Any retail located at the subject site would not be part of a cohesive or continuous retail streetscape with the adjacent shopping centers. Further, retail at the subject site could is not capable of a cohesive retail cluster with Sherwood Plaza next door, as this shopping center has its "back turned" to the subject site.

Site configuration: The subject site features a narrow rectangular north/south orientation, with roughly 200 ft. of frontage, but roughly 725 ft. of depth. If developed with retail, this configuration would allow for multiple retail buildings in a north/south row, with parking and access lanes along one side. The site would not allow a shopping center layout fronting the street like the other nearby RC properties.



At an assumed FAR of 0.3, this would allow for roughly 40,000 sq.ft. of retail space. These buildings would have to be relatively narrow in the east/west dimension, limiting the types of businesses that could locate there. Mid-box or big-box stores, including grocery, department, garden, or discount stores would be infeasible. This configuration would be most appropriate for multiple small tenants such as restaurants and small shops. The layout might be akin to a strip retail center, but would be deprived the benefit of orienting the strip of businesses towards the access street for visibility and access.

This configuration would provide very limited visibility for most businesses located in such a shopping center at the subject site. The northmost building, located nearest Langer Drive would be visible to street traffic, while visibility of other buildings would be much more limited. Signage on Langer Drive could identify the businesses in the shopping center, but they would be hampered without actual storefront visibility.

Retail Conclusions: The subject site is not well suited for successful retail commercial. Individual spaces for lease in a strip retail center at this location would likely have difficulty competing for tenants if space is available for lease in the more traditional large shopping centers located nearby (as is currently the case.) Prospective tenants will prefer the shopping center format for visibility, access, and the agglomeration effects of the existing businesses located in those centers.

Due to the site's configuration, the site plan would likely be a type of strip center, but with the strip of businesses oriented perpendicular to the access frontage hampering visibility and auto access. This retail center is likely to have lower visibility and traffic counts to any of the competing retail commercial or general commercial land located along the major arterials.

RESIDENTIAL USE OF THE SUBJECT SITE

The subject site is likely better suited to multi-family residential uses similar to the existing housing complexes located to the east and south of the property. In general, residential uses do not face the same requirements of visibility and access as commercial properties do and can be located in internal neighborhoods and away from major arterial streets.

Access: As a residential use, the site would generate less frequent traffic than a retail use, reducing the traffic burden somewhat on the roughly 200 ft. of frontage on Langer Drive. Impacts to transportation facilities as a result of the potential rezone will be analyzed in a separate report.

Site configuration: The narrow vertical configuration of the site will be better suited to residential use as well. Visibility is not an issue, and residential buildings located to the south on the property will be shielded from traffic noise on Langer Dr. In this way, orientation away from the street of access can actually benefit quality of life for residents.



Neighboring uses: Residential uses at the subject site would have retail shopping centers located to the west and across Langer Drive to the north. As noted, these centers have their back turned towards the subject site, meaning much less active portions of the properties face the site. While active commercial uses can be disruptive to residential use, multi-family residential use such as apartments are often a traditional buffer between lower-density residential zones and commercial uses. The adjacent high-density residential properties demonstrate how these uses can be buffered by setbacks and landscaping from the nearby shopping centers.

Feasibility of mixed-use residential: Residential uses at HDR densities are allowed within the *RC but only* as part of a vertical mixed-use development with active non-residential uses on the full ground floor. These standards are designed to encourage traditional vertical mixed-use buildings of residential over retail, dining, or commercial services as one might see in downtown cores and highly walkable pedestrian-oriented districts.

In the location of subject site, development meeting this requirement will very likely be infeasible. Vertical mixed-use development carries additional costs that make development considerably more expensive on a per-foot basis. These additional cost factors include building elements such as commercial-grade materials, sprinkler and security systems, firewalls, elevators, and additional parking. In addition, commercial and residential uses typically have very different floor-plate layout, adding to challenges in designing and building these structures. The expertise and labor to successfully design and build vertical mixed use carries a premium.

Finally, the ground-floor commercial element of mixed-use at the subject site would face serious challenges to success. The subject site does not present a classic walkable mixed-use environment with no walkthrough foot traffic beyond the on-site residents, and faces the same access and visibility challenges identified above for retail uses.

Residential Conclusions: Multi-family development is market feasible at the subject site as evidenced by the success of these uses in the immediate area. The challenges of visibility and access faced by retail users are not factors for residential uses. Because the nearby shopping centers are oriented away from the subject site, any conflicts with commercial activity will likely be minimal and can be mitigated with the types of buffering often seen at the meeting of HDR zones and commercial zones.

IV. NEED FOR RESIDENTIAL AND RETAIL LAND

The proposed zone change from commercial use to residential use at the subject site will impact the amount of available buildable land for each of these uses in Sherwood. A review of the most recent studies of housing land need and employment land need in the city generally support the proposed reduction in RC land and increase in HDR land based on projected growth and identified need.





HOUSING NEEDS ANALYSIS (ADOPTED 2020)

The most recently adopted Sherwood Housing Needs Analysis (HNA) identified a significant shortage of residential land capacity in all zoning categories from "Very Low Density" to "High Density Residential". The HNA study period was 2019-2039, and it was adopted in 2020. Overall, the analysis found a shortage of buildable land in all residential zones compared to forecasted 20-year demand. In total, the forecasted need exceeded the available land capacity by over 600 housing units.

The HDR zone was found to have land capacity for 253 housing units, vs. a 20-year demand for 398 units. This amounts to a shortfall of land for 145 high-density housing units.¹ (This analysis included the Sherwood City Limits and the Brookman Plan Area within Sherwood's Urban Reserves.)

Some findings from the HNA:

Sherwood has a deficit of land for housing. Sherwood can accommodate about 65% of the forecast for new housing on areas within the city limits and Brookman Area. However, Sherwood has a deficit of land for 608 dwelling units. The largest deficits are in Medium Density Residential-Low (154 dwelling units), Medium Density Residential-High (252 dwelling units), and High Density Residential (145 dwelling units)....

The growth rate of Metro's forecast for household growth (1.1% average annual growth) is considerably lower than the City's historical population growth rate over the last two decades (8% average annual growth)....

Sherwood has a relatively limited supply of land for moderate- and higher-density multifamily housing. ... Sherwood has 41 vacant acres of MDRH land and 17 acres of HDR land. If the City wants more multifamily housing growth in core areas of Sherwood, the City should evaluate whether to make policy changes that either increase the capacity of MDRH and HDR land or designate more land for these uses.

(Sherwood HNA, Pages 41-42)

As noted in the HNA itself, there is reason to believe that the forecast for population and household growth reflected in the HNA might ultimately be low, and demand for additional residential land may be higher than stated in the forecasted years. (The HNA relied on growth forecasts coordinated with Metro, as is required by statute.)

The HNA supports the on-going need for buildable residential land at all densities, including HDR. Some of the remaining land capacity has also been consumed by development in the last few years, following the completion of the HNA study. The HNA recommends that the City consider designating more land in the city core for multi-family housing.

¹ Sherwood Housing Needs Analysis, City of Sherwood and ECONorthwest, 2019. Table 9, pg. 40. Sherwood Zone Change: Retail and Housing Market Analysis



ECONOMIC OPPORTUNITIES ANALYSIS (2021)

The City of Sherwood adopted an Economic Opportunities Analysis (EOA) in late 2021 that forecasted employment growth, the concurrent demand for land in employment zones, and the current buildable inventory of this land.

The EOA assessed growth in major sectors including retail, office, and industrial land users and determined that there was sufficient land supply in the retail commercial category, plus additional future commercial land to be added in the Brookman Planning Area.

The EOA projected low demand for additional retail capacity over the 20-year period, amounting to demand for just 3 additional acres over 20-years, while supply of 7 acres remain within the city limits (not including future commercial lands in Brookman.)² In contrast, the EOA found some likely deficit over 20 years for industrial and office commercial land.

The finding of sufficient retail commercial land reflects the large capacity of the existing RC and GC zones and significant amount of retail in existing shopping centers. It is likely that the capacity of existing or redeveloped shopping centers can serve the existing and growing Sherwood population for some time to come.

Current Retail Market Conditions: The EOA forecasts retail need based on household growth and spending patterns. However, currently there is some remaining capacity in existing retail lands in the form of elevated retail vacancies. Retail properties tracked by CoStar currently show the highest vacancy rate in recent history, with estimated vacancy of 21% in recent quarters (Figure 3).

A large share of this vacancy is found in the 52k square foot Regal Cinema Building, which became vacant in mid-2022. However additional vacant retails space is found in the Sherwood Market Center (5 spaces totally 11,500 s.f.), and the Sherwood Cinema Center (2 spaces totaling 7,500 s.f.). There is vacant space available in other highway-oriented retail centers as well. Retail space available in these shopping centers is likely to outcompete a hypothetical retail development at the subject site due to the challenges of visibility and access discussed, and the benefit of existing retail agglomeration in these existing centers.

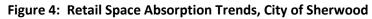
 ² Sherwood Economic Opportunities Analysis, City of Sherwood and ECONorthwest, 2021. Table 19, pg. 70.
 Sherwood Zone Change: Retail and Housing Market Analysis
 9 | P



Figure 3: Retail Vacancy Trends, City of Sherwood



Source: CoStar



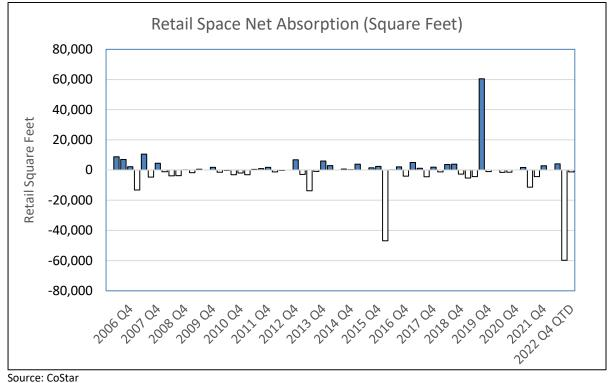




Figure 4 shows trends in the net absorption of retail space in Sherwood over time, as tracked by CoStar. The trends show as many quarters of negative absorption (white columns) as positive absorption (blue columns). Over this period, the total net absorption was negative at -57k s.f. of retail space.

Much of the current net deficit be ascribed to the recent vacancy at the 52k s.f. cinema. However, it also points to the relatively steady state in local retail space needs in Sherwood, without strong sustained periods of positive absorption that would indicate that there is an on-going need for additional retail space development. This trend is supportive of the finding of low and steady growth in retail commercial land need projected in the EOA.

V. CONCLUSIONS

The analysis summarized here supports a zone change at the subject site from a retail commercial zone to a high-density residential zone.

- The subject site's location and configuration present challenges to retail use in terms of visibility and access, as well as effective site planning. Retail uses at this ±3.3 site would be unlikely to form a cohesive retail environment with the existing nearby shopping centers which are oriented away from the subject site.
- Residential uses at the site do not face similar challenges and are likely feasible as evidenced by the existing multi-family development in the adjoining HDR zones to the east and south. Multi-family development is a common transitional use found at the border of residential and commercial areas with proper buffering.
- Vertical mixed-use residential/commercial development is currently allowed in the RC zone at the density of the HDR zone, but this mixed-use building type is highly infeasible in this location do to increased cost of development, and low chances of success for the ground floor uses.
- Recent studies of 20-year land need adopted by the City forecasted a likely shortage of residential land in all zoning categories, including HDR, and recommended a range of strategies to address this shortage, including possible rezoning.
- The study of employment land needs forecasted slow growth in retail space demand in coming years, and a likely surplus of retail commercial zoned land to accommodate it. Recent retail market trends support a finding of relatively steady retail need in Sherwood in recent decades and slow growth in total retail space use. There is currently vacant retail space available in Sherwood's major shopping centers that would likely outcompete retail offered at the subject site with much better visibility and access.

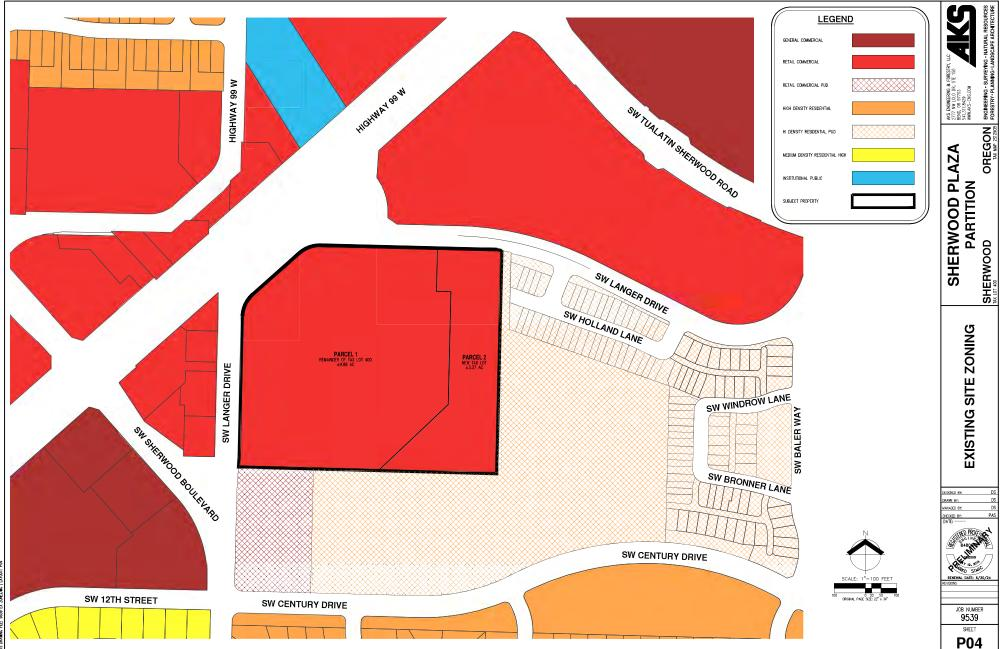


SOURCES

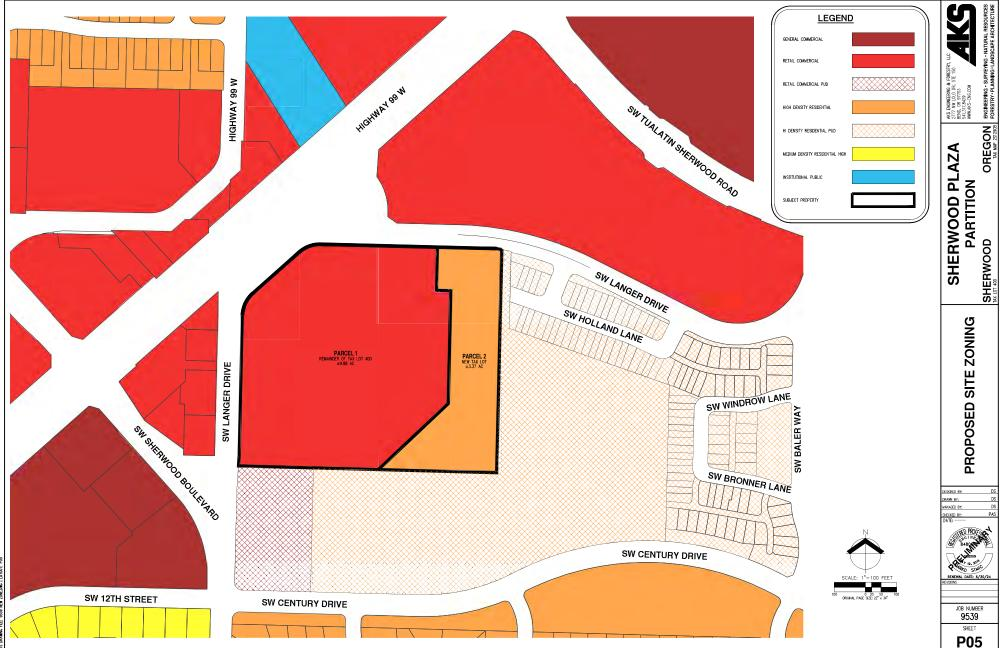
- AKS Engineering
- City of Sherwood Municipal Code
- Commercial Realty Advisors Northwest
- Costar Group
- Google maps
- NAI Elliot
- Real Estate Market Analysis, Third Edition, Deborah L. Brett, Urban Land Institute, 2019.
- *Retail Development*, Fourth Edition, Anita Kramer, Urban Land Institute, 2008.
- Sherwood Economic Opportunities Analysis, City of Sherwood and ECONorthwest, 2021.
- Sherwood Housing Needs Analysis, City of Sherwood and ECONorthwest, 2019.

APPENDIX

Sherwood Plaza Partition: Existing and Proposed Zoning Maps (AKS Engineering)



Ordinance 2023-005, Exhibit 1 May 16, 2023 Page 122 of 239



Ordinance 2023-005, Exhibit 1 May 16, 2023 Page 123 of 239



Exhibit H: Mailing Labels



Date of Production: 12/28/2022

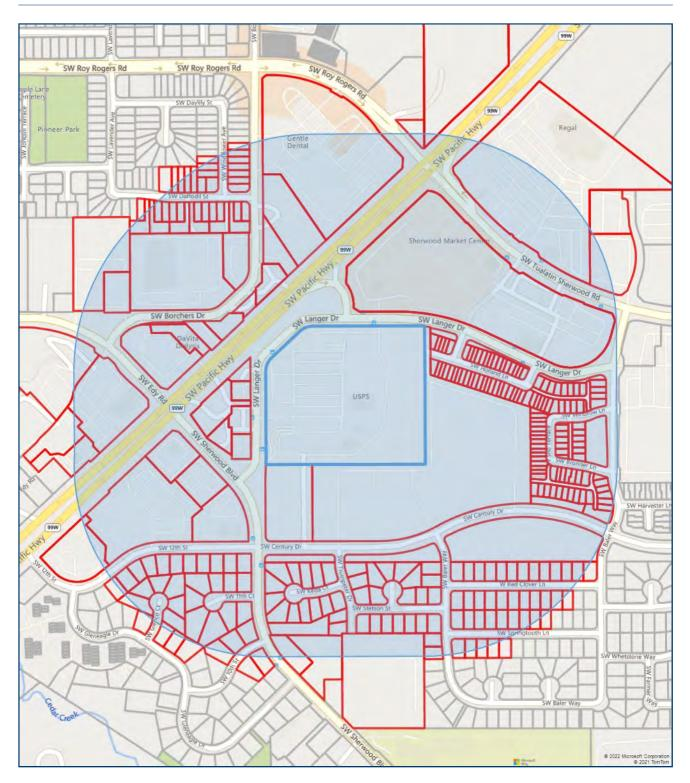
TERMS AND CONDITIONS OF INFORMATION REPORTS

IMPORTANT - READ CAREFULLY : AN INFORMATION REPORT IS NOT AN INSURED PRODUCT OR SERVICE OR A REPRESENTATION OF THE CONDITION OF TITLE TO REAL PROPERTY. IT IS NOT AN ABSTRACT, LEGAL OPINION, OPINION OF TITLE, TITLE INSURANCE COMMITMENT OR PRELIMINARY REPORT, OR ANY FORM OF TITLE INSURANCE OR GUARANTY. THE INFORMATION REPORT IS ISSUED EXCLUSIVELY FOR THE BENEFIT OF THE REQUESTOR, AND MAY NOT BE USED OR RELIED UPON BY ANY OTHER PERSON. THE INFORMATION REPORT MAY NOT BE REPRODUCED IN ANY MANNER WITHOUT FIRST AMERICAN TITLE'S PRIOR WRITTEN CONSENT. FIRST AMERICAN TITLE DOES NOT REPRESENT OR WARRANT THAT THE INFORMATION CONTAINED IN THE INFORMATION REPORT IS COMPLETE OR FREE FROM ERROR, AND THE INFORMATION THEREIN IS PROVIDED WITHOUT ANY WARRANTIES OF ANY KIND. AS-IS. AND WITH ALL FAULTS. AS A MATERIAL PART OF THE CONSIDERATION GIVEN IN EXCHANGE FOR THE ISSUANCE OF AN INFORMATION REPORT. REQUESTOR AGREES THAT FIRST AMERICAN TITLE'S SOLE LIABILITY FOR ANY LOSS OR DAMAGE CAUSED BY AN ERROR OR OMISSION DUE TO INACCURATE INFORMATION OR NEGLIGENCE IN PREPARING THE INFORMATION REPORT SHALL BE LIMITED TO THE GREATOR OF THE FEE CHARGED FOR THE INFORMATION REPORT OR \$15. REQUESTOR ACCEPTS THE INFORMATION REPORT WITH THIS LIMITATION AND AGREES THAT FIRST AMERICAN TITLE WOULD NOT HAVE ISSUED THE INFORMATION REPORT BUT FOR THE LIMITATION OF LIABILITY DESCRIBED ABOVE. FIRST AMERICAN TITLE MAKES NO REPRESENTATION OR WARRANTY AS TO THE LEGALITY OR PROPRIETY OF REQUESTOR'S USE OF THE INFORMATION CONTAINED IN THE INFORMATION REPORT.



1000 ft Buffer

16112 SW Langer Dr, Sherwood, OR 97140 Report Generated: 12/28/2022



The present data and maps are intended for informational purposes only. Some information has been procured from third-party sources and has not been independently verified. Individual parts are owned by their respective copyright owners and not by First American. First American Title Company makes no express or implied warranty respecting the information presented and assumes no

responsibility for errors or omissions.

2S129CC-04700 160859 Sw Red Clover Ln Llc Po Box 568 Lake Oswego, OR 97034

2S130DA-00400 99 & Eddy Llc 30 S Meridian St STE 1100 Indianapolis, IN 46204

2S129CA-05300 Carol & Leo Aguilera 16070 SW Langer Dr Sherwood, OR 97140

2S130AD-08400 Doaa Darraji & Safwan Yaseen 413 NW Evans St Sheridan, OR 97378

2S130AD-05500 Jillian & Michael Amaranthus 20733 SW Windflower Ave Sherwood, OR 97140

2S130DD-04800 Kyle Anderson 16535 SW 11th Ct Sherwood, OR 97140

2S129CA-17200 Arbor Terrace Hoa

2S129CA-17500 Arbor Terrace Hoa

,

2S129CA-17800 Arbor Terrace Hoa

2S129CA-18100 Arbor Terrace Hoa

> Ordinance 2023-005, Exhibit 1 May 16, 2023 Page 127 of 239

2S130DA-01900 3 By 3 Llc Po Box 2148 Milwaukee, WI 53201

2S129CC-04900 Colin & Nina Abbott 16159 SW Baler Way Sherwood, OR 97140

2S130AD-05900 Adriana Aguilar & Eros Minera 20756 SW Windflower Ave Sherwood, OR 97140

2S129B0-00500 Alpsherwood Llc Po Box 80488 Portland, OR 97280

2S129CC-03800 Amber Investments Llc 458 5th St Lake Oswego, OR 97034

2S130AD-04300 Pamela Andrews 16730 SW Daffodil St Sherwood, OR 97140

2S129CA-17300 Arbor Terrace Hoa

2S129CA-17600 Arbor Terrace Hoa

,

2S129CA-17900 Arbor Terrace Hoa

2S129CA-18200 Arbor Terrace Hoa EXHIBIT A, Page 98 of 202 2S130DA-00300

99 & Eddy Llc 30 S Meridian St STE 1100 Indianapolis, IN 46204

2S130AD-03500 Alta & Scott Adams 16606 SW Daffodil St Sherwood, OR 97140

2S130DD-05700 Joann Albrecht Po Box 643 Sherwood, OR 97140

2S129CC-05300 Joseph Alvarez 21546 SW Wallace PI Sherwood, OR 97140

2S129CA-12200 Jay & Stacie Anderson 21363 SW Baler Way Sherwood, OR 97140

2S129CA-17100 Arbor Terrace Hoa

,

,

,

2S129CA-17400 Arbor Terrace Hoa

2S129CA-17700 Arbor Terrace Hoa

2S129CA-18000 Arbor Terrace Hoa

2S129CA-18900 Arbor Terrace Hoa

2S129CA-19000 Arbor Terrace Hoa

2S129CA-08300 Asparro James & Janet Rev Trus 2 Via Optima Santa Fe, NM 87507

2S129CD-00200 Abdelmajid & Jill Badouli 17481 SW Fitch Ct Sherwood, OR 97140

2S130AD-04000 Lori & Martin Becker 15156 SW 107th Ter Portland, OR 97224

2S130DD-04100 Beymer-Dorn Enterprises Llc 8156 SW Woody End St Portland, OR 97224

2S130DD-05100 Beymer-Dorn Enterprises Llc 8156 SW Woody End St Portland, OR 97224

2S130DD-05400 Beymer-Dorn Enterprises Llc 8156 SW Woody End St Portland, OR 97224

2S129CA-02800 Blakeslee Properties Llc Po Box 1450 Sherwood, OR 97140

2S130AD-04600 Borica Gardens Llc 6701 Oakwood Pl Arlington, WA 98223

2S130DD-06000 Bruton Properties Llc 12855 SW 22nd St Beaverton, OR 97008 Ordinance 2023-005, Exhibit 1 May 16, 2023 Page 128 of 239 2S130DD-07300 Erin & Mark Ariza 21574 SW Glenco Ct Sherwood, OR 97140

2S129CA-11300 Asparro James & Janet Rev Trus 2 Via Optima Santa Fe, NM 87507

2S129CC-04400 Emmanuel & Mary Banful 16023 SW Red Clover Ln Sherwood, OR 97140

2S129CA-02900 Corrie Bergin 16089 SW Holland Ln Sherwood, OR 97140

2S130DD-04900 Beymer-Dorn Enterprises Llc 8156 SW Woody End St Portland, OR 97224

2S130DD-05200 Beymer-Dorn Enterprises Llc 8156 SW Woody End St Portland, OR 97224

2S129CB-00300 Big Sunfield Lakes Or Llc & Brookline 25 Brookline Aliso Viejo, CA 92656

2S129CA-07000 Katherine Blakeslee 16022 SW Holland Ln Sherwood, OR 97140

2S129CC-08600 Daniel & David Bradley 13525 SW 21st St Beaverton, OR 97008

2S130AD-05700 Stanley Cage 20700 SW Windflower Ave Sherwood, OR 97140 EXHIBIT A, Page 99 of 202 2S129CA-11600

Arndt Ronald C 2015 Trust 80395 Weiskopf La Quinta, CA 92253

2S130DD-07200 Brian & Rainy Aznoe 17500 SW Seiffert Rd Sherwood, OR 97140

2S130AD-14900 Gregorio & Rosa Barajas 20403 SW Borchers Dr Sherwood, OR 97140

2S129CC-01200 Joseph Berta & Megan Murphy 28000 S Western Ave UNIT 403 San Pedro, CA 90732

2S130DD-05000 Beymer-Dorn Enterprises Llc 8156 SW Woody End St Portland, OR 97224

2S130DD-05300 Beymer-Dorn Enterprises Llc 8156 SW Woody End St Portland, OR 97224

2S129CA-08900 Biskey Holly Rev Trust & Holly M & Brian Po Box 788 Sherwood, OR 97140

2S129CD-01000 Mary & William Bone 15862 SW Red Clover Ln Sherwood, OR 97140

2S129CA-04300 Jordana & Nathan Brumfield 16156 SW Holland Ln Sherwood, OR 97140

2S129CD-01600 Bich Cao 15929 SW Springtooth Ln Sherwood, OR 97140 2S129CD-01300 Nancy Carl 15934 SW Red Clover Ln Sherwood, OR 97140

2S129CA-11200 Jennifer & William Chaffin 15843 SW Century Dr Sherwood, OR 97140

2S130DA-01300 Chevron Usa Inc Po Box 285 Houston, TX 77001

2S129CA-02400 Grant & Lorna Cochran 11053 Bluff Creek Cir Anchorage, AK 99515

2S130DA-00200 Abrams Lloyd 907 Camino Santander Santa Fe, NM 87505

2S129CC-01500 Scott Cunningham 21635 SW Trumpeter Dr Sherwood, OR 97140

2S129CA-08100 Dario Nemecia S Survivors Trus 21240 SW Silo Ter Sherwood, OR 97140

2S130AD-05100 Cindy & John Davis 27545 NE Bell Rd Newberg, OR 97132

2S129CA-02500 Anna Denton 16123 SW Holland Ln Sherwood, OR 97140

2S129CA-04700 Dsm Properties Llc 22047 SW Fisk Ter Sherwood, OR 97140 Ordinance 2023-005, Exhibit 1 May 16, 2023 Page 129 of 239 2S130AD-05600 Felipe Carrillo & Octavia Delgado 20705 SW Windflower Ave Sherwood, OR 97140

2S129CA-08800 Stephen Chao 3075 SW 70th Ave Portland, OR 97225

2S130DA-01400 Chevron Usa Inc Po Box 285 Houston, TX 77001

2S129CA-05600 Amanda & Joshua Congdon 16044 SW Langer Dr Sherwood, OR 97140

2S129CC-00200 Ron Cornwell 16359 SW Keda Ct Sherwood, OR 97140

2S130AD-03100 Dahn Grover C & Kayce A Rev Li Po Box 666 Dubois, WY 82513

2S129CA-02300 Joseph Davenport 16141 SW Holland Ln Sherwood, OR 97140

2S129CC-01800 Jennifer Day 16220 SW Stetson St Sherwood, OR 97140

2S129CA-01600 Helen E Cain Living Trust 16195 SW Holland Ln Sherwood, OR 97140

2S129CC-01400 Christopher Mcbane 21607 SW Trumpeter Dr Sherwood, OR 97140 EXHIBIT A, Page 100 of 202 2S129CC-02000

Diane Cavaness 16172 SW Stetson St Sherwood, OR 97140

2S130DA-01200 Chevron Usa Inc Po Box 285 Houston, TX 77001

2S129CA-08400 Manikandan & Muthuvalli Chockalingam 751 W Aloe PI Chandler, AZ 85248

2S130DA-00100 Abrams Lloyd 907 Camino Santander Santa Fe, NM 87505

2S130AD-06000 Vito Cortese 15575 SW Nora Rd Beaverton, OR 97007

2S129CA-05000 Jonathan & Adrienne Dale 16096 SW Holland Ln Sherwood, OR 97140

2S129CC-00500 Deborah & Keith Davis 16443 SW Keda Ct Sherwood, OR 97140

2S129CA-11400 Pamela & Thomas Demonbrun 11026 SW Gram St Tualatin, OR 97062

2S129CC-01100 Charyl & Michael Dowdell 16370 SW Keda Ct Sherwood, OR 97140

2S130DA-00600 Dva Medical Llc 3130 NE Alameda Ter Portland, OR 97212 2S129CC-05200 Nathan Eberle 1330 SW 3rd Ave APT 807 Portland, OR 97201

2S129B0-00501 Enserv Llc 20945 SW Pacific Hwy Sherwood, OR 97140

2S129CA-10700 John & Linda Ezell 15804 SW Bronner Ln Sherwood, OR 97140

2S129CC-03400 Corey Fillner & Cory Capko 16038 SW Springtooth Ln Sherwood, OR 97140

2S129CA-09400 Jacob & Jessica Foust 21283 SW Silo Ter Sherwood, OR 97140

2S130AD-03700 Alissa Gaebe & Shirley Weber-Gaebe 16638 SW Daffodil St Sherwood, OR 97140

2S129CA-02000 Lisa Gaur 16163 SW Holland Ln Sherwood, OR 97140

2S130DA-01600 Double K Ventures Inc & Golden Arch Lp 8255 SW Hunziker Rd STE 101 Portland, OR 97223

2S129CC-03300 Gorman Louise R Liv Trust 16060 SW Springtooth Ln Sherwood, OR 97140

2S130DD-05900 Barbanas & Katie Grant 16710 SW 12th St Sherwood, OR 97140 Ordinance 2023-005, Exhibit 1 May 16, 2023 Page 130 of 239 2S130DD-07500 Richard & Sydney Edie 16667 SW Gleneagle Dr Sherwood, OR 97140

2S129CA-11700 Allison Erdman 15803 SW Century Dr Sherwood, OR 97140

2S129CC-03500 Bruce & Nicole Fabian 16016 SW Springtooth Ln Sherwood, OR 97140

2S129CC-06000 Bryan & Janine Fischer 21500 SW Trumpeter Dr Sherwood, OR 97140

2S130DA-02000 Kwan Oregon Llc Po Box 3637 Salem, OR 97302

2S129CA-09500 Jason & Amber Gardner 16227 SW 1st St Sherwood, OR 97140

2S130DD-03000 Gary Gibbons 16526 SW 10th St Sherwood, OR 97140

2S129CA-06800 Bo Gong 16003 SW Windrow Ln Sherwood, OR 97140

2S129CA-06200 Deborah Goto & Bryce Tani 21169 SW Baler Way Sherwood, OR 97140

2S129CA-02200 Jonathan Green & Carolyn Rash 16149 SW Holland Ln Sherwood, OR 97140 EXHIBIT A, Page 101 of 202

2S129CA-05100 Melissa & Zachariah Emmons 16084 SW Holland Ln Sherwood, OR 97140

2S129CA-03800 Ralph Eschenbach 20 Oakhill Dr Woodside, CA 94062

2S129CC-05700 Timothy Fallon 16243 SW Stetson St Sherwood, OR 97140

2S130DD-07100 Michael & Krystle Flagler 21538 SW Glenco Ct Sherwood, OR 97140

2S130AD-03600 Jennifer & Maria Bernal 16622 SW Daffodil St Sherwood, OR 97140

2S129CA-03500 Ryan Garry 16228 SW Holland Ln Sherwood, OR 97140

2S130DA-01700 Glpj Llc 59759 W Kappler Rd Saint Helens, OR 97051

2S129CA-06100 Juan Gonzalez 21157 SW Baler Way Sherwood, OR 97140

2S129CC-02400 Kevin & Michelle Grainey 16109 SW Baler Way Sherwood, OR 97140

2S129CC-05500 David & Michele Green 21519 SW Wallace PI Sherwood, OR 97140 2S130DA-01800 Green Tin Roof Llc Po Box 760 Yamhill, OR 97148

2S129CA-10100 Veronica Beasley-Grove & John Grove 416 W Athens Ave Clovis, CA 93611

2S129CC-05400 Brian Hagen Po Box 654 Sherwood, OR 97140

2S130DD-04000 Erin & Kirsten Hall 16645 SW Gleneagle Dr Sherwood, OR 97140

2S130DD-03700 Brenda & Glenn Hansen 2525 NE 35th Pl Portland, OR 97212

2S129CD-00700 Havel Nelson & Lorita Rev Liv 15819 SW Red Clover Ln Sherwood, OR 97140

2S129CA-03400 Erna & Thomas Hibbitts 16234 SW Holland Ln Sherwood, OR 97140

2S129CA-05800 Jonathan & Susan Holzer 15988 SW Langer Dr Sherwood, OR 97140

2S130AD-15000 Carla & Timothy Hubbard 20055 SW Pacific Hwy STE 210 Sherwood, OR 97140

2S129CA-07600 Marc & Emily James 4691 Chelsea Ln Lake Oswego, OR 97035 Ordinance 2023-005, Exhibit 1 May 16, 2023 Page 131 of 239 2S129CA-09700 Jenifer & Martin Groshong 21309 SW Silo Ter Sherwood, OR 97140

2S129CA-03700 H & H Property Group Llc 7070 SW Nyberg St STE B Tualatin, OR 97062

2S129CC-04800 Marta & Terrence Haimoto 16175 SW Baler Way Sherwood, OR 97140

2S129CA-04000 Robert Halstead 16182 S Wholland Ln Sherwood, OR 97140

2S129CA-10200 Sarah Harnitchek 15844 SW Bronner Ln Sherwood, OR 97140

2S129CD-00600 Hebert Roy & Linda Rev Trust 15843 SW Red Clover Ln Sherwood, OR 97140

2S129CD-00500 Joseph & Marie Higel 15867 SW Red Clover Ln Sherwood, OR 97140

2S129CA-10000 Leslie & Roger Hovey 21337 SW Silo Ter Sherwood, OR 97140

2S130AD-04700 Nicholas & Tracy Hughes 16786 SW Daffodil St Sherwood, OR 97140

2S130AD-04200 Howard Jarvis 9303 SW 55th Ave Portland, OR 97219 EXHIBIT A, Page 102 of 202 2S130AD-08700

Michael Gross 20660 SW Windflower Ave Sherwood, OR 97140

2S129CA-05900 Jeong & Paul Haas 22198 SW Fisk Ter Sherwood, OR 97140

2S129CA-07500 Hala Properties Llc 1516 Nehoa St APT 7 Honolulu, HI 96822

2S129CA-05400 Dustin Hansen & Joeciey Valero-Hansen 16062 SW Langer Dr Sherwood, OR 97140

2S129CD-00100 Jaelynn Harris 15963 SW Red Clover Ln Sherwood, OR 97140

2S130AD-03800 Marleina Heim 16656 SW Daffodil St Sherwood, OR 97140

2S129CA-01300 Joshua & Michelle Holland 16245 SW Holland Ln Sherwood, OR 97140

2S129CA-03100 Katrina Howell 16260 SW Holland Ln Sherwood, OR 97140

2S130AD-11100 loqua Properties Llc 1220 Skyland Dr Lake Oswego, OR 97034

2S129CA-11000 Kira Jedan & Kevin Larkin 15869 SW Century Dr Sherwood, OR 97140 2S129CA-06600 La Jeffers 15985 SW Windrow Ln Sherwood, OR 97140

2S129CC-01000 Juan & Rachel Jimenez 16392 SW Keda Ct Sherwood, OR 97140

2S130DD-04700 Johnson Raelene F Liv Trust 16557 SW 11th Ct Sherwood, OR 97140

2S129CA-09900 Rachel Keller 21329 SW Silo Ter Sherwood, OR 97140

2S129CA-08000 Deryk & Heather Kernan 21247 SW Baler Way Sherwood, OR 97140

2S130AD-04100 Belinda Kjensrud 16702 SW Daffodil St Sherwood, OR 97140

2S129CA-06300 Gowtham Krishnamoorthy 21181 SW Baler Way Sherwood, OR 97140

2S129CD-00300 Charles & Janice Ladwig 15915 SW Red Clover Ln Sherwood, OR 97140

2S129CA-11800 Langer Baler Llc 15585 SW Tualatin Sherwood Rd Sherwood, OR 97140

2S129CA-07300 Maria & William Leathers 16052 SW Holland Ln Sherwood, OR 97140 Ordinance 2023-005, Exhibit 1 May 16, 2023 Page 132 of 239 2S129CC-01600 Colleen & Joel Jeffrey 16276 SW Stetson St Sherwood, OR 97140

2S129B0-01500 Jmcm Morse Sherwood Llc 10515 SW Allen Blvd Beaverton, OR 97005

2S130DD-04200 Derenda & Jack Kashdin 16540 SW 11th Ct Sherwood, OR 97140

2S129CD-01200 Jeffery & Lisa Keller 2215 SE Grant St Portland, OR 97214

2S129CA-10600 Patricia & Todd Kimble 15812 SW Bronner Ln Sherwood, OR 97140

2S129CA-04600 Laura Klaassen 16130 SW Holland Ln Sherwood, OR 97140

2S129CC-06800 Kwds Llc Po Box 145 Wilsonville, OR 97070

2S129CC-04600 Abygale & Denis Lagasca 16067 SW Red Clover Ln Sherwood, OR 97140

2S130DD-05500 Larson Patrick & Joann Liv Tru 34801 SW South Ranch Rd Newberg, OR 97132

2S130AD-04400 Donald & Janet Lee 16744 SW Daffodil St Sherwood, OR 97140 EXHIBIT A, Page 103 of 202 2S129CA-05500

Sarah Jernstedt 16050 SW Langer Dr Sherwood, OR 97140

2S129CA-10300 Kristopher Johansson 15836 SW Bronner Ln Sherwood, OR 97140

2S130AD-15200 Cody & Cortney Kaveh 16631 SW Daffodil St Sherwood, OR 97140

2S129CA-03600 Susan Kelly 2550 Kensington Ct West Linn, OR 97068

2S130DD-03600 Gene & Josette King 16521 SW 10th St Sherwood, OR 97140

2S129CC-01300 David Kobzina & Blake Latimer 16326 SW Keda Ct Sherwood, OR 97140

2S130DD-05600 Donald & Karen Lachman 35301 SW Geer Rd Newberg, OR 97132

2S130DA-02300 Lake Bowman Mhp Llc Po Box 264 Fox Island, WA 98333

2S129CA-01400 Janet Lasher 16233 SW Holland Ln Sherwood, OR 97140

2S129CC-03900 Mathew & Raina Leech 16087 SW Springtooth Ln Sherwood, OR 97140 2S129CD-01100 Andrew & Signe Lennox 15886 SW Red Clover Ln Sherwood, OR 97140

2S129CC-00400 Sung Lim & Tina Kang-Lim 17970 SW Inkster Dr Sherwood, OR 97140

2S129CA-06700 Courtney Lord & Armando Valenzuela 15991 SW Windrow Ln Sherwood, OR 97140

2S129CA-01900 Sabrina Mack & Daniel Pelletier 16169 SW Holland Ln Sherwood, OR 97140

2S129CA-06000 Christine & Dean Martin 15970 SW Langer Dr Sherwood, OR 97140

2S129CC-05900 Teresa Guerra & Allison Meadows 21552 SW Trumpeter Dr Sherwood, OR 97140

2S130DD-03500 Dana Minor 16535 SW 10th St Sherwood, OR 97140

2S130DD-06700 Josiah & Lori Mortier 21585 SW Glenco Ct Sherwood, OR 97140

2S130DD-07000 Brenda Mutch & Mutch Gordon Jr 21511 SW Glenco Ct Sherwood, OR 97140

2S130DD-06800 Jahari Neil 21569 SW Glenco Ct Sherwood, OR 97140 Ordinance 2023-005, Exhibit 1 May 16, 2023 Page 133 of 239 2S129CA-06500 Leusing Kevin A & Marina 2017 15977 SW Windrow Ln Sherwood, OR 97140

2S129CA-04100 Lin Jo Properties Llc Po Box 576 Condon, OR 97823

2S129B0-01400 Ls Propdrop Llc Po Box 5350 Bend, OR 97708

2S129CD-01700 Marsha Mangels & Keith Schuman 15907 SW Springtooth Ln Sherwood, OR 97140

2S129CA-10800 Paul Matis 11375 SW Capitol Hwy Portland, OR 97219

2S129CA-07100 Richard & Freddie Messenger 16028 SW Holland Ln Sherwood, OR 97140

2S129CA-04200 Haydar Mnaseeri & Tibah Tekreeti 16168 SW Holland Ln Sherwood, OR 97140

2S129CC-05600 James & Janet Moua 21541 SW Wallace PI Sherwood, OR 97140

2S130DD-04300 Elizabeth & Hilton Myers Po Box 698 Sherwood, OR 97140

2S129CA-10500 Claudia New 15820 SW Bronner Ln Sherwood, OR 97140 EXHIBIT A, Page 104 of 202

2S129CC-00600 Bradley Lien 16471 SW Keda Ct Sherwood, OR 97140

2S129CC-04200 Jeffrey & Jennifer Lindgren 16040 SW Red Clover Ln Sherwood, OR 97140

2S129CA-01200 Michele Machiels & Matthew Nurse 16251 SW Holland Ln Sherwood, OR 97140

2S129CA-11100 Nicole Houston & Joel Manley 15861 SW Century Dr Sherwood, OR 97140

2S129CA-05200 Shaun Mcaravey 18154 SW Huckleberry Ct Sherwood, OR 97140

2S129CC-00300 William Milligan 16387 SW Keda Ct Sherwood, OR 97140

2S129CA-04900 David Moorehead 16104 SW Holland Ln Sherwood, OR 97140

2S130AD-04500 David & Victoria Murar 15100 SW Ivy Glenn Ct Beaverton, OR 97007

2S129CB-00200 Ventas Altus & Nationwide Health Po Box 71970 Phoenix, AZ 85050

2S130DA-01500 Ngoc Nguyen & Ngoc Vu 1345 SW 19th Dr Gresham, OR 97080 2S130DA-02400 New World Investment & Nwi Or3 Llc 8705 SW Nimbus Ave STE 260 Beaverton, OR 97008

2S129CC-08900 Felipe & Lisa Olvera 15980 SW Red Clover Ln Sherwood, OR 97140

2S129CA-03300 Donna Pace 16246 SW Holland Ln Sherwood, OR 97140

2S129CC-04300 Brenda & Douglas Pedersen 16018 SW Red Clover Ln Sherwood, OR 97140

2S129B0-00400 Portland General Electric Co 121 SW Salmon St Portland, OR 97204

2S130AD-08600 Marko Puljic & Gaynell Fuchs 20672 SW Windflower Ave Sherwood, OR 97140

2S129BC-00100 Washington County 1400 SW Walnut St Hillsboro, OR 97123

2S129CA-12100 Douglas Rice 17820 SW 111th Ave Tualatin, OR 97062

2S129CA-07400 Sharon Roberson 16060 SW Holland Ln Sherwood, OR 97140

2S130AD-15100 Amanda & Adrian Lopez 16633 SW Daffodil St Sherwood, OR 97140 Ordinance 2023-005, Exhibit 1 May 16, 2023 Page 134 of 239 2S129CA-10400 Jennifer & Timothy Olson 17240 SW Villa Rd Sherwood, OR 97140

2S129CC-00100 Michael Oneil 16331 SW Keda Ct Sherwood, OR 97140

2S129CD-01400 Joe Parker 15958 SW Red Clover Ln Sherwood, OR 97140

2S129CC-08800 Stacie & Thomas Pedginski 15985 SW Red Clover Ln Sherwood, OR 97140

2S129CA-08200 Preecha Promprabtuk 21232 SW Silo Ter Sherwood, OR 97140

2S130AD-03200 Ranjan Manish & Juhi Singh Rev 16540 SW Daffodil St Sherwood, OR 97140

2S129CC-09100 Retzlaff Greg Living Trust & Retzlaff 4801 Heritage Ln Lake Oswego, OR 97035

2S130AD-10900 Aaron Riutzel & Ashley Ward 16675 SW Daffodil St Sherwood, OR 97140

2S130AD-14800 Roda Llc 20407 SW Borchers Dr Sherwood, OR 97140

2S129CA-08500 Joel & Rosemary Rubinstein 21206 SW Silo Ter Sherwood, OR 97140 EXHIBIT A, Page 105 of 202

2S129CA-11500 Jennifer & Timothy Olson 17240 SW Villa Rd Sherwood, OR 97140

2S130AD-08500 Raquel Orona 20684 SW Windflower Ave Sherwood, OR 97140

2S129CA-09800 Payne Jean C Rev Liv Trust & Payne John 21317 SW Silo Ter Sherwood, OR 97140

2S129CA-03900 Jeffrey Pfeifer 16194 SW Holland Ln Sherwood, OR 97140

2S130DA-00700 Providence Health & Services-O 800 5th Ave # 1200 Seattle, WA 98104

2S129CA-07200 Alan Ransom 16040 SW Holland Ln Sherwood, OR 97140

2S129B0-00600 Rhino Holdings Sherwood Llc 2200 Paseo Verde Pkwy STE 260 Henderson, NV 89052

2S129CA-01100 Kristin Roberts 16259 SW Holland Ln Sherwood, OR 97140

2S129CC-04000 Savannah Bettis & Brandon Rotap 16084 SW Red Clover Ln Sherwood, OR 97140

2S129CC-02100 Christina & Michael Russell 16150 SW Stetson St Sherwood, OR 97140 2S129CC-09200 Dana Ryan 15975 SW Springtooth Ln Sherwood, OR 97140

2S130DD-07400 Sattler Mary I Rev Liv Trust 21592 SW Glenco Ct Sherwood, OR 97140

2S130DD-04500 Molly Mcgee & Matthew Schindler 16593 SW 11th Ct Sherwood, OR 97140

2S129CA-11900 Juan Serrano Jr 21327 SW Baler Way Sherwood, OR 97140

2S129CA-18800 Sherwood City Of 22560 SW Pine St Sherwood, OR 97140

2S129CC-06200 Sherwood City Of 22560 SW Pine St Sherwood, OR 97140

2S130DA-00800 Sherwood Senior Living Llc 10305 SW Park Way STE 204 Portland, OR 97225

2S129CC-03700 Amy & Brian Silverman 18334 NE 103rd Ct Redmond, WA 98052

2S130AD-03300 Carl & Bernice Carl 1635 SE Grand Ave Portland, OR 97214

2S129CC-01700 Lorena Stevens 16248 SW Stetson St Sherwood, OR 97140 Ordinance 2023-005, Exhibit 1 May 16, 2023 Page 135 of 239 2S129CC-05100 Saja Majeed & Ali Salman 16157 SW Stetson St Sherwood, OR 97140

2S129CC-03600 Melody & Paul Savage 16021 SW Springtooth Ln Sherwood, OR 97140

2S130AD-03400 Barbara & Theodor Schricker 1533 Hilton Ct San Jose, CA 95130

2S130AD-11000 Matthew & Victoria Shaylor 16699 SW Daffodil St Sherwood, OR 97140

2S129CB-00100 Sherwood City Of 22560 SW Pine St Sherwood, OR 97140

2S130AD-11300 Sherwood City Of 22560 SW Pine St Sherwood, OR 97140

2S129CA-09100 Doreen Shine 21257 SW Silo Ter Sherwood, OR 97140

2S130AD-10800 Tamara Simpson 16677 SW Daffodil St Sherwood, OR 97140

2S129CC-09300 Springtooth Llc 1447 Lake Front Rd Lake Oswego, OR 97034

2S129CC-04100 Stevens Ken & Peggy Trust 13680 SW Morgan Rd Sherwood, OR 97140 EXHIBIT A, Page 106 of 202

2S129CA-07800 Preston Sarono Hodges & Cari Lrvine 21233 SW Baler Way Sherwood, OR 97140

2S129B0-00200 Barbara & Eric Anderson 18007 SW Belton Rd Sherwood, OR 97140

2S129CC-09000 Timothy & Christine Scott 16002 SW Red Clover Ln Sherwood, OR 97140

2S129CA-00100 Sherwood City Of 22560 SW Pine St Sherwood, OR 97140

2S129CC-06100 Sherwood City Of 22560 SW Pine St Sherwood, OR 97140

2S130AD-11400 Sherwood City Of 22560 SW Pine St Sherwood, OR 97140

2S129CA-04400 Abryl Amaro & Otis Shinn Iii 16150 SW Holland Ln Sherwood, OR 97140

2S129CB-00400 Portland Fixture Limited Partn 15350 SW Sequoia Pkwy STE 140 Portland, OR 97224

2S129CA-07900 Dorine & Steven Stanage Po Box 3147 Newberg, OR 97132

2S130AD-03900 Stevens Ken & Peggy Trust 13680 SW Morgan Rd Sherwood, OR 97140 2S129CC-06600 Stewart Terrace Apartments Llc Po Box 5668 Portland, OR 97228

2S129CC-05000 Clay Studtman 16135 SW Stetson St Sherwood, OR 97140

2S129B0-01100 Tacke Llc & Laf Llc 901 NE Glisan St # 200 Portland, OR 97232

2S129CA-04500 Sarah & William Tauber 16142 SW Holland Ln Sherwood, OR 97140

2S129CA-07700 Jenny Thrasher 21227 SW Baler Way Sherwood, OR 97140

2S129CC-04500 Michele & Michelob Tran 16045 SW Red Clover Ln Sherwood, OR 97140

2S129CC-01900 Christopher & Erin Tull 16194 SW Stetson St Sherwood, OR 97140

2S129CD-00400 Ricky A & Tamara L Vauble Trs & Vauble 15891 SW Red Clover Ln Sherwood, OR 97140

2S129CA-10900 Cheryll Vito 15877 SW Century Dr Sherwood, OR 97140

2S129BC-00400 By Walter Ratzlaf & Washington County 1400 SW Walnut St # 18 Hillsboro, OR 97123 Ordinance 2023-005, Exhibit 1 May 16, 2023 Page 136 of 239 2S130DD-04400 Fenna Straatman 16584 SW 11th Ct Sherwood, OR 97140

2S129CA-06400 Sean Sullivan 21193 SW Baler Way Sherwood, OR 97140

2S129CA-08700 Benny J Talmich And Teresa E T & Benny 21223 SW Silo Ter Sherwood, OR 97140

2S129CC-00800 Henri Tavera 16448 SW Keda Ct Sherwood, OR 97140

2S129CA-01700 Heather Thweatt 16189 SW Holland Ln Sherwood, OR 97140

2S129CA-01500 Keith Halasy & Erin Tripp 16227 SW Holland Ln Sherwood, OR 97140

2S129CA-08600 Matthew Ulmer 21217 SW Silo Ter Sherwood, OR 97140

2S129CA-09200 Stephen Verotsky 21269 SW Silo Ter Sherwood, OR 97140

2S130DD-05800 Candice & Jacob Waibel 1057 SW View Crest Dr Dundee, OR 97115

2S129CA-01800 Kimberly Weatherman 16181 SW Holland Ln Sherwood, OR 97140 EXHIBIT A, Page 107 of 202

2S129CC-05800 Kady Strode 16271 SW Stetson St Sherwood, OR 97140

2S129CC-00700 Katrin & Sergey Svinsitskiy 16476 SW Keda Ct Sherwood, OR 97140

2S129CA-12000 Linh Huynh & Randal Tang 21339 SW Baler Way Sherwood, OR 97140

2S129CC-02300 Laurie & Scott Thiel 21875 SW Elwert Rd Sherwood, OR 97140

2S130DA-00500 Berke Paw Group Apc & Topper Properties 22287 Mulholland Hwy # 550 Calabasas, CA 91302

2S129CA-09300 Cynthia Trumpower 21275 SW Silo Ter Sherwood, OR 97140

2S129CC-00900 Christopher Vanetten 16420 SW Keda Ct Sherwood, OR 97140

2S129CA-09600 Mark & Vito Villanueva 21297 SW Silo Ter Sherwood, OR 97140

2S129CC-02200 Glen & Janice Warner 15985 SW Oriole Ct Sherwood, OR 97140

2S129CA-02100 Eric Weigel 16155 SW Holland Ln Sherwood, OR 97140 2S129CA-03200 Susan Welde 10819 Braddock Dr Culver City, CA 90230

2S129CA-05700 Nina Soepriyadi & Jon Wickersheim 15996 SW Langer Dr Sherwood, OR 97140

2S129CC-03200 Hugh Lynn & Christine Lynn Wil 16082 SW Springtooth Ln Sherwood, OR 97140

2S130DA-01100 Wk Belden Investments Llc 16385 SW Langer Dr Sherwood, OR 97140

2S130DD-04600 Colin & Linda Woodbury 16579 SW 11th Ct Sherwood, OR 97140

2S129CA-06900 Jingru Sun & Jiaqi Yu 16015 SW Windrow Ln Sherwood, OR 97140

2S130DA-01400 Chevron Usa Inc Po Box 285 Houston, TX 77001

2S129BC-00100 Safeway Store #1800 Po Box 800729 Dallas, TX 75380

2S129B0-00600 Rhino Holdings Sherwood Llc 2200 Paseo Verde Pkwy STE 260 Henderson, NV 89052

2S129B0-01100 Tacke Llc & Laf Llc 901 NE Glisan St # 200 Portland, OR 97232 Ordinance 2023-005, Exhibit 1 May 16, 2023 Page 137 of 239 2S129CC-06500 West Coast Home Solutions Llc 25030 SW Parkway Ave STE 110 Wilsonville, OR 97070

2S129CA-02700 Aida Wijaya 16103 SW Holland Ln Sherwood, OR 97140

2S129CC-08700 Darren & Jamie Wilmarth 16007 SW Red Clover Ln Sherwood, OR 97140

2S129CA-09000 Lance Wong 21249 SW Silo Ter Sherwood, OR 97140

2S129CD-01500 Janet & John Woods 15951 SW Springtooth Ln Sherwood, OR 97140

2S129CA-03000 Zobrist Robert J & Shauna L Fa 69501 Lasso Sisters, OR 97759

2S129B0-00501 Enserv Llc 20945 SW Pacific Hwy Sherwood, OR 97140

2S129B0-00600 Rhino Holdings Sherwood Llc 2200 Paseo Verde Pkwy STE 260 Henderson, NV 89052

2S129B0-00200 Barbara & Eric Anderson 18007 SW Belton Rd Sherwood, OR 97140 EXHIBIT A, Page 108 of 202

2S130AD-05800 Frances White 20728 SW Windflower Ave Sherwood, OR 97140

2S130DD-06900 Becki & Colin Wildschut 21533 SW Glenco Ct Sherwood, OR 97140

2S130DA-01000 Wk Belden Investments Llc 16385 SW Langer Dr Sherwood, OR 97140

2S129CA-02600 Chee Woo & Hsiao Wu 23921 SW Red Fern Dr Sherwood, OR 97140

2S129CA-04800 David Brugato & Audrey Wright 16116 SW Holland Ln Sherwood, OR 97140

2S130DA-01200 Chevron Usa Inc Po Box 285 Houston, TX 77001

2S130DA-01800 Green Tin Roof Llc Po Box 760 Yamhill, OR 97148

2S129B0-00600 Rhino Holdings Sherwood Llc 2200 Paseo Verde Pkwy STE 260 Henderson, NV 89052

2S129B0-00200 Barbara & Eric Anderson 18007 SW Belton Rd Sherwood, OR 97140



Exhibit I: Pre-Application Conference Notes



Home of the Tualatin River National Wildlife Refuge

Pre-Application Conference Notes File # PAC 2022-007 Sherwood Plaza Apartments Meeting Date – September 29, 2022 Staff Contact – Joy Chang <u>changi@sherwoodoregon.gov</u> 503-625-4214

The pre-application conference and notes cannot cover all code requirements and aspects that apply to the proposal. Failure of staff to provide information required by the code does not constitute a waiver of the applicable standards or requirements. It is recommended that a prospective applicant obtain and read the Zoning and Community Development Code and/or ask any questions of City staff relative to code requirements prior to submitting an application.

TYPE V PLAN MAP AMENDMENT, TYPE IV SITE PLAN REVIEW, TYPE II MINOR LAND PARTITION

PROJECT SUMMARY

Proposed Project Name:	Sherwood Plaza Apartments	
Proposal Description:	The applicant is proposing ± 80 multi-family units within four (4) separate buildings, two trash enclosures, enclosed bicycle parking, shared complex amenities (i.e. pool, hot tub, community building), landscaping, parking, and a and a cohesive circulation system with vehicular access planned on the east property line (from the adjacent private driveway with public access easements). The site is ± 13.2 acres in size that includes the Sherwood Plaza shopping mall and associated commercial entities. The ± 3.3 -acre east side of the property is currently vacant and envisioned for a zone change to High Density Residential (HDR) to site a multi-family complex and new improvements. The east side of the property is planned to remain unchanged and possibly partitioned from this project. The site address is 16310 SW Langer Drive.	
	There are no known wetlands, floodplain, or other sensitive habitat on the site.	
Applicant/Owner:	Six Corners, LLC 121 SW Morrison Road, Suite 600 Portland OR 97204	
Applicant's Consultant	Marie Holladay, AKS Engineering & Forestry, LLC 503-563-6151 or HolladayM@aks-eng.com	
Site Address:	16310 SW Langer Drive	

Tax Lot ID:2S129CB00400Land Use Designation:Retail Commercial (RC)Proposed Land Use Designation:High Density Residential (HDR)

APPLICATION TYPE, TIMELINE & FEES

Full details on application type, noticing, and public hearing procedures listed under 16.72

Application Type and Hearing Authority

- Type V Plan Map Amendment
- Type IV Site Plan Review
- Type II Land Partition

The Type V Hearing Authority is the City Council and the Appeal Authority is Land Use Board of Appeals (LUBA).

The Type IV Hearing Authority is the Planning Commission and the Appeal Authority is the City Council.

Type II Hearing Authority is the Community Development Director and the Appeal Authority is the Planning Commission.

Estimated Approval Timeline

- 30-day completeness review
- 30-45 days for public hearing after application is deemed complete
- 14-day appeal period for all land use decisions

Land Use Fees

Fees as of July 1, 2022. Please confirm fees with staff prior to submittal as fee schedule is revised annually. Engineering plan review, building permit, and SDC fees separate.

•	Type V Plan Map Amendment	\$5,978.61
٠	Type IV Site Plan	\$6,980.00
	 Additional \$102 for every 10,000 SF or 	
	portion thereof over the first 15,000 SF	
٠	Type II Land Partition	\$2,186.22
•	Publication and Distribution of Type III-V Notice	\$ 466.00
٠	Publication and Distribution of Type II Notice	\$ 284.00
	 If processing separately 	
٠	Final Site Plan Review	\$ 727.40
	 After Preliminary Site Plan Approval 	

APPLICATION SUBMITTAL REQUIREMENTS

See attached form Land Use Application and Site Plan Review Checklist. Please note a Neighborhood Meeting is required prior to submitting a Type III application. A Neighborhood Meeting checklist is also attached. The land use narrative should describe how the proposal complies with applicable sections of development code. Four (4) *full and reduced size paper copies and one electronic copy is required for completeness review. The full number of paper copies and one updated electronic copy will be required after the application is deemed complete.*

SUMMARY OF APPLICABLE CODE CRITERIA (SZCDC Title 16)

Division II LAND USE AND DEVELOPMENT		Division VI PUBLIC INFRASTRUCTURE	
Chapter 16.12 - RESIDENTIAL LAND USE DISTRICTS	x	Chapter 16.104 - GENERAL PROVISIONS	
Chapter 16.22 - COMMERCIAL LAND USE DISTRICTS		Chapter 16.106 - TRANSPORTATION FACILITIES	x
Chapter 16.31 - INDUSTRIAL LAND USE DISTRICTS		Chapter 16.108 - IMPROVEMENT PLAN REVIEW	x
Chapter 16.36 - INSTITUTIONAL AND PUBLIC (IP) LAND USE		Chapter 16.110 - SANITARY SEWERS	х
DISTRICT			
Chapter 16.38 - SPECIAL USES		Chapter 16.112 - WATER SUPPLY	Х
Chapter 16.40 - PLANNED UNIT DEVELOPMENT (PUD)		Chapter 16.114 - STORM WATER	Х
Chapter 16.42 - HOME OCCUPATIONS		Chapter 16.116 - FIRE PROTECTION	Х
Chapter 16.44 - TOWNHOMES		Chapter 16.118 - PUBLIC AND PRIVATE UTILITIES	Х
Chapter 16.46 - MANUFACTURED HOMES			
Chapter 16.48 - NON-CONFORMING USES		Division VII LAND DIVISIONS, SUBDIVISIONS, PARTITIONS,	
		LOT LINE ADJUSTMENTS AND MODIFICATIONS	
Chapter 16.50 - ACCESSORY STRUCTURES, ARCHITECTURAL		Chapter 16.120 - SUBDIVISIONS	
FEATURES AND DECKS			
Chapter 16.52 - ACCESSORY DWELLING UNITS		Chapter 16.122 - LAND PARTITIONS	Х
Chapter 16.54 - ADULT ENTERTAINMENT		Chapter 16.124 - PROPERTY LINE ADJUSTMENTS AND LOT	
	_	CONSOLIDATIONS	
Chapter 16.56 - OTHER LAND USE ACTIONS		Chapter 16.126 - REPLATTING, LOT CONSOLIDATIONS AND	
		VACATION OF PLATS	
Chapter 16.58 - CLEAR VISION AND FENCE STANDARDS	X	Chapter 16.128 - LAND DIVISION DESIGN STANDARDS	Х
Chapter 16.60 - YARD REQUIREMENTS	X		
Chapter 16.62 - CHIMNEYS, SPIRES, ANTENNAS, AND		Division VIII ENVIRONMENTAL RESOURCES	
SIMILAR STRUCTURES	-		
Chapter 16.64 - DUAL USE OF REQUIRED SPACE		Chapter 16.134 - FLOODPLAIN (FP) OVERLAY	
Chapter 16.66 - TRANSPORTATION FACILITIES AND IMPROVEMENTS		Chapter 16.136 - PROCEDURES	
Chapter 16.68 - INFILL DEVELOPMENT STANDARDS		Chapter 16.138 - MINERAL RESOURCES	
		Chapter 16.140 - SOLID WASTE	
Division III ADMINISTRATIVE PROCEDURES		Chapter 16.142 - PARKS, TREES AND OPEN SPACES	Х
Chapter 16.70 - GENERAL PROVISIONS		Chapter 16.144 - WETLAND, HABITAT AND NATURAL AREAS	
Chapter 16.72 - PROCEDURES FOR PROCESSING	х	Chapter 16.146 - NOISE	
DEVELOPMENT PERMITS			
Chapter 16.76 - APPEALS		Chapter 16.148 - VIBRATIONS	
		Chapter 16.150 - AIR QUALITY	
Division IV PLANNING PROCEDURES		Chapter 16.152 - ODORS	
Chapter 16.80 - PLAN AMENDMENTS	×	Chapter 16.154 - HEAT AND GLARE	
Chapter 16.82 - CONDITIONAL USES		Chapter 16.156 - ENERGY CONSERVATION	Х
Chapter 16.84 - VARIANCES			
Chapter 16.86 - TEMPORARY USES		Division IX HISTORIC RESOURCES	
Chapter 16.88 - INTERPRETATION OF SIMILAR USES		Chapter 16.160 - SPECIAL RESOURCE ZONES	1

EXHIBIT A, Page 113 of 202

		Chapter 16.162 - OLD TOWN (OT) OVERLAY DISTRICT	
Division V COMMUNITY DESIGN		Chapter 16.164 - LANDMARK REVIEW	
Chapter 16.90 - SITE PLANNING	х	Chapter 16.166 - LANDMARK DESIGNATION	
Chapter 16.92 - LANDSCAPING	Х	Chapter 16.168 - LANDMARK ALTERATION	
		16.168.010 - PROCEDURES	
Chapter 16.94 - OFF-STREET PARKING AND LOADING	Х	16.168.020 - ALTERATION STANDARDS	
Chapter 16.96 - ON-SITE CIRCULATION	Х	16.168.030 - VARIANCES TO ALTERATION STANDARDS	
Chapter 16.98 - ON-SITE STORAGE	Х		
Chapter 16.100 - PERMANENT SIGNS			

STAFF COMMENTS ON APPLICABLE CRITERIA AND GENERAL REQUIREMENTS

The following comments are based on staff's review of the information provided on the preapplication form and accompanying attachments.

Summary of important issues / information:

Application Process and Sequencing

- Type V Plan Map Amendment must be approved first prior to any additional land use application except for a land partition. The Land Partition can be submitted concurrently with the Plan Map Amendment. Staff highly suggest submitting these two reviews concurrently.
 - It is possible to submit a Plan Map Amendment independently from the land partition, and site plan review applications.
- The Type IV Site Plan Review can be processed following the Plan Map Amendment.

Plan Map Amendment / Zone Change

- Criteria for a Plan Map Amendments are in Chapter 16.80.
 - City of Sherwood 2040 Comprehensive Plan
 - Attractive and Attainable Housing, Goals and Policies
 - o 2010-2039 Housing Needs Analysis
 - Residential Land Sufficiency High Density Residential, deficient of 145 dwelling units
 - Current data can be obtained from the 2020 US Census, Washington County Land Use & Transportation, and Metro.
 - Transportation Planning Rule
 - Traffic Impact Analysis See Section 16.106.080

Zoning and Proposed Land Uses

• If the Plan Map Amendment is approved the site will have a zoning of High Density Residential (HDR). Multifamily apartments are a permitted use in the HDR zone at a density of 16.8 – 24 units / acre.

Site Plan Review

• The development proposal is required to show conformance with the Site Plan Review approval criteria in SZCDC § 16.90.020(D).

- The site and buildings are required to comply with the urban design standards in SZCDC § 16.90.020(D)(6)(a)-(c). This also applies to the proposed Community Building.
- Development Standard of the HDR zone must be satisfied per SZCDC § 16.12.
- Structures exceeding twenty-four (24) feet in height shall conform to standards in SZCDC § 16.68.030.

Vehicle Access and Circulation for 50 or more multi-family dwelling units, SZCDC § 16.96.020

- A minimum of two driveways are required.
- The minimum two-way drive aisle width for multi-family development with 50 or more units is 24 ft. Note: TVF&R where a fire hydrant is located on a fire apparatus access road, the minimum road width shall be 26 feet and shall extend 20 feet before and after the point of the hydrant (OFC D103.1).
- All shared access easement from the commercial development to the west must be established, evidence of easement(s) may be required as a condition of approval.

Pedestrian Circulation

- A system of private pedestrian sidewalks/pathways extending throughout the development site shall connect each dwelling unit to vehicular parking areas, common open space, storage areas, recreation facilities, adjacent developments, transit facilities within five hundred (500) feet of the site
- Private pathway surfaces shall be concrete, brick/masonry pavers, or other durable surface, at least five (5) feet wide and conform to ADA standards.

Trees and Landscaping

- Perimeter Screening Separating Residential Zones: a minimum six-foot high sightobscuring wooden fence, decorative masonry wall, or evergreen screen, shall be required along property lines separating residential zones from commercial. (SZCDC § 16.92.030.A)
- Perimeter Landscape Buffering: a minimum of 10-foot wide landscaped strip comprised of trees, shrubs and ground cover shall be provided between off-street parking, loading, or vehicular use areas on separate, abutting, or adjacent properties.
- 45 square feet of parking lot landscaping is required per stall. All site landscaping that is not required as perimeter landscaping can be counted towards the parking lot calculations. (SZCDC § 16.92.030.B4)
- A minimum tree canopy of 30% is required for multifamily development. The calculation should be based on the net developable site area after removing future ROW dedications. Existing trees that are retained on site count as double canopy. (SZCDC § 16.142.070)
- A 10 ft. wide landscaped visual corridor is required on private property along the frontage with SW Langer Drive (Collector status right-of-way). The visual corridor can overlap with the 14 ft. front setback and 8 ft. wide PUE. No trees should be planted in the PUE. (SZCDC § 16.142.040)
- Recycling receptacles for multi-family, commercial, industrial and institutional uses shall be screened by six (6) foot high sight-obscuring fence or masonry wall. See Pride Disposal handout for access requirements. (SZCDC § 16.96.020(C))

Open Space

- 20% of the net developable site shall be retained in common open space. Required yard parking or maneuvering areas may not be substituted for open space.
- A minimum of 50% of common area shall be suitable for active recreation uses. Recreational spaces shall be planted in grass or otherwise suitably improved. A minimum area of 800 square feet and a minimum width of 15 feet shall be provided.

Development Standards

Use	HDR
Multi-family dwellings	Ρ

Standard	HDR
Minimum lot area (two or multi-family, for the first 2 units)	8,000 SF
Minimum lot area (multi-family, each additional unit after first 2)	1,500 SF
Maximum Height	40 ft. or 3 stories
Setbacks (front)	14 ft.
Setbacks (18 – 24 ft. building height)	7 ft.
Setbacks (interior side - if over 24 ft. building height)	See section 16.68 infill.
Setbacks (rear)	20

Climate-Friendly and Equitable Communities Initiative

- One parking space per unit in residential development with more than one dwelling unit on a single legally-established property [OAR 660-012-0430(2)]. Local jurisdiction must adopt this standard by December 31, 2022.
- Electric Vehicle Charging [OAR 660-012-0410(3)] ... new multifamily residential buildings with five or more residential dwelling units...shall require the provision of electrical service capacity ... to accommodate 40 percent of all vehicle parking spaces. Local jurisdiction must adopt this standard by March 31, 2023.
- Link to additional information https://www.oregon.gov/lcd/CL/Pages/CFEC.aspx

Utilities, Transportation, and Public Improvements

• Utilities, Stormwater, Transportation, and Public Improvement Requirements – please refer to the City of Sherwood Engineering Comments (attached).

AGENCY COMMENTS

City of Sherwood Engineering Comments

Please see comments from the City Engineering Department included in the final packet.

Oregon Department of Transportation (ODOT)

ODOT Region 1 response to the proposal is below and included in the final packet.

ODOT has reviewed the pre-application materials proposing to construct an 80 unit multi-family residential units within four buildings located on a vacant portion of the property east of Sherwood Plaza shopping complex. The site is located southeast of OR 99W. The applicant is proposing a new development, zone change, and lot partition. The site is currently zoned as Commercial/Retail Commercial (RC) and the applicant is proposing a zone change to Residential/High Density Residential (HDR).

For zone changes and comprehensive plan amendments, local governments must make a finding that the proposed amendment complies with the Transportation Planning Rule (TPR), OAR 660-012-0060. There must be substantial evidence in the record to either make a finding of "no significant effect" on the transportation system, or if there is a significant effect, require assurance that the land uses to be allowed are consistent with the identified function, capacity, and performance standard of the transportation facility.

Due to the site's proximity to OR 99W, ODOT requests the applicant be required to submit a traffic letter to demonstrate the trip reduction as a result of the proposed zone change. The traffic letter should include a comparison of the reasonable worst case traffic generation use under the current zone to the reasonable worst case traffic generation use under the proposed zoning. If the trip generation under the proposed zoning is less than the existing zoning, ODOT should be able to determine that there will not be a significant effect on the State highway per OAR 660-012. Please contact the ODOT Traffic representative identified below and the local jurisdiction to scope the traffic letter.

ODOT RECOMMENDED LOCAL CONDITIONS OF APPROVAL

Traffic Impacts

The applicant shall submit a traffic generation comparison letter to assess the impacts of the proposed zone change on the State highway system per OAR 660-012. The analysis must be conducted by a Professional Engineer registered in Oregon. Contact the ODOT Traffic representative identified below and the local jurisdiction to scope the study.

City of Sherwood Building Division

Please contact the City Building Official, Scott McKie, with further questions related to building code and ADA compliance.

- Accessible units will be required per Section 1107.6.2 for Group R2 occupancies (apartments), based on the current building code. Your design professional shall include ADA in their design and code analysis that is specific to the project. Note: The State is adopting a new code (2022 OSSC) and the new code may or may not have the same requirements.
- ADA parking, Table 1106.1. 101-150 spaces require minimum five (5) ADA spaces, one

 of which is a van/wheelchair user only space. The signage, parking widths, and
 access isle widths are per the current 'Standards for accessible parking' set forth by
 the Oregon Transportation Commission (9' wide parking spaces, 8' wide access isle on
 the passenger side of the van space, 6' wide access isle for car spaces).
- There are two code updates, the Mechanical and Building codes. They are set to be adopted Oct. 1st. They allow a three-month grace period where either the 2019 or the 2022 can be used. The 2022 OSSC and OMSC become mandatory Jan. 1st.
- Vesting is based on the <u>date of building permit submittal</u>. If building permit plans are submitted for review after Jan. 1st, the building plans shall be designed under the 2022 code.
- Sprinklers –3-story units are classified as R-2 occupancies. R-2 occupancies (multifamily residential/apartments), are required to have a minimum of an NFPA 13-R fire sprinkler system. When a building has fire sprinklers, they are also required to have an NFPA 72 fire alarm system installed that is designed for the occupancy.
- Swimming pools and spas are regulated by Washington County Department of Health and Human Services, Environmental Health Program. Obtain required permits from Washington County.

Portland General Electric Comments

Below are Ken Spencer, PGE Customer Operations Engineer, comments:

- Frontage improvements will require relocation of two existing PGE poles to landscape area on the north side of the Sherwood Plaza shopping center.
- Existing underground PGE cables feeding apartment complex to the east may be installed on the north and east edges of the project property. Protection of cables during construction may be required.
- Provide space for a PGE pad and/or vault-mounted transformers on project site.
- Transformers must be located within 10 feet of a vehicle access surface. Pedestrian sidewalks do not fulfill the vehicle access requirement.
- Find Request for Residential Service documents at https://portlandgeneral.com/construction/electric-service-for-residential-builders.
- Download form at bottom of above link and submit online at Service.Coordinators@pgn.com
- The Service Coordination desk may be reached at 503-323-6700.

Tualatin Valley Fire & Rescue Comments

Please see comments from Jason Arn, Deputy Fire Marshall II, included in the final packet.

Contact Information and Helpful Links

PLANNING DEPARTMENT INFORMATION

Colleen Resch, Planning Technician	<pre>reschc@sherwoodoregon.gov / 503-625-4223</pre>
Eric Rutledge, Associate Planner	<pre>rutledgee@sherwoodoregon.gov / 503-625-4242</pre>
Joy Chang, Senior Planner	<u>changj@sherwoodoregon.gov</u> / 503-625-4214

Current Project Page:

https://www.sherwoodoregon.gov/projects?tid=All&field_project_status_value=All&field_project_ty pe_tid=93&keys=&=Apply

Planning Applications and Checklists: https://www.sherwoodoregon.gov/planning/page/land-use-applications-and-checklists

ENGINEERING DEPARTMENT INFORMATION

Jo Guediri, Engineering Program Associate Craig Christensen, Civil Engineer P.E. Bob Galati, City Engineer P.E. guedirij@sherwoodoregon.gov / 503-925-2309 christensenc@sherwoodoregon.gov / 503-925-2301 galatib@sherwoodoregon.gov / 503-925-2303

Engineering Department Home Page: <u>https://www.sherwoodoregon.gov/engineering</u>

Permit Process Packet: <u>www.sherwoodoregon.gov/engineering/page/eng-permit-process-packet-</u> forms

System Development Charges (SDC) Information: https://www.sherwoodoregon.gov/engineering/page/system-development-charges-sdc

As-Built Request Form:

https://www.sherwoodoregon.gov/engineering/page/built-request-form-0

BUILDING DEPARTMENT INFORMATION

Kirsten Allen, Lead Building Permit Specialist Scott McKie, Building Official kallen@sherwoodoreong.gov / 503-625-4215 mckies@sherwoodoregon.gov / 503-625-4217

Building Department Home Page: <u>https://www.sherwoodoregon.gov/building</u>

Building Permit Forms: https://www.sherwoodoregon.gov/building/page/permit-forms

PAC 2022-007 Sherwood Plaza Apartments September 29, 2022

Name of Attendees	Email Address
Joy Chang, City of Sherwood	<u>changj@sherwoodoregon.gov</u>
Erika Palmer, City of Sherwood	palmere@sherwoodoregon.gov
Craig Christensen, City of Sherwood	ChristensenC@SherwoodOregon.gov
Diana Powers, ODOT Region 1	Diana.POWERS@ODOT.Oregon.gov
Jason Arn, Tualatin Valley Fire & Rescue	Jason.Arn@tvfr.com
Kenneth Spencer, Portland General Electric	Kenneth.Spencer@pgn.com
Marie Holladay, AKS	holladaym@aks-eng.com
Chris Goodell, AKS	chrisg@aks-eng.com
Darko Simic, AKS	darkos@aks-eng.com
Trevor Sartnurak, AKS	
Philip Johnson, Pence Construction	
Frank Schmidt, Schmidt Architecture	frank@schmidtarchitectspc.com

Not in Attendance

Scott McKie, City of Sherwood

mckies@sherwoodoregon.gov



Engineering Pre-Application Comments

То:	Joy Chang, Senior Planner
From:	Craig Christensen, P.E., Engineering Department
Project:	PAC 2022-007 Sherwood Plaza Apartments
Date:	September 29, 2022

Engineering staff has reviewed the information provided for the above cited project. Final construction plans will need to meet the standards established by the City of Sherwood Engineering Department and Public Works Department, Clean Water Services (CWS) and Tualatin Valley Fire & Rescue in addition to requirements established by other jurisdictional agencies providing land use comments. City of Sherwood Engineering Department are as follows:

Sanitary Sewer

Currently an 8-inch diameter public sanitary sewer main exists northeast of the subject property crossing SW Langer Drive from the property east of the subject property. There is also an 8-inch private sanitary sewer within the subject property west of the portion to be developed. All surrounding properties are developed with public sanitary sewer service, therefore no public sanitary sewer main extension is anticipated.

If the subject development is to remain all one parcel then connection to the existing private system would likely be acceptable. If partitioning the residential portion of the property from the commercial portion of the property is a possibility, then it would likely be better to connect the subject development directly to a public sanitary sewer (SW Langer Drive) as CWS rules require each parcel to have its own sanitary sewer service.

If connecting to the existing public manhole within the property to the east, verification/acquisition of a public sanitary sewer will be needed. Verification/acquisition of a private sanitary sewer easement will also be needed.

Water

Currently there is a 10-inch diameter public water main existing within SW Langer Drive along the subject property frontage. All surrounding properties are developed with public water service, therefore no public water main extension is anticipated. The subject development will need to provide a single master domestic water to serve the subject development and fire water, if necessary. Appropriate backflow prevention will be required. The existing fire hydrant west of the subject development may be required to be converted to a private system. If not, verification/dedication of a public water

Project:	Sherwood Plaza Apartments
Date:	September 29, 2022
Page:	2 of 3

easement will likely be required. Verification/dedication a public water line easement for the on-site water line west of the commercial building may be required.

Storm Sewer

Currently a 12-inch diameter public storm sewer exists within SW Langer Drive along most of the subject property frontage. There is also a private storm sewer within the subject property west of the portion to be developed. All surrounding properties are developed with public storm sewer service, therefore no public storm sewer main extension is anticipated.

If the subject development is to remain all one parcel then connection to the existing private system would likely be acceptable. If partitioning the residential portion of the property from the commercial portion of the property is a possibility, then it would likely be better to connect the subject development directly to a public storm sewer (SW Langer Drive) as CWS rules require each parcel to have its own storm sewer service.

Storm water quality treatment and hydro-modification will be required in compliance with Clean Water Services (CWS) standards. A storm water report in compliance with CWS standards is required showing that the downstream public storm sewer has capacity. Private water quality treatment and hydro-modification facilities require that a Private Stormwater Facility Access and Maintenance Covenant to be recorded.

Transportation

The subject property is bordered by SW Langer Drive (Collector) to the north. The existing street has a 21-foot wide half-street paved street section with 5-foot wide curb tight sidewalk within a 33-foot wide half street right-of-way section. Standard for a 3 lane collector street is 24 feet of paved width for a half street section with a 5-foot wide landscape strip and 6-foot wide sidewalk within a 36-foot wide half street right-of-way section. The 21 feet of half street paved width with curb-tight sidewalk is consistent with the street section to the east, however the street section to the west is wider creating a jog in the curb line across the eastern driveway to the subject property.

The existing driveway at the east end of the subject property is anticipated to be the main access point to the subject development. This driveway does not meet city standards for geometry/layout. The existing driveway is less than the 200 feet separation required between driveways with the driveway to the west. However, since the driveway currently lines up with the driveway across the street, relocation of the driveway will likely not be required.

It may be required to reconstruct the existing driveway to city standard such that the curb line heading east will be at the 24-foot half street width. It may be required to widen the street to the 24-foot half street width and construct new 6-wide sidewalk in its standard location along the SW Langer Drive street frontage of the section of street in front of the area of the proposed development.

Project:	Sherwood Plaza Apartments
Date:	September 29, 2022
Page:	3 of 3

Right-of-way dedication to the 36-foot wide half street right-of-way section in areas where the right-of-way width is less that 36 feet will likely be required.

A trip generation calculation comparing the potential traffic generation of the undeveloped area when developed similarly to the existing developed portion of the property to the proposed development will likely be requested. Based upon the findings staff will determine if a TIA is needed.

Other Engineering Issues:

A CWS Service Provider Letter is required.

A CWS Storm Water Connection Permit Authorization is required.

Since the subject development is approximately 3 acres in area, therefore a DEQ NPDES 1200-CN permit will be required.

An 8-foot wide Public Utility Easement will likely be required along the frontage of SW Langer Drive.

There is an As-Built Request Form on the City of Sherwood website for acquisition of asbuilt plans. <u>https://www.sherwoodoregon.gov/engineering/page/built-request-form-0</u>

A System Development Charge spreadsheet is available for use in the forms section on the City of Sherwood website.

<u>https://www.sherwoodoregon.gov/engineering/page/system-development-charges-sdc</u> If help is needed to estimate SDC charges, please contact me.

Existing overhead utilities along the subject property frontage will likely be required to be relocated underground. New utilities to the site will need to be underground.

Some underground Sherwood Broadband exists along the subject property frontage of SW Langer Drive. It will likely be required to extend Sherwood Broadband to the eastern property line.

END OF COMMENTS

DISCLAIMER: The comments provided above are initial in nature and are in no way binding as to what conditions may or may not be imposed upon the development in the Notice of Decision.



Region 1 Headquarters 123 NW Flanders Street Portland, Oregon 97209 (503) 731.8200 FAX (503) 731.8259

October 12, 2022

ODOT #12734

ODOT Response

Project Name: Sherwood Plaza Apartments, Zone Change, Partition	Applicant: Six Corners LLC
Jurisdiction: City of Sherwood	Jurisdiction Case #: PAC 2022-007
Site Address: 16310 SW Langer Drive,	State Highway: OR 99W
Sherwood, OR 97140	

The site of this proposed land use action is in the vicinity of OR 99W. ODOT has permitting authority for this facility and an interest in ensuring that this proposed land use is compatible with its safe and efficient operation. **Please direct the applicant to the District Contact indicated below to determine permit requirements and obtain application information.**

COMMENTS/FINDINGS

ODOT has reviewed the pre-application materials proposing to construct an 80 unit multi-family residential units within four buildings located on a vacant portion of the property east of Sherwood Plaza shopping complex. The site is located southeast of OR 99W. The applicant is proposing a new development, zone change, and lot partition. The site is currently zoned as Commercial/Retail Commercial (RC) and the applicant is proposing a zone change to Residential/High Density Residential (HDR).

For zone changes and comprehensive plan amendments, local governments must make a finding that the proposed amendment complies with the Transportation Planning Rule (TPR), OAR 660-012-0060. There must be substantial evidence in the record to either make a finding of "no significant effect" on the transportation system, or if there is a significant effect, require assurance that the land uses to be allowed are consistent with the identified function, capacity, and performance standard of the transportation facility.

Due to the site's proximity to OR 99W, ODOT requests the applicant be required to submit a traffic letter to demonstrate the trip reduction as a result of the proposed zone change. The traffic letter should include a comparison of the reasonable worst case traffic generation use under the current zone to the reasonable worst case traffic generation use under the proposed zoning. If the trip generation under the proposed zoning is less than the existing zoning, ODOT should be able to determine that there will not be a significant effect on the State highway per <u>OAR 660-012</u>. Please contact the ODOT Traffic representative identified below and the local jurisdiction to scope the traffic letter.

ODOT RECOMMENDED LOCAL CONDITIONS OF APPROVAL

Traffic Impacts

The applicant shall submit a traffic generation comparison letter to assess the impacts of the proposed zone change on the State highway system per <u>OAR 660-012</u>. The analysis must be conducted by a Professional Engineer registered in Oregon. **Contact the ODOT Traffic representative identified below and the local jurisdiction to scope the study.**

Please send a copy of the Land Use Notice to:

ODOT Region 1 Planning Development Review 123 NW Flanders St Portland, OR 97209

ODOT_R1_DevRev@odot.oregon.gov

Development Review Planner: Diana Powers	Diana.Powers@odot.oregon.gov
Traffic Contact: John Russell, P.E.	John.Russell@odot.oregon.gov
District Contact: District 2B	D2BUP@odot.oregon.gov

EXXIBITAR, ARAGE 122500F 202



***.tvfr.com

October 12, 2022

Joy Chang Senior Planner City of Sherwood 22560 SW Pine St. Sherwood, Oregon 97140

Re: Sherwood Plaza Apartments

Thank you for the opportunity to review the land use application surrounding the above named development project. These notes are provided in regards to the pre-application meeting to be held on **September 29, 2022**. There may be more or less requirements needed based upon the final project design, however, Tualatin Valley Fire & Rescue will endorse this proposal predicated on the following criteria and conditions of approval.

- 1. **FIRE APPARATUS ACCESS ROADS:** Access roads shall be provided for every facility, building, or portion of a building hereafter constructed or moved into or within the jurisdiction. **Exception:** Approved agricultural and equine structures complying with ORS 455.315 are not required to have fire apparatus access roads (see New Construction Guide Appendix C). Access roads are not required to be modified for commercial buildings that undergo a change in occupancy, change in use, or conversion from agricultural or equine exempt to non-exempt unless there is a change to the structure's square footage or building footprint. (OFC 503.1.1)
- FIRE ACCESS ROAD DISTANCE FROM BUILDINGS: The access shall extend to within 150 feet of all portions of the exterior wall of the first story of the building as measured by an approved route around the exterior of the building or facility. (OFC 503.1.1)
- 3. **DEAD ENDS AND ROADS IN EXCESS OF 150 FEET (TURNAROUNDS):** Dead end fire apparatus access roads or roads in excess of 150 feet in length shall be provided with an approved turnaround. Diagrams of approved turnarounds are shown below: (OFC 503.2.5 & Figure D103.1)
- 4. **ADDITIONAL ACCESS ROADS COMMERCIAL/INDUSTRIAL HEIGHT:** Buildings exceeding 30 feet in height or three stories in height shall have at least two separate means of fire apparatus access. (D104.1)
- 5. ADDITIONAL ACCESS ROADS COMMERCIAL/INDUSTRIAL SQUARE FOOTAGE: Buildings or facilities having a gross building area of more than 62,000 square feet shall have at least two approved separate means of fire apparatus access. Exception: Projects having a gross building area of up to 124,000 square feet that have a single approved fire apparatus access road when all buildings are equipped throughout with approved automatic sprinkler systems. (OFC D104.2)
- 6. **ADDITIONAL ACCESS ROADS MULTI-FAMILY RESIDENTIAL DEVELOPMENTS:** Projects having more than 100 dwelling units shall be provided with two separate and approved fire apparatus access

Command & Business Operations Center and North Operating Center 11945 SW TORIMANCE 2023-005, Exhibit 1 Tigard, OrWay 102202396 503-649-8577 age 154 of 239 South Operating Center 8445 SW Elligsen Road Wilsonville, Oregon 97070-9641 503-259-1500 Training Center 12400 SW Tonquin Road Sherwood, Oregon 97140-9734 503-259-1600 roads. Exception: Projects having up to 200 dwelling units may have a single approved fire apparatus access road when all buildings, including nonresidential occupancies, are equipped throughout with an approved automatic sprinkler system in accordance with section 903.3.1.1, 903.3.1.2. Projects having more than 200 dwelling units shall be provided with two separate and approved fire apparatus roads regardless of whether they are equipped with an approved automatic sprinkler system. (OFC D106)

- 7. **AERIAL FIRE APPARATUS ROADS:** Buildings with a vertical distance between the grade plane and the highest roof surface that exceeds 30 feet in height shall be provided with a fire apparatus access road constructed for use by aerial apparatus with an unobstructed driving surface width of not less than 26 feet. For the purposes of this section, the highest roof surface shall be determined by measurement to the eave of a pitched roof, the intersection of the roof to the exterior wall, or the top of the parapet walls, whichever is greater. Any portion of the building may be used for this measurement, provided that it is accessible to firefighters and is capable of supporting ground ladder placement. (OFC D105.1, D105.2)
- 8. **AERIAL APPARATUS OPERATIONS:** At least one of the required aerial access routes shall be located within a minimum of 15 feet and a maximum of 30 feet from the building, and shall be positioned parallel to one entire side of the building. The side of the building on which the aerial access road is positioned shall be approved by the Fire Marshal. Overhead utility and power lines shall not be located over the aerial access road or between the aerial access road and the building. (D105.3, D105.4)
- 9. **MULTIPLE ACCESS ROADS SEPARATION:** Where two access roads are required, they shall be placed a distance apart equal to not less than one half of the length of the maximum overall diagonal dimension of the area to be served (as identified by the Fire Marshal), measured in a straight line between accesses. (OFC D104.3)
- FIRE APPARATUS ACCESS ROAD WIDTH AND VERTICAL CLEARANCE: Fire apparatus access roads shall have an unobstructed driving surface width of not less than 20 feet (26 feet adjacent to fire hydrants (OFC D103.1)) and an unobstructed vertical clearance of not less than 13 feet 6 inches. (OFC 503.2.1 & D103.1)
- 11. **NO PARKING SIGNS:** Where fire apparatus roadways are not of sufficient width to accommodate parked vehicles and 20 feet of unobstructed driving surface, "No Parking" signs shall be installed on one or both sides of the roadway and in turnarounds as needed. Signs shall read "NO PARKING FIRE LANE" and shall be installed with a clear space above grade level of 7 feet. Signs shall be 12 inches wide by 18 inches high and shall have red letters on a white reflective background. (OFC D103.6)
- 12. **NO PARKING:** Parking on emergency access roads shall be as follows (OFC D103.6.1-2):
 - 1. 20-26 feet road width no parking on either side of roadway
 - 2. 26-32 feet road width parking is allowed on one side
 - 3. Greater than 32 feet road width parking is not restricted

Note: For specific widths and parking allowances, contact the local municipality.

- 13. **PAINTED CURBS:** Where required, fire apparatus access roadway curbs shall be painted red (or as approved) and marked "NO PARKING FIRE LANE" at 25 foot intervals. Lettering shall have a stroke of not less than one inch wide by six inches high. Lettering shall be white on red background (or as approved). (OFC 503.3)
- 14. **FIRE APPARATUS ACCESS ROADS WITH FIRE HYDRANTS:** Where a fire hydrant is located on a fire apparatus access road, the minimum road width shall be 26 feet and shall extend 20 feet before and after the point of the hydrant. (OFC D103.1)

- 15. **SURFACE AND LOAD CAPACITIES:** Fire apparatus access roads shall be of an all-weather surface that is easily distinguishable from the surrounding area and is capable of supporting not less than 12,500 pounds point load (wheel load) and 75,000 pounds live load (gross vehicle weight). Documentation from a registered engineer that the final construction is in accordance with approved plans or the requirements of the Fire Code may be requested. (OFC 503.2.3)
- 16. **ANGLE OF APPROACH/GRADE FOR TURNAROUNDS:** Turnarounds shall be as flat as possible and have a maximum of 5% grade with the exception of crowning for water run-off. (OFC 503.2.7 & D103.2)
- 17. ANGLE OF APPROACH/GRADE FOR INTERSECTIONS: Intersections shall be level (maximum 5%) with the exception of crowning for water run-off. (OFC 503.2.7 & D103.2)
- 18. **AERIAL APPARATUS OPERATING GRADES:** Portions of aerial apparatus roads that will be used for aerial operations shall be as flat as possible. Front to rear and side to side maximum slope shall not exceed 10%.
- 19. **GATES**: Gates securing fire apparatus roads shall comply with all of the following (OFC D103.5, and 503.6):
 - 1. Minimum unobstructed width shall be not less than 20 feet (or the required roadway surface width).
 - 2. Gates shall be set back at minimum of 30 feet from the intersecting roadway or as approved.
 - 3. Electric gates shall be equipped with a means for operation by fire department personnel
 - 4. Electric automatic gates shall comply with ASTM F 2200 and UL 325.
- 20. **TRAFFIC CALMING DEVICES:** Shall be prohibited on fire access routes unless approved by the Fire Marshal. (OFC 503.4.1). Traffic calming measures linked here: <u>**********.tvfr.com/DocumentCenter/View/1578</u>
- 21. <u>COMMERCIAL BUILDINGS REQUIRED FIRE FLOW</u>: The minimum fire flow and flow duration shall be determined in accordance with OFC Table B105.2. The required fire flow for a building shall not exceed the available GPM in the water delivery system at 20 psi residual. (OFC B105.3) Note: OFC B106, Limiting Fire-Flow is also enforced, except for the following:
 - **Note:** OFC B100, Limiting Fire-Flow is also enforced, except for the following:
 - The maximum needed fire flow shall be 3,000 GPM, measured at 20 psi residual pressure.
 - Tualatin Valley Fire & Rescue does not adopt Occupancy Hazards Modifiers in section B105.4-B105.4.1
- 22. **FIRE FLOW WATER AVAILABILITY:** Applicants shall provide documentation of a fire hydrant flow test or flow test modeling of water availability from the local water purveyor if the project includes a new structure or increase in the floor area of an existing structure. Tests shall be conducted from a fire hydrant within 400 feet for commercial projects, or 600 feet for residential development. Flow tests will be accepted if they were performed within 5 years as long as no adverse modifications have been made to the supply system. Water availability information may not be required to be submitted for every project. (OFC Appendix B)
- 23. **FIRE HYDRANTS COMMERCIAL BUILDINGS:** Where a portion of the building is more than 400 feet from a hydrant on a fire apparatus access road, as measured in an approved route around the exterior of the building, on-site fire hydrants and mains shall be provided. (OFC 507.5.1)
 - This distance may be increased to 600 feet for buildings equipped throughout with an approved automatic sprinkler system.
 - The number and distribution of fire hydrants required for commercial structure(s) is based on Table C105.1, following any fire-flow reductions allowed by section B105.3.1. Additional fire hydrants may be required due to spacing and/or section 507.5 of the Oregon Fire Code.

24. FIRE HYDRANT(S) PLACEMENT: (OFC C104)

- Existing hydrants in the area may be used to meet the required number of hydrants as approved. Hydrants that are up to 600 feet away from the nearest point of a subject building that is protected with fire sprinklers may contribute to the required number of hydrants. (OFC 507.5.1)
- Hydrants that are separated from the subject building by railroad tracks shall not contribute to the required number of hydrants unless approved by the Fire Marshal.
- Hydrants that are separated from the subject building by divided highways or freeways shall not contribute to the required number of hydrants. Heavily traveled collector streets may be considered when approved by the Fire Marshal.
- Hydrants that are accessible only by a bridge shall be acceptable to contribute to the required number of hydrants only if approved by the Fire Marshal.
- 25. **PRIVATE FIRE HYDRANT IDENTIFICATION:** Private fire hydrants shall be painted red in color. Exception: Private fire hydrants within the City of Tualatin shall be yellow in color. (OFC 507)
- 26. **FIRE HYDRANT DISTANCE FROM AN ACCESS ROAD**: Fire hydrants shall be located not more than 15 feet from an approved fire apparatus access roadway unless approved by the Fire Marshal. (OFC C102.1)
- 27. **REFLECTIVE HYDRANT MARKERS:** Fire hydrant locations shall be identified by the installation of blue reflective markers. They shall be located adjacent and to the side of the center line of the access roadway that the fire hydrant is located on. In the case that there is no center line, then assume a center line and place the reflectors accordingly. (OFC 507)
- 28. FIRE DEPARTMENT CONNECTION (FDC) LOCATIONS: FDCs shall be located within 100 feet of a fire hydrant (or as approved). Hydrants and FDC's shall be located on the same side of the fire apparatus access roadway or drive aisle, fully visible, and recognizable from the street or nearest point of the fire department vehicle access or as otherwise approved. (OFC 912.2.1 & NFPA 13)
 - Fire department connections (FDCs) shall normally be located remotely and outside of the fall-line of the building when required. FDCs may be mounted on the building they serve, when approved.
 - FDCs shall be plumbed on the system side of the check valve when sprinklers are served by underground lines also serving private fire hydrants.
- 29. **PREMISES IDENTIFICATION:** New and existing buildings shall have approved address numbers; building numbers or approved building identification placed in a position that is plainly legible and visible from the street or road fronting the property, including monument signs. These numbers shall contrast with their background. Numbers shall be a minimum of 4 inches high with a minimum stroke width of 1/2 inch. (OFC 505.1)

Tualatin Valley Fire and Rescue requires a Service Provider Permit for all commercial projects. Please apply here: <u>Service Provider Permit | Tualatin Valley Fire & Rescue (tvfr.com)</u> If you have questions or need further clarification, please feel free to contact me at **503-259-1510**.

Sincerely,

Jason Arn

Jason Arn Deputy Fire Marshal II

Email Jason.arn@tvfr.com

Commercial/Multi-Family 4.2C- Page 4

A full copy of the New Construction Fire Code Applications Guide for Commercial and Multi-Family Development is available <u>here</u>.



Waste Disposal / Enclosure Requirements Before Occupancy

- The enclosure must be 10 feet deep by 20 feet wide (2 commercial containers). Measurements given are for the <u>inside</u> walls of the enclosure.
- There should be NO CENTER POST AT ACCESS POINT.
- Gates need to be hinged in *front* of walls not inside the walls. This will allow for the extra 120-150 degrees in opening angle needed.
- Full swing gates required.
- Space between containers in enclosure allows access to glass recycling totes.
- Gates must be able to be pinned in the open and closed positions (lock backs) to keep the gates from potentially swinging into vehicles.
- There must be 75' of unobstructed access to the front of the enclosure (no parking island, parked vehicles, light pole, buildings, etc.).
- There must be 25' of overhead clearance.
- Enclosure location must allow the truck(s) to safely re-enter traffic.

Please Note: This information is to be used for guidelines during the construction of enclosures. These recommendations do not signify our approval of the construction; actual plans must be submitted for approval.

July 14, 2016

File No: SP 16-04 Sherwood Plaza Apartments

Pre-App. Meeting: August 3, 2015 App. Submitted: March 2, 2016 App. Complete: May 9, 2016 Hearing Dates: June 28, 2016 July 12, 2016 120 Day Deadline: September 6, 2016

The Sherwood Planning Commission held two public hearings on June 28 and July 12, 2016 for the *Sherwood Plaza Apartments*. The Commission opened the public record and took public testimony on the subject site plan application at both public hearings.

Citizens testified at the hearings and expressed concerns about the negative impacts the development would have on nearby vehicular traffic and pedestrian safety on SW Langer Drive. Some people thought that either additional pedestrian crossings were necessary on SW Langer Drive or a pedestrian signal was needed as people tried to safely cross at the designated crossing. A neighboring property owner was concerned about parking overflow onto the adjacent public street. Others were concerned about the combined mixed use within the retail commercial zone and the problems that may occur in the future as a result of any potential partitioning of the overall site.

At the July 12, 2016 staff requested removal of the condition that required a proportionate share of the cost of signal removal on SW Langer and SW Sherwood Blvd. as the System Development Charges would account for the impact of this development. Additionally, staff requested that the condition concerning right of way dedication on SW Langer be changed to add "*demonstrate or* dedicate" and change the half street width to 36 feet in line with the adopted Transportation System Plan. The Commission agreed, and the decision reflects these changes.

The Commission discussed the proposal and the impact the development would have to the surrounding area. The Commission discussed the design of the buildings facing SW Langer Drive, the pedestrian crossing on SW Langer, whether there was adequate parking, and pedestrian access to the adjacent properties. The Commission decided that the applicant had met the criteria with the improved the building elevations that faced SW Langer Drive (Exhibit J) and the enhanced pedestrian crossing was sufficiently addressed in the conditions of approval. Based on citizen testimony and a concern for safety due to the layout of the garages on the adjoining property, the Commission removed the condition requiring a break in the fence to accommodate pedestrian access to the adjoining properties.

After consideration of the application, testimony and the agency comments, the Planning Commission voted unanimously to approve the application. The Planning Commission decision is based on the findings of fact and the conditions contained in this notice, the applicant's materials and testimony and the staff report including exhibits.

Jean Simson, Chair, Sherwood Planning Commission

Sidinale 2023 Deptember 2023 Deptemb

CITY OF SHERWOOD Staff Report and Notice of Decision **Proposal:** The applicant proposes a six- building, 82-unit apartment complex located behind and just east of the Sherwood Plaza commercial development and south of Langer Drive. The property is zoned Retail-Commercial (RC). The applicant's submittal materials are attached to this report as Exhibit A.

I. BACKGROUND

Α.	Owner/Applicant:	Portland Fixture Limited Partnership
		15350 SW Sequoia Pkwy
		Portland OR

Contact: Brian Shahum 503-925-1850

Emerio Design 8285 SW Nimbus Ave. Ste, 180 Beaverton OR 97008
Boaronton on or or or o

Contact: AnneMarie Skinner, 503-746-8812

- B. Location: SW Langer Drive. Washington County Tax Map 2S129CB tax lots 00400.
- C. <u>Parcel Size</u>: The total site area of tax lot 400 is 13.26 acres of which 3.43 acres is proposed for the residential development.

Existing Development and Site Characteristics: The square shaped 13.26 acre site contains Sherwood Plaza, a single story multi-tenant retail facility. The site, known as "Sherwood Plaza" is a 27,000 square foot shopping plaza where multiple commercial businesses surround an existing parking area with several satellite buildings. The "Plaza" consists of one large parcel along SW Langer Drive that includes a large, long L-shaped shopping area with a post office, toy store, several restaurants, a coffee shop and a large children's indoor activity center. There are several outlying buildings including a drive through restaurant, a dine-in restaurant and a real estate office. The parking area consists of 540 spaces primarily in the front of the large shopping area surrounding the buildings. The parking areas are separated with a few landscape islands and a sidewalk that connects to SW Langer Drive. This commercial plaza area has primary access onto SW Langer Drive at three locations as it curves around the site on the site's west and northern boundaries. There are several other stand-alone buildings on the site which contain two restaurants, a drive up coffee shop and a small office building.

There is an access road behind the Plaza and a large stand of lodgepole pines and overgrown vegetation separating the developed and undeveloped sections of the site. The remaining vacant portion, approximately 3.43 acres is relatively flat, with grass and minimal landscaping.

D. <u>Site History:</u> The site received land use approval for development of the Plaza in 1977. (SR 77-04) Several other site plan approvals have been granted since that time and Includes the Taco Bell Site Plan approval in 2008 (SP 07-08) and Dutch Bros. in 2012 (SP 12-02).

- E. <u>Zoning Classification and Comprehensive Plan Designation</u>: The site is zoned Retail Commercial (RC). Per Chapter 16.22, the purpose of the RC zone is to provide areas of general retail and service uses that neither require larger parcels of land, nor produce excessive environmental impacts as per Division VIII. Multi-family housing is allowed so long as it is clearly secondary to the commercial use. The dimensional standards of the High Density Residential apply, with a density range between 16.8 and 24 units to the acre.
- F. <u>Adjacent Zoning and Land Use</u>: The subject property is adjacent to high density residentially zoned and developed properties to the south and east. The Sunfield Apartments are located to the south and the Arbor Terrace subdivision is located to the east. A private drive is located adjacent to the property's eastern boundary. Properties north and west of the site are also zoned Retail Commercial.
- G. <u>Review Type</u>: The applicant proposes site plan approval for six multi-family buildings adjacent to the Sherwood Plaza. Due to the size, the application is subject to a Type IV review which requires review and approval by the Planning Commission after conducting a public hearing. An appeal would be heard by the Sherwood City Council.
- H. <u>Public Notice and Hearing</u>: This application was processed consistent with the standards in effect at the time it was submitted. A neighborhood meeting was held on January 4, 2016 at the Sherwood Police Department. The neighborhood meeting was attended by four members of the general public. They raised concerns, the proposed parking, housing type, site amenities, play area location, garbage receptacles, and management of the development. The minutes are provided in the applicant's materials (See Exhibit A).

Notice of the application was mailed to property owners within at least 1,000 feet of the subject property, posted on the property and in five locations throughout the City on June 6 and 7, 2016 in accordance with Section 16.72.020 of the SZCDC. The notice was published in the Times (a paper of general circulation) on June 23 and in the Sherwood Gazette (a paper of local circulation) in the June 2016 edition in accordance with Section 16.72.020 of the SZCDC.

I. <u>Review Criteria:</u> Sherwood Zoning and Community Development Code, 16.12 (Residential Land Use Districts), 16.22 (Commercial Land Use Districts), 16.58 (Clear Vision and Fence Standards), 16.72 (Procedures for Processing Development Permits), 16.90 (Site Planning), 16.92 (Landscaping), 16.94 (Off Street Parking and Loading), 16.96 (On-Site Circulation), 16.98 (On-Site Storage), Division V.I Public Infrastructure-16.106 (Transportation Facilities), 16.110 (Sanitary Sewers), 16.112 (Water), 16.114 (Storm), 16.116 (Fire Protection), 16.118 (Public and Private Utilities), Division VIII. Environmental Resources, 16.142 (Parks, Trees, and Open Spaces), 16.154 (Heat and Glare)

II. PUBLIC COMMENTS

Public notice was mailed and posted on the property and in five locations throughout the City on June 6 and 7, 2016. Staff received no specific public comments to this application. However, comments are accepted prior to, or at the Planning Commission hearing.

III. AGENCY COMMENTS

Staff sent e-notice to affected agencies on May 18, 2016. The following is a summary of the comments received. Copies of full comments are included in the record unless otherwise noted.

<u>Sherwood Engineering Department:</u> Craig Christensen, PE, Project Engineer submitted comments on June 16, 2016. His comments are incorporated throughout the report, and where appropriate conditions have been imposed to ensure that the proposal meets the standards which the engineering department is responsible to enforce. These comments are discussed in greater detail throughout this report, incorporated into the recommended decision, and are attached as Exhibits B.

<u>Clean Water Services:</u> Jackie Sue Humphrey's submitted comments dated June 13, 2016. Within her comments, Ms. Humphrey's indicates that the applicant will be required to obtain a storm connection permit from Clean Water Services (CWS), and approval of final construction plans and drainage calculations. The CWS comments are attached to this report as Exhibit C.

<u>Tualatin Valley Fire and Rescue:</u> Tom Mooney, Deputy Fire Marshal II with Tualatin Valley Fire and Rescue (TVFR), submitted comments for this proposal on June 10, 2016. Mr. Mooney's comments have been incorporated into this report where applicable, and are attached to this report as Exhibit D.

<u>Pride Disposal Co.</u>: Kristin Leichner of Pride Disposal, provided staff with amended comments dated May 26, 2016 that initially had the applicant revise their layout to accommodate the disposal trucks. The revised layout is satisfactory to Pride Disposal. Ms. Leichner's comments are attached to this report as Exhibit E.

ODOT, PGE, Kinder Morgan Energy, NW Natural Gas, Washington County, Metro, and Tri-Met were also notified of this proposal and did not respond or provided no comments to the request for agency comments by the date of this report.

IV. SITE PLAN REVIEW REQUIRED FINDINGS (SECTION 16.90)

1. The proposed development meets applicable zoning district standards and design standards in Division II, and all provisions of Divisions V, VI, VIII and IX.

FINDING: This standard can be met as discussed and conditioned in this report.

2. The proposed development can be adequately served by services conforming to the Community Development Plan, including but not limited to water, sanitary facilities, storm water, solid waste, parks and open space, public safety, electric power, and communications.

Staff Analysis: Water, sanitary and streets are all available. They were provided as a part of the Sherwood Plaza. Parks and open space are nearby at Langer Park and provided onsite by the applicant. Solid waste services, power, communication and public safety are all available to this development as it is located adjacent to SW Langer Drive, within the City's designated Town Center. There is a need to provide storm water treatment for the proposed development that has been discussed in the Engineering comments later in this report.

FINDING: Services are available to the site. Some of the services must be extended to the proposed apartment buildings. These extensions are discussed and conditioned further in this report.

3. Covenants, agreements, and other specific documents are adequate, in the City's determination, to assure an acceptable method of ownership, management, and maintenance of structures, landscaping, and other on-site features.

FINDING: This site plan is subject to the conditions of the original Sherwood Plaza site plan approval. Any required covenants or restrictions will be required to be satisfied as a part of the development.

4. The proposed development preserves significant natural features to the maximum extent feasible, including but not limited to natural drainage ways, wetlands, trees, vegetation (including but not limited to environmentally sensitive lands), scenic views, and topographical features, and conforms to the applicable provisions of Division VIII of this Code and Chapter 5 of the Community Development Code.

FINDING: The site where the apartments are proposed is flat and vacant. There are not any known significant natural resource areas on the property.

5. For developments that are likely to generate more than 400 average daily trips (ADTs), or at the discretion of the City Engineer, the applicant shall provide adequate information, such as a traffic impact analysis or traffic counts, to demonstrate the level of impact to the surrounding street system. The developer shall be required to mitigate for impacts attributable to the project.

PLANNING COMMISSION DISCUSSION: The Planning Commission discussed both the location and type of crossing necessary to address pedestrian safety at the project location. They considered several factors that they believed could compromise the safety of the apartment residents trying to cross SW Langer Drive to the adjacent shopping center, Sherwood Market Center. They discussed the various factors that contributed to the need for an enhanced crossing. It was near the bus stop, the vehicular speed of westbound traffic around the curve, and that the area was in the Sherwood Town Center area that promoted increased walkability.

Some Commissioners and the public testimony presented supported a signalized crossing or wanted another location for the pedestrian crossing that was closer to the new project and a more direct route across the street.

Ultimately, the Commissioners found the City Engineer, the testimony of the City's traffic consultant, and applicant's traffic engineer persuasive and decided that this project did not trigger moving the location of the crossing or signalizing the existing crossing. They agreed

with the finding and condition below that the applicant should "install a high visibility advanced pedestrian crossing warning signage and striping at the pedestrian crossing of Langer Drive between the Plaza Site driveway entrance and the Highway 99W right-in/right-out access road." Any additional safety measures could be made by the City if they determined an overall need at this location.

STAFF ANALYSIS: The applicant prepared a traffic analysis as requested by the City Engineer that was reviewed by DKS, the City's transportation consultants. The applicant evaluated the transportation impacts and pedestrian safety and connectivity surrounding the proposed development.

Specifically, the applicant was asked to evaluate the safety of the pedestrian crossing of SW Langer Drive in the vicinity of the site to determine if enhanced crossing is needed to provide safety pedestrian crossing access to/from the proposed site to the commercial development to the north. In the assessment, the applicant noted that there were no pedestrian crashes during the last three years near the crossing, adequate sight distance is provided, and that the proposed development would not be expected to add substantially more pedestrian volumes.

However, the applicant also determined that the proposed development is a residential complex in the Town Center, opposite of food and shopping attractions on the other side of Langer Drive. This combination of mixed uses does have the potential to increase multimodal activity to/from the site, consistent with the vision of the Sherwood Town Center.

Further analysis found that the minimum pedestrian volume peak–hour evaluation is 20 pedestrians per hour using the existing crosswalk at the intersection of SW Langer Drive. The proposed development would generate 51 weekday PM peak hour trips.

To that end the City Engineer in consultation with DKS determines that an enhanced pedestrian crossing is warranted and recommends the following condition to ensure pedestrian safety and connectivity at this location. (See Exhibit G. Transportation information prepared by Kittelson and responses by DKS)

FINDING: Based on the above analysis, the applicant does not meet this criterion, but can do so with the following condition.

RECOMMENDED CONDITION: Prior to Engineering plan approval, design the pedestrian crossing striping that conforms to standards defined in Section 3b.18 (Crosswalk Markings) of the Manual on Uniform Traffic Control Devices. The pedestrian crossing striping shall include longitudinal lines parallel to the pedestrian traffic flow, and diagonal lines placed at 45 degree angle to the longitudinal lines.

RECOMMENDED CONDITION: Prior to final occupancy, install a high visibility advanced pedestrian crossing warning signage and striping at the pedestrian crossing of Langer Drive between the Plaza Site driveway entrance and the Highway 99W right-in/right-out access road. Signage shall conform to standards defined in the Manual on Uniform Traffic Control Devices. Applicant's Engineer shall provide pedestrian crossing signage design drawings to the City for review and approval.

- 6. The proposed office, retail multi-family institutional or mixed-use development is oriented to the pedestrian and bicycle, and to existing and planned transit facilities. Urban design standards shall include the following:
 - 1. Primary, front entrances shall be located and oriented to the street, and have significant articulation and treatment, via facades, porticos, arcades, porches, portal, forecourt, or stoop to identify the entrance for pedestrians. Additional entrance/exit points for buildings, such as a postern, are allowed from secondary streets or parking areas.
 - 2. Buildings shall be located adjacent to and flush to the street, subject to landscape corridor and setback standards of the underlying zone.
 - 3. The architecture of buildings shall be oriented to the pedestrian and designed for the long term and be adaptable to other uses. Aluminum, vinyl, and T-111 siding shall be prohibited. Street facing elevations shall have windows, transparent fenestration, and divisions to break up the mass of any window. Roll up and sliding doors are acceptable. Awnings that provide a minimum 3 feet of shelter from rain shall be installed unless other architectural elements are provided for similar protection, such as an arcade.

Staff Analysis: The vacant portion of the site is long and rectangular with limited options for orientation to the actual street frontage of the northern section of SW Langer Drive. The applicant contends that the overall site is a corner lot and both the western and northern property border SW Langer Drive and thus the three buildings on the eastern edge are facing a street albeit the westernmost portion of SW Langer Drive. Because of the narrowness and existing lot configuration, some buildings cannot be oriented to SW Langer Drive at the north.

In looking at the setbacks for the site, the applicant uses northern SW Langer Drive as the front of the site (See applicant's materials page 4 of the narrative) and the east and west boundaries as the side property lines. For clarity, staff has assigned each of the six buildings a number. (See Exhibit F. Numbered Building Site Plan). Using the north boundary as the front, Building 1 should be oriented to SW Langer Drive rather than internal to the parking area. The applicant's narrative agrees with this assessment, but it is unclear from the site layout (applicant's site plan sheet A1.01) whether Building 1 is indeed orientated to the street. From this plan view, there is no sidewalk to the front entrance and it would appear that the front elevation is facing the internal parking area rather than SW Langer Drive.

The other building using the front yard setback of SW Langer Drive to the north, "Building A" has a side elevation that directly faces northern SW Langer Drive, with a 28 foot setback. Building 1 and 2 are flush with SW Langer Drive on the north and need to be oriented to the street. The applicant shows a side elevation at this location rather than a front elevation for Building 2, with limited articulation and orientation to the pedestrian. The applicant will need to revise this elevation in order to meet the intention of this standard.

Planning Commission Discussion: The applicant submitted additional information addressing this criterion. (Exhibit J). The applicant proposes a pedestrian plaza with additional streetscape amenities along the frontage of SW Langer Drive and the apartment complex. These include a different colored sidewalk treatment, trees, benches, concrete

planter boxes, and a short wall. This will bring activity to the front of the area and will break up the building façade on the street facing elevation.

The applicant noted in their testimony that the street facing elevation of building 1 had different fenestration, but was not shown on the original plans. The additional design elements satisfy the condition with respect to building 1.

FINDING: Based on the above analysis and the additional information supplied at the hearing with Exhibit J, the applicant meets this criterion.

V. APPLICABLE CODE PROVISIONS

The applicable zoning district standards are identified in Chapter 16.22 below.

A. <u>Division II– Land Use and Development</u>

The applicable provisions of Division II include: Chapter 16.22 - COMMERCIAL LAND USE DISTRICTS

16.22.010 - Purpose

C. Retail Commercial (RC) - The RC zoning district provides areas for general retail and service uses that neither require larger parcels of land, nor produce excessive environmental impacts as per Division VIII.

Staff Analysis: The site is zoned Retail-Commercial, (RC) and provides "areas of general retail and service uses that neither require larger parcels of land, nor produce excessive environmental impacts as per Division VIII." The site, approximately 13.26 acres in total on one tax lot, holds the Sherwood Plaza, a multi-tenant single story retail outlet as well as a stand-alone fast food restaurant, a sit down restaurant, a single story office building and a small drive up coffee stand and associated parking. The applicant proposes to add multi-family housing on the remaining 3.43 acres of the site, which would be permitted within this zone, so long as it is clearly secondary to the primary retail commercial use of the property.

FINDING: Based on the above analysis, the applicant meets this criterion.

16.22.020 - Uses

Multi-family housing, subject to the dimensional requirements of the High Density Residential (HDR) zone in 16.12.030 when located on the upper floors, in the rear of, or otherwise clearly secondary to commercial buildings

Staff Analysis: According to the table, multi-family residential uses are permitted outright within the zone so long as they are "otherwise clearly secondary to the commercial building." Since the commercial buildings are single story and pre-existing, the applicant does not propose to add residential apartments atop the existing buildings but utilize a vacant portion of the site behind or in the rear of the commercial property.

The applicant submitted a traffic study with this land use application identifying 1,517 pm peak hour trips generated from the commercial uses on the site. (See applicant's traffic

study, Exhibit A, prepared by Kittelson and Associates. In this same study, they estimated that the 82 unit multi-family development would generate an additional 545 net new weekday daily trips, a much smaller proportion than the commercial activity and the vehicular trip activity.

The commercial portion of the site takes up approximately 75 % of the overall site area in compared to the residential area of the multifamily. Additionally, the multifamily development is clearly secondary as to the amount of frontage visible on SW Langer Drive.

FINDING: Based on the above discussion, the applicant meets this criterion.

evelopment Standard per Residential Zone (tab	ie)
HDR Dimensional Standard	In Feet
Two or Multi-Family: for the first 2 units	8,000 sq. ft.
Multi-family, each add. Unit after first 2	1,500 sq. ft.
Minimum lot width at front property line	25
Minimum lot width at building line-	60
Lot Depth	80
Max Height	40 or 3 stories
Setbacks- Multi-family	
Front Yard	14
Interior side yard	
Over 24 ft. in height	See § 16.68- Infill
Rear Yard	20

16.12.030. - Residential Land Use Development Standards C. Development Standard per Residential Zone (table)

1. Lot Dimensions

Staff Analysis: The proposed development is located within the RC zone and subject to the High Density Residential (HDR) dimensional standards for multi-family development. The HDR designation allows for a density of 16.8 to 24 units. The residential area is 3.47 acres and the housing density will be between 57 and 82 units. The applicant has proposed the maximum density for this site.

The building and all other structures must meet the dimensional standards outlined in the Sherwood Zoning and Development Code (SZDC). The minimum lot width at the front property line is required to be 25 feet and the minimum lot width at the building line is required to be 60 feet. The minimum lot depth is 80 feet. The subject property is 565 feet wide at the northern frontage and at least 718 feet deep, thus clearly exceeding the minimum required dimensions.

The first two multifamily units are required to have 8,000 square feet with each additional unit requiring 1,500 square feet of area. The applicant proposes 82 units, using the first two units at 8,000 square feet and then the remaining 80 units require an additional 120,000 for a total of 128,000 square feet or a minimum of 2.94 acres. The vacant area designated for the housing units are 3.43 acres.

FINDING: Based on the above discussion, the lot dimension standards are met.

2. Setbacks

Staff Analysis: As discussed earlier, the northern setback is the front of the site, which requires a 14 foot setback, the southern property line is the rear setback and requires 20 feet and the side yard setbacks are required to meet Chapter 16.68-Infill because the buildings are all over 24 feet in height which will be further discussed below. The applicant's plans show the front yard setback to be 14 feet and rear yard setback to be 20 feet. (Exhibit A, applicant's site plan Sheet A1.01 and Sheet A1.02)

FINDING: The front and rear setback requirements are met. The side yard setbacks will be discussed below.

16.68.030 - Building Design on Infill Lots

B. Interior Side Setback and Side Yard Plane. When a structure exceed twenty four (24) feet in height:

1. The minimum interior side setback is five (5) feet, provided that elevations or portions of elevations exceeding twenty four (24) feet in height shall be setback from interior property line(s) an additional one-half ($\frac{1}{2}$) foot for every one (1) foot in height over twenty four (24) feet (see example below); and

Staff Analysis: Three buildings are adjacent to the eastern side property line and subject to the side yard setback requirements. No other buildings are near any of the other side property lines. For this section, please refer to Exhibit F which assigns numbers to the buildings.

Building 2, (sheet A2.01), the tallest building is 36 feet tall, 12 feet above the 24 foot high threshold which requires six feet (12 feet/.5 foot) of additional setback beyond the 5 feet minimum. Thus, the side yard setback is eleven feet and the plans show an 11 foot setback.

Buildings 4 and 5, (sheet A2.03 and A2.05) are both 30 feet tall, 6 feet above the threshold which requires three feet of additional setback or 8 feet. The applicant shows these buildings 11 feet from the side property line. (Sheet A1.01).

2. All interior side elevations exceeding twenty four (24) feet in height shall be divided into smaller areas or planes to minimize the appearance of bulk to properties abutting the side elevation: When the side elevation of such a structure is more than 750 square feet in area, the elevation shall be divided into distinct planes of 750 square feet or less. For the purposes of this standard, a distinct plane is an elevation or a portion of an elevation that is separated from other wall planes, resulting in a recessed or projecting section of the structure that projects or recedes at least two (2) feet from the adjacent plane, for a length of at least six (6) feet. The maximum side yard plane may be increased by ten percent (10%) for every additional five (5) feet of side yard setback provided beyond the five (5) foot minimum.

Staff Analysis: The applicant shows the interior side elevations divided into smaller areas with distinct planes resulting in recessed or projecting sections at least six feet

long at different intervals on all of the buildings that face the residential development to the east. The recesses are at least 2 feet from the adjacent plane. (Sheet A1.02) **FINDING:** Based on the above discussion the applicant meets this criterion.

C. Height

The maximum height of structures in the HDR zone is 40 feet or three stories, whichever is less.

FINDING: All of the proposed buildings are under 40 feet. The tallest building is 36 feet tall. Buildings 2-6 are three stories. Building 1 is two stories. Therefore, the applicant meets this criterion.

16.58 Clear Vision and Fence Standards 16.58.010 Clear Vision Areas The following requirements shall govern clear vision areas:

2. In a commercial zone, the minimum distance shall be fifteen (15) feet, or at intersections including an alley, ten (10) feet.

Staff Analysis: There is one driveway where the clear vision areas could potentially be affected. The applicant has identified a 20 foot clear vision triangle on Sheet A1.01, showing that there will be no obstructions within the triangle, thus meeting this requirement.

FINDING: The proposed development does not include any new structures or proposed landscaping that would obstruct the clear vision areas that have been prescribed in Section 16.58. This criterion is satisfied by the proposed development.

B. <u>Division V- Community Design</u>

The applicable provisions of Chapter 5 include: 16.90 (Site Planning – addressed previously in this report), 16.92 (Landscaping), 16.94 (Off-street parking and Loading), and 16.96 (On-site Circulation). 16.98 (On-Site Storage)

16.92 Landscaping

16.92.010 - Landscaping Plan Required

All proposed developments for which a site plan is required pursuant to Section 16.90.020 shall submit a landscaping plan that meets the standards of this Chapter. All areas not occupied by structures, paved roadways, walkways, or patios shall be landscaped or maintained according to an approved site plan.

Staff Analysis: The applicant's materials contain a landscaping plan, identified as Sheets L1.1-L.4. Compliance with this section will be discussed below.

16.92.020 - Landscaping Materials

A. Type of Landscaping

Required landscaped areas shall include an appropriate combination of native evergreen or deciduous trees and shrubs, evergreen ground cover, and perennial plantings. Trees to be planted in or adjacent to public rights-of-way shall meet the requirements of this Chapter. Plants may be selected from the City's "Suggested Plant Lists for Required Landscaping

Manual" or suitable for the Pacific Northwest climate and verified by a landscape architect or certified landscape professional.

1. Ground Cover Plants

a. All of the landscape that is not planted with trees and shrubs must be planted in ground cover plants, which may include grasses. Mulch is not a substitute for ground cover, but is allowed in addition to the ground cover plants.

b. Ground cover plants other than grasses must be at least the four-inch pot size and spaced at distances appropriate for the plant species. Ground cover plants must be planted at a density that will cover the entire area within three (3) years from the time of planting.

2. Shrubs

a. All shrubs must be of sufficient size and number to be at full growth within three (3) years of planting.

b. Shrubs must be at least the one-gallon container size at the time of planting.

3. Trees

a. Trees at the time of planting must be fully branched and must be a minimum of two (2) caliper inches and at least six (6) feet in height.

b. Existing trees may be used to meet the standards of this chapter, as described in Section 16.92.020.C.2.

Staff Analysis: The landscape plan includes a combination of trees, shrubs and groundcover. The groundcover and shrub plantings are at least one gallon in size. The trees are at least 2" caliper. Proper installation and size of materials will be reviewed at the time of final inspection prior to occupancy of the buildings.

FINDING: Based on the above discussion, the applicant meets the criterion with respect to variety of plant materials, but full compliance cannot be realized until the final inspection by planning staff. The following condition is recommended to fully meet this standard.

RECOMMENDED CONDITION: Prior to final occupancy, ensure that all landscaping is installed per the approved landscape plan specifications.

B. Plant Material Selection and Preparation

1. Required landscaping materials shall be established and maintained in a healthy condition and of a size sufficient to meet the intent of the approved landscaping plan. Specifications shall be submitted showing that adequate preparation of the topsoil and subsoil will be undertaken.

2. Landscape materials should be selected and sited to produce a hardy and droughtresistant landscape area. Selection of the plants should include consideration of soil type, and depth, the amount of maintenance required, spacing, exposure to sun and wind, the slope and contours of the site, and compatibility with existing native vegetation preserved on the site.

Staff Analysis: Laura Antonson, a registered landscape architect prepared the landscape plan set for this project. She identified the variety of plants and indicated that they would meet the requirements of this Chapter and would be at full growth within 3 years of planting. The applicant provided a description of how the trees and plants should be planted along with the type of soil and amendment that would be suitable for these plants.

FINDING: Based on the above discussion, the applicant meets this criterion.

C. Existing Vegetation

1. All developments subject to site plan review per Section 16.90.020 and required to submit landscaping plans per this section shall preserve existing trees, woodlands and vegetation on the site to the maximum extent possible, as determined by the Review Authority, in addition to complying with the provisions of Section 16.142. (Parks, Trees and Open Space) and Chapter 16.144 (Wetland, Habitat, and Natural Resources).

Staff Analysis: There are existing lodgepole pines separating the residential and commercial use on site. The narrative indicates that they are proposing to remove eight of the 24 pines onsite. The applicant does not explain why they need to be removed for development.

In contrast, the landscape plan, L1.1, shows that 31 trees need to be removed for development. The applicant has not conducted a proper inventory as described in Chapter 16.142, which will be discussed further within this report.

FINDING: Based on the above discussion, the applicant has not provided a clear description on the landscape plans and in the narrative which trees are to be retained or removed for development and a tree inventory conducted by an arborist describing the condition of the trees.

RECOMMENDED CONDITION: Prior to final site plan approval, submit plans that indicate the correct number of trees to be removed or retained, the condition of the trees and if necessary, the reason for their removal.

2. Existing vegetation, except those plants on the Nuisance Plants list as identified in the "Suggested Plant Lists for Required Landscaping Manual" may be used to meet the landscape standards, if protected and maintained during the construction phase of the development.

a. If existing trees are used, each tree six (6) inches or less in diameter counts as one (1) medium tree.

b. Each tree that is more than six (6) inches and up to nine (9) inches in diameter counts as two (2) medium trees.

c. Each additional three (3) inch diameter increment above nine (9) inches counts as an additional medium tree.

Staff Analysis: As discussed above, staff is unable to discern the appropriate number of trees to be retained and removed and as a result unable to calculate these provisions.

FINDING: Based on the above criterion, the applicant does not meet the standard, but may be able to do so by meeting the previous condition stated above.

D. Non-Vegetative Features

1. Landscaped areas as required by this Chapter may include architectural features interspersed with planted areas, such as sculptures, benches, masonry or stone walls, fences, rock groupings, bark dust, semi-pervious decorative paving, and graveled areas.

2. Impervious paving shall not be counted toward the minimum landscaping requirements unless adjacent to at least one (1) landscape strip and serves as a pedestrian pathway.

3. Artificial plants are prohibited in any required landscaped area.

Staff Analysis: The applicant describes the southernmost play area as containing play equipment within the landscaped open space area, which is permitted. The applicant has not counted any impervious area within the required open space areas with the exception of the sideway within southern play area which serves as a pedestrian pathway from the parking lot. No artificial plants are proposed.

FINDING: Based on above discussion, the applicant meets this criterion.

16.92.030 - Site Area Landscaping and Perimeter Screening Standards A. Perimeter Screening and Buffering

1. Perimeter Screening Separating Residential Zones:

A minimum six-foot high sight-obscuring wooden fence, decorative masonry wall, or evergreen screen, shall be required along property lines separating single and two-family uses from multi- family uses, and along property lines separating residential zones from commercial, institutional/public or industrial zones subject to the provisions of Chapter 16.48.020 (Fences, Walls and Hedges).

- a. For new uses adjacent to inventoried environmentally sensitive areas, screening requirements shall be limited to vegetation only to preserve wildlife mobility.
- b. The required screening shall have breaks, where necessary, to allow pedestrian access to the site. The design of the wall or screening shall also provide breaks or openings for visual surveillance of the site and security.
- c. Evergreen hedges used to comply with this standard shall be a minimum of thirtysix (36) inches in height at maturity, and shall be of such species, number and spacing to provide the required screening within one (1) year after planting.

Planning Commission Discussion: A central break in the fence on the eastern side of the property would be located between the garages on the adjoining property and in between the covered parking of this Sherwood Plaza development, creating a safety concern for pedestrians. The Commission discussed moving the break further north near the trash enclosure but that would be close to SW Langer Drive and make the break in the fence unnecessary as pedestrians could then walk a short distance to Langer Drive and go around the fence. Additionally, the applicant did not want to include a break in the fence because of overall security concerns. The Commission approved removing this requirement.

Staff Analysis: The applicant proposes a six foot cedar fence along the eastern boundary and most of the southern boundary, both of which are adjacent to existing residential developments. At the southwest corner of the site, there are existing mature photinia shrubs that provide screening between developments.

The applicant does not propose a break in the fence between developments to allow pedestrian access to the site. Since the eastern property line is 720 feet long, a pedestrian pathway between the residential developments is warranted for better access to Sherwood Plaza and better pedestrian connectivity for the surrounding neighborhood.

FINDING: Based on the locational and safety concerns identified in the Planning Commission deliberation discussed above, the applicant is not required to satisfy this criterion.

2. Perimeter Landscaping Buffer

a. A minimum ten (10) foot wide landscaped strip comprised of trees, shrubs and ground cover shall be provided between off-street parking, loading, or vehicular use areas on separate, abutting, or adjacent properties.

b. The access drives to a rear lots in the residential zone (i.e. flag lot) shall be separated from abutting property(ies) by a minimum of forty-two-inch sight-obscuring fence or a forty-two-inch to an eight (8) feet high landscape hedge within a four-foot wide landscape buffer. Alternatively, where existing mature trees and vegetation are suitable, Review Authority may waive the fence/buffer in order to preserve the mature vegetation.

3. Perimeter Landscape Buffer Reduction

If the separate, abutting property to the proposed development contains an existing perimeter landscape buffer of at least five (5) feet in width, the applicant may reduce the proposed site's required perimeter landscaping up to five (5) feet maximum, if the development is not adjacent to a residential zone. For example, if the separate abutting perimeter landscaping is five (5) feet, then applicant may reduce the perimeter landscaping to five (5) feet in width on their site so there is at least five (5) feet of landscaping on each lot.

Staff Analysis: The applicant has indicated within their narrative that they would be providing a fence along the eastern and southern property line. The applicant also provides for at least ten feet of landscaping around the perimeter of the site. It is still unclear whether the majority of the lodgepole pines will remain, but regardless, the landscape plan shows adequate perimeter landscaping on the western boundary as well. The applicant proposes to landscape the entire 11 foot wide area between the fence and the buildings to the east. The applicant does not propose a reduction.

FINDING: Based on the above discussion, the applicant meets this criterion.

B. Parking Area Landscaping

1. Purpose

The standard is a landscape treatment that uses a combination of trees, shrubs, and ground cover to provide shade, storm water management, aesthetic benefits, and screening to soften the impacts of large expanses of pavement and vehicle movement. It is applied to landscaped areas within and around the parking lot and loading areas.

- 2. Definitions
- a. Parking Area Landscaping: Any landscaped area on the site that is not required as perimeter landscaping <u>§ 16.92.030</u> (Site Landscaping and Screening).
- b. Canopy Factor
- (1) Landscape trees are assigned a canopy factor to determine the specific number of required trees to be planted. The canopy factor is calculated based on the following formula:

Canopy Factor = Mature Height (in feet) × Canopy Spread (in feet) × Growth Rate Factor × .01

- (2) Growth Rate Factor: The growth rate factor is three (3) for fast-growing trees, two (2) for medium growing trees, and one (1) for slow growing trees. The growth rate of a tree is identified in the "Suggested Plant Lists for Required Landscaping Manual."
- 3. Required Landscaping

There shall be at least forty-five (45) square feet parking area landscaping for each parking space located on the site. The amount of required plant materials are based on the number of spaces as identified below.

Staff Analysis: The applicant proposes 139 spaces which requires 6,255 square feet of parking area landscaping. The applicant proposes 14 landscaped planters totaling 6,354 square feet of parking area landscaping interior to the parking area that comply with the spacing requirements.

4. Amount and Type of Required Parking Area Landscaping

a. Number of Trees required based on Canopy Factor

Small trees have a canopy factor of less than forty (40), medium trees have a canopy factor from forty (40) to ninety (90), and large trees have a canopy factor greater than ninety (90);

(1) Any combination of the following is required:

- (i) One (1) large tree is required per four (4) parking spaces;
- (ii) One (1) medium tree is required per three (3) parking spaces; or
- (iii) One (1) small tree is required per two (2) parking spaces.
- (iv) At least five (5) percent of the required trees must be evergreen.

(2) Street trees may be included in the calculation for the number of required trees in the parking area.

Staff Analysis: The applicant proposes 38 trees onsite to meet the parking area landscaping requirements. The applicant has provided 25 large trees to account for 100 parking spaces and 14 medium trees to account for 42 parking spaces. The applicant has included enough trees per parking space and provided details as to which trees are designated medium or large on the plan set. The applicant proposes two evergreen trees, or 5 % of the required total.

FINDING: Based on the above discussion the applicant meets this standard.

b. Shrubs:

(1) Two (2) shrubs are required per each space.

(2) For spaces where the front two (2) feet of parking spaces have been landscaped instead of paved, the standard requires one (1) shrub per space. Shrubs may be evergreen or deciduous.

Staff Analysis: The applicant proposes 300 shrubs for 97 parking spaces, nearly three per space and 160 shrubs for the 42 spaces that require an additional shrub per space. The applicant proposes 460 shrubs in total.

FINDING: Based on the above discussion the applicant meets this standard.

c. Ground cover plants:

(1) Any remainder in the parking area must be planted with ground cover plants.(2) The plants selected must be spaced to cover the area within three (3) years. Mulch does not count as ground cover.

Staff Analysis: The applicant proposes to cover the remaining unpaved area with ground cover and has noted that the selected plants will be able to cover the area within three years.

FINDING: Based on the above discussion, the applicant meets this criterion.

- a. Individual landscaped areas (islands) shall be at least ninety (90) square feet in area and a minimum width of five (5) feet and shall be curbed to protect the landscaping.
- b. Each landscape island shall be planted with at least one (1) tree.
- c. Landscape islands shall be evenly spaced throughout the parking area.
- d. Landscape islands shall be distributed according to the following:

(2) Multi or mixed-uses, institutional and commercial uses: one (1) island for every ten (10) contiguous parking spaces.

e. Storm water bio-swales may be used in lieu of the parking landscape areas and may be included in the calculation of the required landscaping amount.

Staff Analysis: The applicant has provided landscape islands that are spaced to provide for at least one island for every ten contiguous parking spaces. The fourteen planter islands each contain a tree within each landscape island that is at least 90 square feet and 5 feet wide with curbs to protect the landscaping. The applicant has spaced the landscaping appropriately throughout the site.

FINDING: Based on the above discussion, this criterion is met.

C. Screening of Mechanical Equipment, Outdoor Storage, Service and Delivery Areas

All mechanical equipment, outdoor storage and manufacturing, and service and delivery areas, shall be screened from view from all public streets and any adjacent residential zones. If unfeasible to fully screen due to policies and standards, the applicant shall make efforts to minimize the visual impact of the mechanical equipment. **Staff Analysis:** According to the applicant, they do not propose any outdoor storage or mechanical equipment.

FINDING: Based on the above discussion, this criterion is not applicable.

D. Visual Corridors

Except as allowed by subsection 6. above, new developments shall be required to establish landscaped visual corridors along Highway 99W and other arterial and collector streets, consistent with the Natural Resources and Recreation Plan Map, Appendix C of the Community Development Plan, Part II, and the provisions of Chapter 16.142(Parks, Trees, and Open Space). Properties within the Old Town Overlay are exempt from this standard.

Staff Analysis: The northern property is adjacent to SW Langer, a collector and thus a visual corridor is required along the frontage. This will be discussed and conditioned further within this report under Chapter 16.142.

16.92.040 Installation and Maintenance Standards

A. Installation

All required landscaping must be in-ground, except when in raised planters that are used to meet minimum Clean Water Services storm water management requirements. Plant materials must be installed to current nursery industry standards. Plant materials must be properly supported to ensure survival. Support devices such as guy wires or stakes must not interfere with vehicular or pedestrian movement.

B. Maintenance and Mitigation of Landscaped Areas

1. Maintenance of existing non-invasive native vegetation is encouraged within a development and required for portions of the property not being developed.

2. All landscaping shall be maintained in a manner consistent with the intent of the approved landscaping plan.

3. Any required landscaping trees removed must be replanted consistent with the approved landscaping plan and comply with § 16.142, (Parks, Trees and Open Space).

C. Irrigation

The intent of this standard is to ensure that plants will survive the critical establishment period when they are most vulnerable due to lack of watering. All landscaped areas must provide an irrigation system, as stated in Option 1, 2, or 3.

1. Option 1: A permanent built-in irrigation system with an automatic controller installed.

2. Option 2: An irrigation system designed and certified by a licensed landscape architect or other qualified professional as part of the landscape plan, which provides sufficient water to ensure that the plants become established. The system

does not have to be permanent if the plants chosen can survive independently once established.

3. Option 3: Irrigation by hand. If the applicant chooses this option, an inspection will be required one (1) year after final inspection to ensure that the landscaping has become established.

Staff Analysis: The applicant's landscaping plans show the installation and maintenance standards for the proposed landscaping. An irrigation system will be used to ensure that the plants remain healthy. The applicant proposes a landscaping company to maintain the grounds and existing trees to be retained will remain protected during construction by fencing and erosion control inspections by city staff.

FINDING: Based on the above discussion, the applicant has met this criterion.

16.94 Off Street Parking and Loading

16.94.010 - General Requirements

E. Location

1. Residential off-street parking spaces:

a. Shall be located on the same lot or development as the residential use.

b. Shall not include garages or enclosed buildings with the exception of a parking structure in multifamily developments where three (3) or more spaces are not individually enclosed. (Example: Underground or multi-level parking structures).

Staff Analysis: The applicant proposes to add surface parking around the buildings and in the central area on the same residential lot. The applicant also proposes three separate garage structures but do not include the structured parking to satisfy the minimum parking requirements for the site. The applicant does not propose any on street parking.

F. Marking

All parking, loading or maneuvering areas shall be clearly marked and painted. All interior drives and access aisles shall be clearly marked and signed to show the direction of flow and maintain vehicular and pedestrian safety.

Staff Analysis: All of the parking will be marked with striping. The applicant shows a two lane drive aisle that is shown marked on the plans.

FINDING: Based on the above discussion the applicant meets this criterion.

G. Surface and Drainage

1. All parking and loading areas shall be improved with a permanent hard surface such as asphalt, concrete or a durable pervious surface. Use of pervious paving material is encouraged and preferred where appropriate considering soils, location, anticipated vehicle usage and other pertinent factors.

FINDING: The applicant proposes to use asphalt for the parking area. This criterion is met.

H. Repairs

Parking and loading areas shall be kept clean and in good repair. Breaks in paved surfaces shall be repaired. Broken or splintered wheel stops shall be replaced. Painted parking space boundaries and directional symbols shall be maintained in a readable condition.

FINDING: The site will be inspected before the Certificate of Occupancy is granted and will need to be in good condition and repair. After that, any necessary repairs would become a Code Compliance issue. Based on the discussion, the applicant has not met this criterion, but can do so by satisfying the following condition.

RECOMMENDED CONDITION: Prior to final occupancy, ensure that the parking and loading areas are in good repair, wheel stops are in good condition and the painted parking space boundaries and directional symbols are readable.

I. Parking and Loading Plan

An off-street parking and loading plan, drawn to scale, shall accompany requests for building permits or site plan approvals, except for single and two-family dwellings, and manufactured homes on residential lots. The plan shall show but not be limited to:

1. Delineation of individual parking and loading spaces and dimensions.

- 2. Circulation areas necessary to serve parking and loading spaces.
- 3. Location of accesses to streets, alleys and properties to be served, and any curb cuts.
- 4. Landscaping as required by Chapter 16.92.
- 5. Grading and drainage facilities.
- 6. Signing and bumper guard specifications.
- 7. Bicycle parking facilities as specified in Section 16.94.020.C.

8. Parking lots more than one (1) acre in size shall provide street-like features including curbs, sidewalks, and street trees or planting strips.

FINDING: The applicant prepared a parking plan that included the striping plan and dimensions. The specific criteria will be discussed within the applicable Code sections.

16.94.020 - Off-Street Parking Standards

A. Generally

Where square feet are specified, the area measured shall be the gross building floor area primary to the functioning of the proposed use. Where employees are specified, persons counted shall be those working on the premises, including proprietors, during the largest shift at peak season. Fractional space requirements shall be counted as a whole space. The Review Authority may determine alternate off - street parking and loading requirements for a use not specifically listed in this Section based upon the requirements of comparable uses

Table 1: Minimum and Maximum Parking Standards

Sherwood Plaza	Number of Units	Minimum Parking	
Apartments Unit Type	Proposed	Spaces Required	

Studio (1 per unit)	6	6	
One Bed (1.25 per unit)	41	51	
Two Bed (1.5 per unit)	29	44	
	6	11	
Three Bedroom (1.75			
per unit)			
Visitor Parking	112 parking	17	
(15 % additional)	spaces x 15%		

Staff Analysis: Parking standards for multi-family developments depend on the number of bedrooms in each apartment. The table above shows that 112 parking spaces are required for the apartments with an additional 15 % for visitor parking. In this case, 17 additional spaces are required for visitors.

The applicant has provided for 139 surface parking spaces onsite, exceeding the minimum required by 10 additional spaces. The applicant proposes three garage buildings over 1,100 square feet in side for additional parking for tenants, and not included in this calculation.

FINDING: Based on the above discussion, the applicant meets this criterion.

B. Dimensional and General Configuration Standards

1. Dimensions For the purpose of this Chapter, a "parking space" means a stall nine (9) feet in width and twenty (20) feet in length. Up to twenty five (25) percent of required parking spaces may have a minimum dimension of eight (8) feet in width and eighteen (18) feet in length so long as they are signed as compact car stalls.

Staff Analysis: The applicant's plans show 139 standard parking spaces. The applicant shows that there will be eighteen (18) compact parking spaces and 121 standard parking spaces. Up to 25 % of the minimum number of spaces may be compact so up to 32 spaces are allowed. Since the applicant proposes only 18 spaces as compact, this standard is met.

FINDING: Based on the above discussion, the applicant meets this criterion.

2. Layout

Parking space configuration, stall and access aisle size shall be of sufficient width for all vehicle turning and maneuvering. Groups of more than four (4) parking spaces shall be served by a driveway so as to minimize backing movements or other maneuvering within a street, other than an alley. All parking areas shall meet the minimum standards shown in the following table and diagram.

Staff Analysis: All of the parking spaces are at 90 degree angles to the drive aisles and according to Table 3, the minimum standard is 26 feet for the two way drive aisle. The applicant proposes a 26 foot wide two way drive aisle for the parking area.

FINDING: Based on the above discussion, the applicant meets this standard.

3. Wheel Stops

a. Parking spaces along the boundaries of a parking lot or adjacent to interior landscaped areas or sidewalks shall be provided with a wheel stop at least four (4) inches high, located three (3) feet back from the front of the parking stall as shown in the above diagram.

b. Wheel stops adjacent to landscaping, bio-swales or water quality facilities shall be designed to allow storm water runoff.

FINDING: The applicant shows wheel stops where they abut a sidewalk. Therefore, the applicant meets this criterion with respect to the site plan, but cannot fully comply with this requirement without the following condition.

RECOMMENDED CONDITION: Prior to receiving the Certificate of Final Occupancy, install wheel stops where they abut sidewalks or interior landscaping.

C. Bicycle Parking Facilities

1. General Provisions

a. Applicability. Bicycle parking spaces shall be provided for new development, changes of use, and major renovations, defined as construction valued at twenty-five (25) percent or more of the assessed value of the existing structure.

b. Types of Spaces. Bicycle parking facilities shall be provided in terms of short-term bicycle parking and long-term bicycle parking. Short-term bicycle parking is intended to encourage customers and other visitors to use bicycles by providing a convenient and readily accessible place to park bicycles. Long-term bicycle parking provides employees, students, residents, commuters, and others who generally stay at a site for at least several hours a weather-protected place to park bicycles.
c. Minimum Number of Spaces. The required total minimum number of bicycle parking spaces for each use category is shown in

Table 4, Minimum Required Bicycle Parking Spaces.

d. Minimum Number of Long-term Spaces. If a development is required to provide eight (8) or more required bicycle parking spaces in Table 4, at least twenty-five (25) percent shall be provided as long-term bicycle with a minimum of one (1) long-term bicycle parking space.

e. Multiple Uses. When there are two or more primary uses on a site, the required bicycle parking for the site is the sum of the required bicycle parking for the individual primary uses.

Staff Analysis: The applicant's site plan indicates that that the site will have both short and long term bike parking. The Code requires two bike spaces per ten auto spaces; and since over bike 8 spaces are required the applicant is required to provide additional long term bike spaces at a rate of 25 % of the total required.

In this case, the project has 139 vehicular parking spaces so the applicant is required to have at least 14 spaces with at least 25% or 4 spaces long term.

The applicant has included a covered area for six long term spaces near the southeast corner of the site and 12 short term spaces. Sheet A.1.04 shows the typical bike rack to be used on the site and the long term bike shelter located at the same location.

FINDING: Based on the above discussion, this criterion is met.

2. Location and Design.

a. General Provisions

(1) Each space must be at least two (2) feet by six (6) feet in area, be accessible without moving another bicycle, and provide enough space between the rack and any obstructions to use the space properly.

(2) There must be an aisle at least five (5) feet wide behind all required bicycle parking to allow room for bicycle maneuvering. Where the bicycle parking is adjacent to a sidewalk, the maneuvering area may extend into the right-of-way.
(3) Lighting. Bicycle parking shall be at least as well-lit as vehicle parking for security.

(4) Reserved Areas. Areas set aside for bicycle parking shall be clearly marked and reserved for bicycle parking only.

(5) Bicycle parking in the Old Town Overlay District can be located on the sidewalk within the right-of-way. A standard inverted "U shaped" or staple design is appropriate. Alternative, creative designs are strongly encouraged.

(6) Hazards. Bicycle parking shall not impede or create a hazard to pedestrians.

Parking areas shall be located so as to not conflict with vision clearance standards. b. Short-term Bicycle Parking

(1) Provide lockers or racks that meet the standards of this section.

(2) Locate inside or outside the building within thirty (30) feet of the main entrance to the building or at least as close as the nearest vehicle parking space, whichever is closer.

c. Long-term Bicycle Parking

(1) Provide racks, storage rooms, or lockers in areas that are secure or monitored (e.g., visible to employees or customers or monitored by security guards).

(2) Locate the outside bicycle parking spaces within one hundred (100) feet of the entrance that will be accessed by the intended users.

(3) All of the spaces shall be covered.

d. Covered Parking (Weather Protection)

(1) When required, covered bicycle parking shall be provided in one (1) of the following ways: inside buildings, under roof overhangs or awnings, in bicycle lockers, or within or under other structures.

(2) Where required covered bicycle parking is not within a building or locker, the cover must be permanent and designed to protect the bicycle from rainfall and provide seven-foot minimum overhead clearance.

(3) Where required bicycle parking is provided in lockers, the lockers shall be securely anchored.

Table 4: Minimum Required Bicycle Parking Spaces Residential Categories

• Multi-dwelling — 2 or 1 per 10 auto spaces.

FINDING: As discussed above, the applicant has satisfied the required short and long term parking requirement. The site is located near a sidewalk and there is adequate maneuverability for the bikes at this location. This criterion is met.

16.96 Onsite Circulation

16.96.010 - On-Site Pedestrian and Bicycle Circulation

A. Purpose

On-site facilities shall be provided that accommodate safe and convenient pedestrian access within new subdivisions, multi-family developments, planned unit developments, shopping centers and commercial districts, and connecting to adjacent residential areas and neighborhood activity centers within one-half mile of the development. Neighborhood activity centers include but are not limited to existing or planned schools, parks, shopping areas, transit stops or employment centers. All new development, (except single-family detached housing), shall provide a continuous system of private pathways/sidewalks.

Staff Analysis: The applicant propose private sidewalks for pedestrian circulation throughout the development and connecting with the other onsite commercial amenities at Sherwood Plaza and on SW Langer Drive. There are two access points within the development for vehicular connectivity.

FINDING: Based on the above analysis, the applicant meets this criterion.

16.96.020 Minimum - Residential standards

Minimum standards for private, on-site circulation improvements in residential developments:

A. Driveways

1. Single-Family: One (1) driveway improved with hard surface pavement with a minimum width of ten (10) feet, not to exceed a grade of 14%. Permeable surfaces and planting strips between driveway ramps are encouraged in order to reduce stormwater runoff.

2. Two-Family: One (1) shared driveway improved with hard surface pavement with a minimum width of twenty (20) feet; or two (2) driveways improved with hard surface pavement with a minimum width of ten (10) feet each. Permeable surfaces and planting strips between driveway ramps are encouraged in order to reduce stormwater runoff.

	Number required	Two Way Drive
Number of Units		
3—49	1	24 feet
50 or more	2	24 feet

3. Multi-Family: Improved hard surface driveways are required as follows:

Staff Analysis: The applicant proposes a total of 139 parking spaces that will be centrally located on site. Existing overhead utilities shall be relocated underground along the frontage of the development and beneath the existing easternmost driveway to the existing complex. The Applicant proposes to use an existing driveway that is 26 feet wide.

FINDING: Based on the above discussion, the applicant meets this criterion.

B. Sidewalks and Curbs

1. A private pathway/sidewalk system extending throughout the development site shall be required to connect to existing development, to public rights-of-way with or without improvements, to parking and storage areas, and to connect all building entrances to one another. The system shall also connect to transit facilities within five hundred (500) feet of the site, future phases of development, and whenever possible to parks and open spaces.

Staff Analysis: The applicant proposes a private sidewalk system extending throughout the development to the public rights of way and to the parking areas and open space. Although not proposed, the applicant has been conditioned earlier in this report to provide a paved pathway to the adjoining residential multifamily development to the east.

FINDING: Based on the above discussion, the applicant meets this criterion.

16.98.020 - Solid Waste Storage

All uses shall provide solid waste storage receptacles which are adequately sized to accommodate all solid waste generated on site. All solid waste storage areas and receptacles shall be located out of public view. Solid waste receptacles for multi-family, commercial and industrial uses shall be screened by six (6) foot high sight-obscuring fence or masonry wall and shall be easily accessible to collection vehicles.

Staff Analysis: The applicant provides for two trash enclosures, one at the southwestern corner of the site and one near the central eastern boundary between Buildings 3 and 5. Pride Disposal has reviewed and approved a revision to the applicant's proposal as evidenced by the letter and comments that they have provided and attached as Exhibit E.

FINDING: Based on the above discussion, this criterion is satisfied.

C. <u>Division VI - Public Improvements</u>

16.108– Streets

16.108.030.01 – Required Improvements

Except as otherwise provided, all developments containing or abutting an existing or proposed street, that is either unimproved or substandard in right-of-way width or improvement, shall dedicate the necessary right-of-way prior to the issuance of building permits and/or complete acceptable improvements prior to issuance of occupancy permits.

Staff Analysis: The subject property is bordered by SW Langer Drive to the north. The existing street has a 21-foot wide half-street paved street section with 5-foot wide curb tight sidewalk within a 33-foot wide half street right-of-way section. Standard for a 3 lane collector street is 24 feet of paved width for a half street section with a 5-foot wide landscape strip and 8-foot wide sidewalk within a 39-foot wide half street right-of-way section. The 21 feet of half street paved width with curb-tight sidewalk is consistent throughout this area.

The applicant does not propose additional streets or street improvements. However, the proposed development (82 new apartments) is anticipated to increase the pedestrian traffic and vehicular along the subject property frontage of SW Langer Drive and at the SW Langer Drive pedestrian crossing in front of the subject property west of the proposed development. The sidewalk ramps at the main driveway for the existing complex across from the Langer Access do not meet ADA standards.

The preliminary plans indicate that the new development will obtain access to SW Langer Drive via the easternmost driveway of the existing development. The existing driveway and sidewalk ramps located at the proposed access for the new development does not meet current Sherwood Engineering Department standards.

FINDING: Based on the above analysis, the applicant does not meet this criterion but can do so with the following conditions.

RECOMMENDED CONDITION: Prior to engineering approval, widen sidewalk to 8 feet of width and demonstrate or dedicate right-of-way to a 36-foot half street width along the frontage of SW Langer Drive from the eastern property line of the subject property through the driveway across from the SW Langer Drive/Langer Access intersection. The right-of-way dedication shall be recorded with Washington County prior to final city engineering approval of the public improvements. Street lighting will need to be relocated as necessary.

RECOMMENDED CONDITION: Prior to building permit approval, reconstruct the existing easternmost driveway to the complex to meet Sherwood Engineering Department standards.

RECOMMENDED CONDITION: Prior to building permit approval, reconstruct existing sidewalk ramp on east side of the existing driveway to the complex (across from the Langer Access road) to bring it in compliance with ADA standards.

16.108.040.03 - Underground Utilities

All public and private underground utilities, including sanitary sewers and storm water drains, shall be constructed prior to the surfacing of streets. Stubs for service connections shall be long enough to avoid disturbing the street improvements when service connections are made.

Staff Analysis: The City Engineer has indicated that there are overhead utilities to the site that require undergrounding.

FINDING: Based on the above discussion, the applicant has not met this criterion, but can do so with the following condition.

RECOMMENDED CONDITION: Prior to the issuance of building permits, the existing overhead utilities shall be relocated underground along the frontage of the development and beneath the existing easternmost driveway to the existing complex.

16.108.050.11-Transit Facilities

Developments along existing or proposed transit routes, as illustrated in Figure 7-2 in the TSP, shall be required to provide areas and facilities for bus turnouts, shelters, and other transit-related facilities to Tri-Met specifications. Transit facilities shall also meet the following requirements:

- 1. Locate buildings within 20 feet of or provide a pedestrian plaza at major transit stops.
- 2. Provide reasonably direct pedestrian connections between the transit stop and building entrances on the site.
- 3. Provide a transit passenger landing pad accessible to disabled persons (if not already existing to transit agency standards).
- 4. Provide an easement or dedication for a passenger shelter and underground utility connection from the new development to the transit amenity if requested by the public transit provider.
- 5. Provide lighting at a transit stop (if not already existing to transit agency standards).

Staff Analysis: There is an existing transit facility on SW Langer north and west near Sherwood Plaza. Tri-Met did not provide comments on the proposed development to indicate additional stops are needed.

FINDING: There is no evidence to suggest that any transit facilities are needed for the proposed development; therefore, this criterion is not applicable to the proposed development.

16.110 - Sanitary Sewers

Sanitary sewers shall be installed to serve all new developments and shall connect to existing sanitary sewer mains. Sanitary Sewers shall be constructed, located, sized and installed at standards consistent 16.110.

Staff Analysis: Currently, a public sanitary sewer main exists northeast of the subject property crossing SW Langer Drive from the east. There is also a private sanitary sewer within the subject property west of the portion to be developed. All surrounding properties are developed with public sanitary sewer service, therefore no public sanitary sewer main extension is required.

The preliminary plans indicate that the new development will connect to the existing public sanitary sewer within the neighboring property east of the subject property. No record of a public sanitary easement for this sewer can be found.

FINDING: Based on the above discussion, the applicant does not meet this criterion, but can do so with the following conditions.

RECOMMENDED CONDITION: Prior to engineering plan approval, the proposed development shall supply sanitary service to the development as needed meeting Sherwood Engineering standards.

RECOMMENDED CONDITION: Prior to engineering plan approval, if the developer desires to connect to the existing sanitary sewer within the neighboring property to the east, then the developer shall provide proof of or obtain and record a public sanitary

sewer easement over the public sanitary sewer within the property east of the subject property.

RECOMMENDED CONDITION: Prior to final occupancy, private sanitary sewer shall be installed in compliance with the current Oregon Plumbing Specialty Code.

RECOMMENDED CONDITION Prior to building permit approval, all public sanitary sewer infrastructure shall be designed to meet the City of Sherwood standards and be reviewed and approved by the Sherwood Engineering Department.

16.112– Water Supply

Water lines and fire hydrants conforming to City and Fire District standards shall be installed to serve all building sites in a proposed development in compliance with 16.112.

Staff Analysis: Currently there is a public water main existing within SW Langer Drive along the subject property frontage. No public water main extension is required, however some improvements may need to occur for placement of fire and domestic service for the development.

The preliminary plans indicate that the new development will connect to the existing public water line north of the development within SW Langer Drive.

FINDING: Although the water lines are already available to the site, the Fire Marshal has indicated that there is not enough information within the record to demonstrate that fire flows are met. Therefore, the following conditions are warranted for this development.

RECOMMENDED CONDITION: Prior to the issuance of building permits, the proposed development shall supply domestic, irrigation and fire water to the development as needed meeting Sherwood Engineering standards.

RECOMMENDED CONDITION: Prior to the issuance of any building permits, water flows calculations (domestic, irrigation and fire) shall be provided by the developer.

16.114 - Storm Water

Storm water facilities, including appropriate source control and conveyance facilities, shall be installed in new developments and shall connect to the existing downstream drainage system consistent with the Comprehensive Plan, the requirements of the Clean Water Services water quality regulations and section 16.114.

Staff Analysis: According to the City Engineer, a public storm sewer exists within SW Langer Drive along most of the subject property frontage. All surrounding properties are developed with public storm sewer service, therefore no public storm sewer main extension is required. Currently only a small portion of the existing impervious area within the subject property has water quality treatment.

The preliminary plans indicate that the new development will connect to the existing storm sewer north of the development within SW Langer Drive. : (Add to Analysis) The proposed development shall provide storm sewer service to the development as required to meet Clean Water Services, and the Sherwood Engineering standards.

RECOMMENDED CONDITION: Prior to engineering approval, the developer shall perform an analysis of the downstream storm sewer system in accordance with Clean Water Services standards.

RECOMMENDED CONDITION: The developer shall either remove and replace any downstream deficiencies in the existing storm sewer system or provide detention in a manner that the downstream system will have adequate capacity for this new development.

RECOMMENDED CONDITION The developer shall provide water quality treatment for all new impervious area constructed and any existing impervious area redeveloped unless otherwise approved by the City Engineer and Clean Water Services. Also some or all of the existing impervious area to remain undisturbed within the subject property shall have water quality treatment as required by Clean Water Services in accordance with their standards.

RECOMMENDED CONDITION: The developer shall replace the catch basin on the west side of the easternmost driveway and connect it to the existing public storm sewer system within SW Langer Drive or eliminate it if deemed unnecessary by City of Sherwood Engineering Department.

RECOMMENDED CONDITION: Private storm water runoff within the subject property shall be collected and conveyed in accordance with the current Oregon Plumbing Specialty Code.

16.116.010 - Fire Protection

When land is developed so that any commercial or industrial structure is further than 250 feet or any residential structure is further than 500 feet from an adequate water supply for fire protection, as determined by the Fire District, the developer shall provide fire protection facilities necessary to provide adequate water supply and fire safety. In addition capacity, fire flow, access to facilities and number of hydrants shall be consistent with 16.116.020 and fire district standards.

Staff Analysis: There is an existing fire hydrant within the subject property on the west side of the development. This fire hydrant appears to supply fire flow for the development. This fire hydrant is currently lacking a backflow assembly between the fire hydrant and the public water main.

Thomas Mooney, the TVFR Deputy Fire Marshal has provided comments within Exhibit C of this report that indicates that the development has not fully satisfied the fire protection requirements. This is not uncommon in that the District will typically issue comments that are intended to guide the applicant towards compliance as the construction drawings are finalized; however, given that the comments are not specific to the proposal the following conditions are warranted.

FINDING: Based on the above discussion, the applicant does not meet this standard but is able to do so by satisfying the following conditions.

RECOMMENDED CONDITION: Prior to the issuance of building permits, the applicant shall provide evidence in writing from the Fire Marshal that the requirements within his comments have been satisfied by the proposed development.

RECOMMENDED CONDITION: If on-site fire protection is required, install backflow protection meeting Sherwood Engineering Department standards.

RECOMMENDED CONDITION: The existing fire hydrant shall have backflow protection meeting Sherwood Engineering Department standards or be removed from service.

RECOMMENDED CONDITION: Prior to final occupancy, private water lines shall be installed in compliance with the current Oregon Plumbing Specialty Code.

RECOMMENDED CONDITION: Prior to issuance of a final engineering plan approval, all public water infrastructure shall meet City of Sherwood standards and be reviewed and approved by the Sherwood Engineering Department.

16.118.020 – Public and Private Utilities Standard

A. Installation of utilities shall be provided in public utility easements and shall be sized, constructed, located and installed consistent with this Code, Chapter 7 of the Community Development Code, and applicable utility company and City standards.

B. Public utility easements shall be a minimum of eight feet in width unless a reduced width is specifically exempted by the City Engineer.

- C. Where necessary, in the judgment of the City Manager or his designee, to provide for orderly development of adjacent properties, public and franchise utilities shall be extended through the site to the edge of adjacent property (ies).
- D. Franchise utility conduits shall be installed per the utility design and specification standards of the utility agency.
- E. Public Telecommunication conduits and appurtenances shall be installed per the City of Sherwood telecommunication design standards.
- F. Exceptions: Installation shall not be required if the development does not require any other street improvements. In those instances, the developer shall pay a fee in lieu that will finance installation when street or utility improvements in that location occur.

Staff Analysis: In this specific instance, the developer is proposing to connect to services at the property line.

FINDING: The proposed development includes the extension of some public utilities onto the site. It is in the public's interest to have access to the utilities for the purpose of maintenance. Therefore, the following condition is warranted with this proposal.

RECOMMENDED CONDITION: Prior to granting occupancy, the applicant shall provide an 8 foot public utility easement for the water meter and the FDC vault and assembly in conformance with City standards.

D. <u>Division VIII. Environmental Resources</u>

Chapter 16.142 - PARKS, TREES AND OPEN SPACES

16.142.020 - Multi-Family Developments

A. Standards

Except as otherwise provided, recreation and open space areas shall be provided in new multi-family residential developments to the following standards (townhome development requirements for open space dedication can be found in Chapter 16.44.B.8- Townhome Standards):

1. Open Space

A minimum of twenty percent (20%) of the site area shall be retained in common open space. Required yard parking or maneuvering areas may not be substituted for open space.

2. Recreation Facilities

A minimum of fifty percent (50%) of the required common open space shall be suitable for active recreational use. Recreational spaces shall be planted in grass or otherwise suitably improved. A minimum area of eight-hundred (800) square feet and a minimum width of fifteen (15) feet shall be provided.

3. Minimum Standards

Common open space and recreation areas and facilities shall be clearly shown on site development plans and shall be physically situated so as to be readily accessible to and usable by all residents of the development.

Staff Analysis: The applicant is required to have at least 20% of the site area for open space. The total site area is approximately 149,410 square feet and therefore 29,882 square feet is required for the multifamily development. The applicant provides approximately 33,317 square feet for open space. (See applicant's materials, sheet A1.02)

The applicant is also required to provide at least 50% of the required open space (29,882 square feet) for active recreational use. The applicant provides for an area in the southeastern corner of the site to be equipped with a play structure and park benches and several other areas that will be landscaped with grass and plantings that are just under 8,000 square feet. The open space areas area dispersed throughout the development and in close proximity to the different apartment buildings. However, the applicant does not provide the size of the individual open space areas to determine if the applicant has fully complied with this criterion.

FINDING: Based on the above discussion, the applicant has not met this criterion. Based on the amount of open space illustrated on the plans, it is feasible for the applicant to meet this criterion with the following condition.

RECOMMENDED CONDITION: Prior to final site plan approval, provide the calculations for the individual open space areas demonstrating compliance with Section 16.142.020.

16.142.040 - Visual Corridors A. Corridors Required New developments located outside of the Old Town Overlay with frontage on Highway 99W, or arterial or collector streets designated on Figure 8-1 of the Transportation System Plan shall be required to establish a landscaped visual corridor according to the following standards:

	Street	Minimum Corridor
3.	Collector	10 feet

B. Landscape Materials

The required visual corridor areas shall be planted as specified by the review authority to provide a continuous visual and/or acoustical buffer between major streets and developed uses. Except as provided for above, fences and walls shall not be substituted for landscaping within the visual corridor. Uniformly planted, drought resistant street trees and ground cover, as specified in <u>Section 16.142.060</u>, shall be planted in the corridor by the developer. The improvements shall be included in the compliance agreement. In no case shall trees be removed from the required visual corridor.

3. Establishment and Maintenance

Designated visual corridors shall be established as a portion of landscaping requirements pursuant to <u>Chapter 16.92</u>. To assure continuous maintenance of the visual corridors, the review authority may require that the development rights to the corridor areas be dedicated to the City or that restrictive covenants be recorded prior to the issuance of a building permit.

4. Required Yard

Visual corridors may be established in required yards, except that where the required visual corridor width exceeds the required yard width, the visual corridor requirement shall take precedence. In no case shall buildings be sited within the required visual corridor, with the exception of front porches on townhomes, as permitted in <u>Section</u> <u>16.44.010(E) (4) (c)</u>.

Staff Analysis: SW Langer is a designated collector. The applicant is required to provide a minimum visual corridor that is 10-feet wide along the site's frontage with SW Langer. The applicant has not shown the visual corridor on the plans, but has provided a landscape plan that shows landscaping that is varying in width between 14 and 28 feet. The proposed landscaping includes a combination of trees shrubs and ground cover along SW Langer Drive. The landscape plans call for a landscape maintenance company to maintain the landscaping. The plan also calls for an internal irrigation system.

FINDING: Based on the above discussion, the applicant meets the visual corridor criterion.

16.142.050 Trees Along Public Streets or on Other Public Property

16.142.050. Street Trees

A. Trees are required to be planted to the following specifications along public streets abutting or within any new development or redevelopment. Planting of such trees shall be a condition of development approval. The City shall be subject to the same standards for any developments involving City-owned property, or when constructing or reconstructing City streets. After installing street trees, the property owner shall be responsible for maintaining the street trees on the owner's property or within the right-of-way adjacent to the owner's property.

Staff Analysis: The applicant proposes six street trees to be located along the frontage of SW Langer Drive. Two of the trees are a Harlequin Glorybower and the other trees are Aristocrat Callery Pear. Neither of these trees are on the City's recommended street tree list. The applicant has not provided the tree canopy cover for these trees to know how far apart they should be planted either.

FINDING: Based on the above discussion, the applicant has not met this criterion but can do so by satisfying the following conditions.

RECOMMENDED CONDITION: Prior to final site plan approval, provide verification from a licensed landscape professional that the proposed trees are suitable for this location and are at appropriate distance apart based on the conditions of the site.

RECOMMENDED CONDITION: Prior to final site plan approval, provide plans that show street trees adequately placed along the frontage of the site.

B. Applicability

All applications including a Type II - IV land use review, shall be required to preserve trees or woodlands, as defined by this Section to the maximum extent feasible within the context of the proposed land use plan and relative to other codes, policies, and standards of the City Comprehensive Plan.

C. Inventory

1. To assist the City in making its determinations on the retention of trees and woodlands, land use applications including Type II - IV development shall include a tree and woodland inventory and report. The report shall be prepared by a qualified professional and must contain the following information:

Staff Analysis: The applicant has provided a limited tree inventory and has identified the majority of the trees to be removed onsite. However, the inventory does not show the reason for removal of the majority of the trees on site or the condition. The inventory contrasts with the narrative description of the trees to be removed

FINDING Based on the above discussion, the applicant has not met this standard but could do so by satisfying the following condition.

RECOMMENDED CONDITION: Prior to final site plan approval, provide a tree inventory with the condition of the trees, and the reason the applicant requests the tree's removal in order to assist the City in making its determinations on the retention of the trees.

3. Required Tree Canopy - Non-Residential and Multi-family Developments

Each net development site shall provide a variety of trees to achieve a minimum total tree canopy of 30 percent. The canopy percentage is based on the expected mature canopy of each tree by using the equation πr^2 to calculate the expected square footage of each tree. The expected mature canopy is counted for each tree even if there is an overlap of multiple tree canopies.

The canopy requirement can be achieved by retaining existing trees or planting new trees. Required landscaping trees can be used toward the total on site canopy required to meet this standard. The expected mature canopy spread of the new trees will be counted toward the required canopy cover. A certified arborist or other qualified professional shall provide an estimated tree canopy for all proposed trees to the planning department for review as a part of the land use review process.

	Commercial, Industrial, Institutional Public and Multi- family
Canopy Requirement	30%
Counted Toward the Canopy Requirement	
Street trees included in canopy requirement	No
Landscaping requirements included in canopy requirement	Yes
Existing trees onsite	Yes x2
Planting new trees onsite	Yes

FINDING: The applicant has not discussed compliance with this criterion, but the landscape plans indicate that there are many trees proposed for the site. The applicant could meet this criterion with the following condition.

RECOMMENDED CONDITION: Prior to final site plan approval, provide the tree canopy calculation that shows a minimum 30% tree canopy cover for the site.

16.146.020 - Noise Sensitive Uses

When proposed commercial and industrial uses do not adjoin land exclusively in commercial or industrial zones, or when said uses adjoin special care, institutional, or parks and recreational facilities, or other uses that are, in the City's determination, sensitive to noise impacts, then:

A. The applicant shall submit to the City a noise level study prepared by a professional acoustical engineer. Said study shall define noise levels at the boundaries of the site in all directions.

- B. The applicant shall show that the use will not exceed the noise standards contained in OAR 340-35-035, based on accepted noise modeling procedures and worst case assumptions when all noise sources on the site are operating simultaneously.
- C. If the use exceeds applicable noise standards as per subsection B of this Section, then the applicant shall submit a noise mitigation program prepared by a professional acoustical engineer that shows how and when the use will come into compliance with said standards.

Staff Analysis: It is not anticipated that there will be high levels of noise beyond what is expected in an urban area generated by the proposed multi-family use.

FINDING: As proposed, there will be no adverse impacts therefore this standard is met

16.148.010 - Vibrations

All otherwise permitted commercial, industrial, and institutional uses shall not cause discernible vibrations that exceed a peak of 0.002 gravity at the property line of the originating use, except for vibrations that last five (5) minutes or less per day, based on a certification by a professional engineer.

Staff Analysis: It is not anticipated that there will be high levels of vibration beyond what is expected in an urban area.

FINDING: There are not any expected adverse impacts therefore this standard is met.

16.150.010 – Air Quality

All otherwise permitted commercial, industrial, and institutional uses shall comply with applicable State air quality rules and statutes:

- A. All such uses shall comply with standards for dust emissions as per OAR 340-21-060.
- B. Incinerators, if otherwise permitted by Section 16.140.020, shall comply with the standards set forth in OAR 340-25-850 through 340-25-905.
- C. Uses for which a State Air Contaminant Discharge Permit is required as per OAR 340-20-140 through 340-20-160 shall comply with the standards of OAR 340-220 through 340-20-276.

Staff Analysis: It is not anticipated that there will be high levels of air pollution beyond what is expected in an urban area.

FINDING: There are not any expected adverse impacts therefore this standard is met.

16.152.010 - Odors

All otherwise permitted commercial, industrial, and institutional uses shall incorporate the best practicable design and operating measures so that odors produced by the use are not discernible at any point beyond the boundaries of the development site.

Staff Analysis: It is not anticipated that there will be high levels of odor or unusual beyond what is expected in an urban area.

FINDING: There are not any expected adverse impacts therefore this standard is met.

16.154.010 – Heat and Glare

Except for exterior lighting, all otherwise permitted commercial, industrial, and institutional uses shall conduct any operations producing excessive heat or glare entirely within enclosed buildings. Exterior lighting shall be directed away from adjoining properties, and the use shall not cause such glare or lights to shine off site in excess of one-half (0.5) foot candle when adjoining properties are zoned for residential uses.

Staff Analysis: The lighting plan provides a photometric lighting plan that demonstrates that the light at the property line is expected to be 0.5 foot candle or less.

FINDING: As demonstrated on the submitted plans, the proposed lighting will not shine off site in excess of 0.5 foot candle. This criterion is satisfied.

RECOMMENDATION

Based upon review of the applicant's submittal information, review of the code, agency comments and consideration of the applicant's submittal, staff finds that the requested approvals do not fully comply with the standards but can be conditioned to comply. Therefore, staff recommends **approval of File No: SP 16-04 with the recommended conditions below**.

VI. CONDITIONS OF APPROVAL

A. <u>General Conditions</u>

- 1. Compliance with the Conditions of Approval is the responsibility of the developer or its successor in interest.
- 2. This land use approval shall substantially comply with the submitted preliminary site plans dated March, 2016 prepared by Emerio Engineering except as indicated in the following conditions of the Notice of Decision. Additional development or change of use may require a new development application and approval.
- 3. The developer/owner/applicant is responsible for all costs associated with private/public facility improvements.
- 4. **This approval is valid for a period of two (2) years from the date of the decision notice.** Extensions may be granted by the City as afforded by the Sherwood Zoning and Community Development Code.
- 5. An on-going condition of the approval is that the site be maintained in accordance with the approved site plan. In the event that landscaping is not maintained, in spite of the assurances provided, this would become a code compliance issue.
- 6. The continual operation of the property shall comply with the applicable requirements of the Sherwood Zoning and Community Development Code and Municipal Code.

- 7. A temporary use permit must be obtained from the Planning Department prior to placing a construction trailer on-site.
- 8. This approval does not negate the need to obtain permits, as appropriate from other local, state or federal agencies even if not specifically required by this decision.

B. <u>Prior to issuance of grading or erosion control permits from the</u> <u>Building Department:</u>

- 1. Obtain City of Sherwood Building Department approval of grading plans.
- 2. Provide an Erosion and Sediment Control Plan that is consistent with the applicable requirements of CWS and or the DEQ for the duration of construction.

C. <u>Prior to Final Site Plan Approval:</u>

- 1. Submit the required final site plan review fee along with a brief narrative and supporting documents demonstrating how each of the final site plan conditions are met.
- 2. Submit plans that indicate the correct number of trees to be removed or retained, the condition of the trees and if necessary, the reason for their removal.
- 3. Provide the calculations for the individual open space areas demonstrating compliance with Section 16.142.020.
- 4. Provide verification from a licensed landscape professional that the proposed trees are suitable for this location and are at appropriate distance apart based on the conditions of the site.
- 5. Provide plans that show street trees adequately placed along the frontage of the site.
- 6. Provide a tree inventory with the condition of the trees, and the reason the applicant requests the tree's removal in order to assist the City in making its determinations on the retention of the trees.
- 7. Provide the tree canopy calculation that shows a minimum 30% tree canopy cover for the site.

D. Prior to Engineering Plan Approval,

1. The developer shall perform an analysis of the downstream storm sewer system in accordance with Clean Water Services standards.

- 2. The developer shall either remove and replace any downstream deficiencies in the existing storm sewer system or provide detention in a manner that the downstream system will have adequate capacity for this new development.
- 3. The developer shall provide water quality treatment for all new impervious area constructed and any existing impervious area redeveloped unless otherwise approved by the City Engineer and Clean Water Services. Also some or all of the existing impervious area to remain undisturbed within the subject property shall have water quality treatment as required by Clean Water Services in accordance with their standards.
- 4. All public water infrastructure shall meet City of Sherwood standards and be reviewed and approved by the Sherwood Engineering Department.
- 5. Design the pedestrian crossing striping that conforms to standards defined in Section 3b.18 (Crosswalk Markings) of the Manual on Uniform Traffic Control Devices. The pedestrian crossing striping shall include longitudinal lines parallel to the pedestrian traffic flow, and diagonal lines placed at 45 degree angle to the longitudinal lines.
- 6. Widen sidewalk to 8 feet of width and demonstrate or dedicate right-of-way to a 36-foot half street width along the frontage of SW Langer Drive from the eastern property line of the subject property through the driveway across from the SW Langer Drive/Langer Access intersection. The right-of-way dedication shall be recorded with Washington County prior to final city engineering approval of the public improvements. Street lighting will need to be relocated as necessary.
- 7. The proposed development shall supply sanitary service to the development as needed meeting Sherwood Engineering standards.
- 8. If the developer desires to connect to the existing sanitary sewer within the neighboring property to the east, then the developer shall provide proof or obtain and record a public sanitary sewer easement over the public sanitary sewer within the property east of the subject property.
- 9. The developer shall replace the catch basin on the west side of the easternmost driveway and connect it to the existing public storm sewer system within SW Langer Drive or eliminate it if deemed unnecessary by City of Sherwood Engineering Department.
- 10. Private storm water runoff within the subject property shall be collected and conveyed in accordance with the current Oregon Plumbing Specialty Code.

E. <u>Prior to Issuance of a Building Permit:</u>

1. Receive Sherwood Engineering Department approval of engineering plans for all public improvements and/or connections to public utilities (water, sewer, storm water, and streets).

- 2. Obtain approval from the Engineering Department for storm water treatment.
- 3. Obtain a Storm Water Connection Permit from Clean Water Services.
- 4. Obtain final site plan approval from the Planning Department.
- 5. Provide evidence in writing from the fire marshal that the applicant has submitted evidence demonstrating that the existing water lines will provide at least 20 psi of dedicated water service.
- 6. The applicant shall provide evidence in writing from the fire marshal that the requirements within his comments have been satisfied by the proposed development.
- 7. Relocate the existing overhead utilities underground along the frontage of the development and beneath the existing easternmost driveway to the existing complex.
- 8. All public sanitary sewer infrastructure shall be designed to meet the City of Sherwood standards and be reviewed and approved by the Sherwood Engineering Department.
- 9. The proposed development shall supply domestic, irrigation and fire water to the development as needed meeting Sherwood Engineering standards.
- 10. Water flows calculations (domestic, irrigation and fire) shall be provided by the developer.
- 11. The developer shall replace the catch basin on the west side of the easternmost driveway and connect it to the existing public storm sewer system within SW Langer Drive or eliminate it if deemed unnecessary by City of Sherwood Engineering Department.
- 12. Private storm water runoff within the subject property shall be collected and conveyed in accordance with the current Oregon Plumbing Specialty Code.
- 13. Reconstruct the existing easternmost driveway to the complex to meet Sherwood Engineering Department standards.
- 14. Reconstruct existing sidewalk ramp on east side of the existing driveway to the complex (across from the Langer Access road) to bring it in compliance with ADA standards

F. Prior to Final Inspection of the Building Official & Certificate of Occupancy:

- 1. Provide an 8 foot public utility easements for the water meter and the FDC vault and assembly in conformance with City standards.
- 2. All public improvements shall be competed, inspected and approved, as applicable, by the City, CWS, TVF & R, TVWD and other applicable agencies.

- 3. All agreements required as conditions of this approval must be signed and recorded.
- 4. All site improvements including but not limited to landscaping, parking and site lighting shall be installed per the approved final site plan and inspected and approved by the Planning Department.
- 5. All other appropriate department and agency conditions have been met.
- 6. Ensure that the parking and loading areas are in good repair, wheel stops are in good condition and the painted parking space boundaries and directional symbols are readable.
- 7. Install wheel stops where they abut sidewalks or interior landscaping.
- 8. Install the private sanitary sewer in compliance with the current Oregon Plumbing Specialty Code.
- 9. All public sanitary sewer infrastructure shall be designed to meet the City of Sherwood standards and be reviewed and approved by the Sherwood Engineering Department.
- 10. The proposed development shall provide storm sewer service to the development as required to meet Clean Water Services, and the Sherwood Engineering standards.
- 11. If onsite fire protection is required, install backflow protection meeting Sherwood Engineering standards.
- 12. The existing fire hydrant shall have backflow protection meeting Sherwood Engineering Department standards or be removed from service.
- 13. Private water lines shall be installed in compliance with the current Oregon Plumbing Specialty Code.
- 14. All public water infrastructure shall meet City of Sherwood standards and be reviewed and approved by the Sherwood Engineering Department.
- 15. Install a high visibility advanced pedestrian crossing warning signage and striping at the pedestrian crossing of Langer Drive between the Plaza Site driveway entrance and the Highway 99W right-in/right-out access road. Signage shall conform to standards defined in the Manual on Uniform Traffic Control Devices. Applicant's Engineer shall provide pedestrian crossing signage design drawings to the City for review and approval.
- 16. Ensure that all landscaping is installed per the approved landscape plan specifications.

G <u>On-going Conditions:</u>

1. An on-going condition of the approval is that the site be maintained in

accordance with the approved site plan. In the event that landscaping is not maintained, in spite of the assurances provided, this would become a code compliance issue.

VII. EXHIBITS

- A. Applicant's submitted land use application materials received on March 2, 2016
- B. Engineering comments dated June 21, 2016
- C. Clean Water Services comments dated June 13, 2016
- D. Tualatin Valley Fire & Rescue comments dated June 10, 2016
- E. Pride Disposal Company comments dated May 26, 2016
- F. Site Plan with Numbered Buildings 1-6
- G. Transportation information prepared by Kittelson and responses by DKS dated May and June 2016
- H. Photos of SW Langer Drive Frontage submitted by Garth Appanaitis, DKS Engineering on June 28, 2016
- I. Additional information submitted by Applicant, Emerio Design on June 28, 2016
- J. Additional Building Elevations submitted by Emerio Design on July 1, 2016
- K. Additional Site Plan with Easements submitted by Emerio Design on July 1, 21016
- L. Letter from Brian Shahum addressing Condition D.7, concerning contribution for signal relocation dated July 1, 2016



Exhibit J: Neighborhood Meeting Documentation



January 27, 2023

NeighborhoodMeeting Summary: Sherwood Plaza Partition and Zone ChangeMeeting Date:January 26, 2023Time:6:00 PMLocation:Marjorie Stewart Community Center21907 SW Sherwood Boulevard, Sherwood, OR 97140

The following serves as a summary of the Neighborhood Meeting process in accordance with the applicable City regulations. On January 12, 2023 property owners within 1,000 feet of the project site were sent notification of the planned land use application. This notification included the project description, the neighborhood meeting date, time, and location, and a map of the project location and vicinity area.

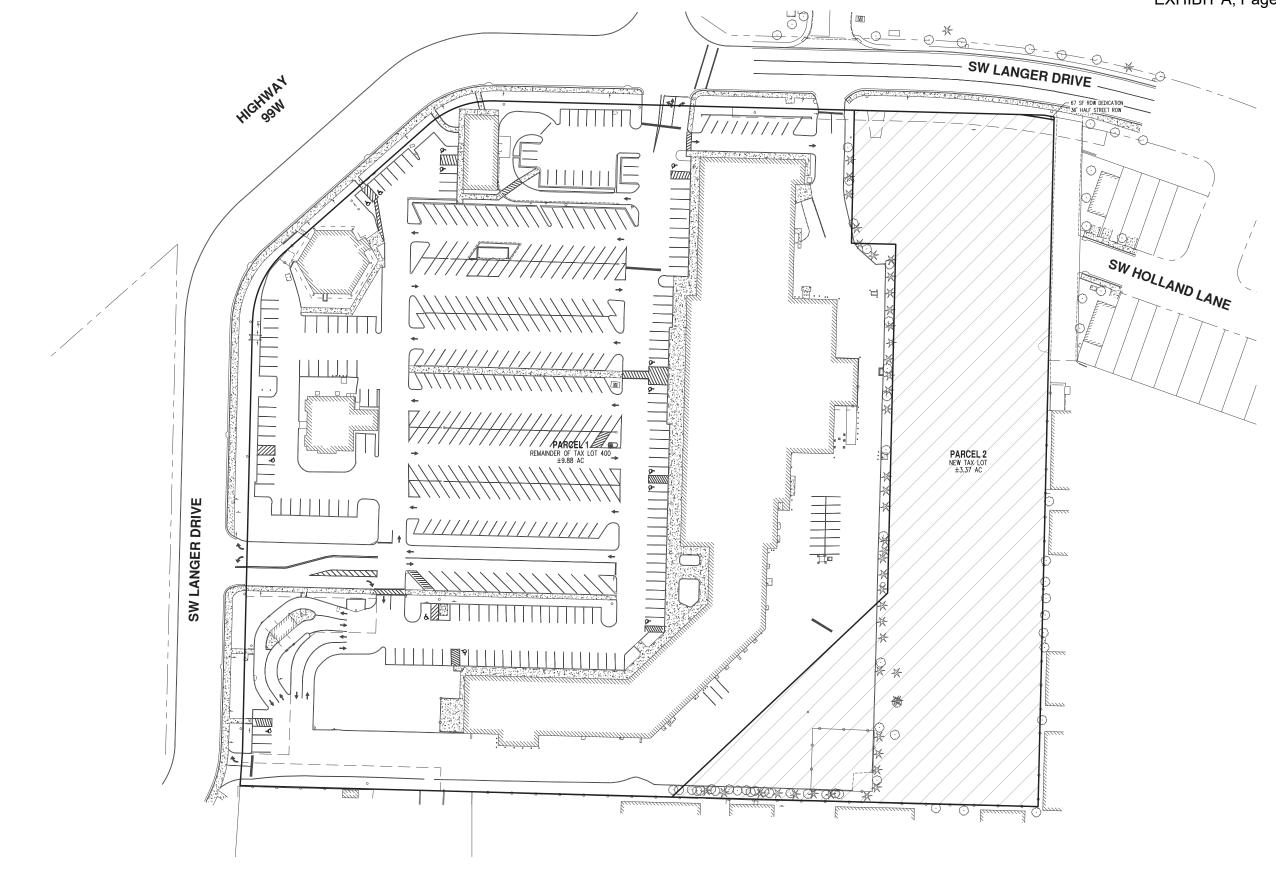
On January 26, 2023, Marie Holladay, and Darko Simic, PE from AKS Engineering & Forestry, LLC (on behalf of the Applicant) collaborated on an open forum and presentation to attendees. The forum lasted about 18 minutes and included an overview of the preliminary partition plan, existing and future site zoning, description and timeline of planned improvements, and a conceptual site plan of the future facilities.


One member of the public joined the meeting. Topics/questions discussed at the meeting are included in the table, below. At 6:18 PM, the meeting concluded. Affidavit and proof of mailed notice, materials presented at the meeting, and other required documentation is included with the land use application materials.

Topic/Question	Answer	
What does the owner plan to build if the	Multi-family housing.	
updated zoning is approved?		
Where will site access be taken from?	Access to the site will be taken from SW Langer	
	Drive; specific access and circulation	
	improvements will be determined through the	
	site plan review process.	
Are there limitations from the existing Retail	Yes, although the RC district allows residential	
Commercial (RC) district since multi-family	use at an equivalent density to the HDR district,	
housing is a permitted use currently?	the RC district requires commercial uses to be	
	built on the ground floor in conjunction with	
	any residential development. The configuration	
	of the property limits visibility, access, and site	
	layout for commercial business to thrive.	

Sincerely, AKS ENGINEERING & FORESTRY, LLC

Marie Holladay 12965 SW Herman Road, Suite 100 | Tualatin, OR 97062 P: 503.563.6151 | <u>www.aks-eng.com</u> | <u>HolladayM@aks-eng.com</u>



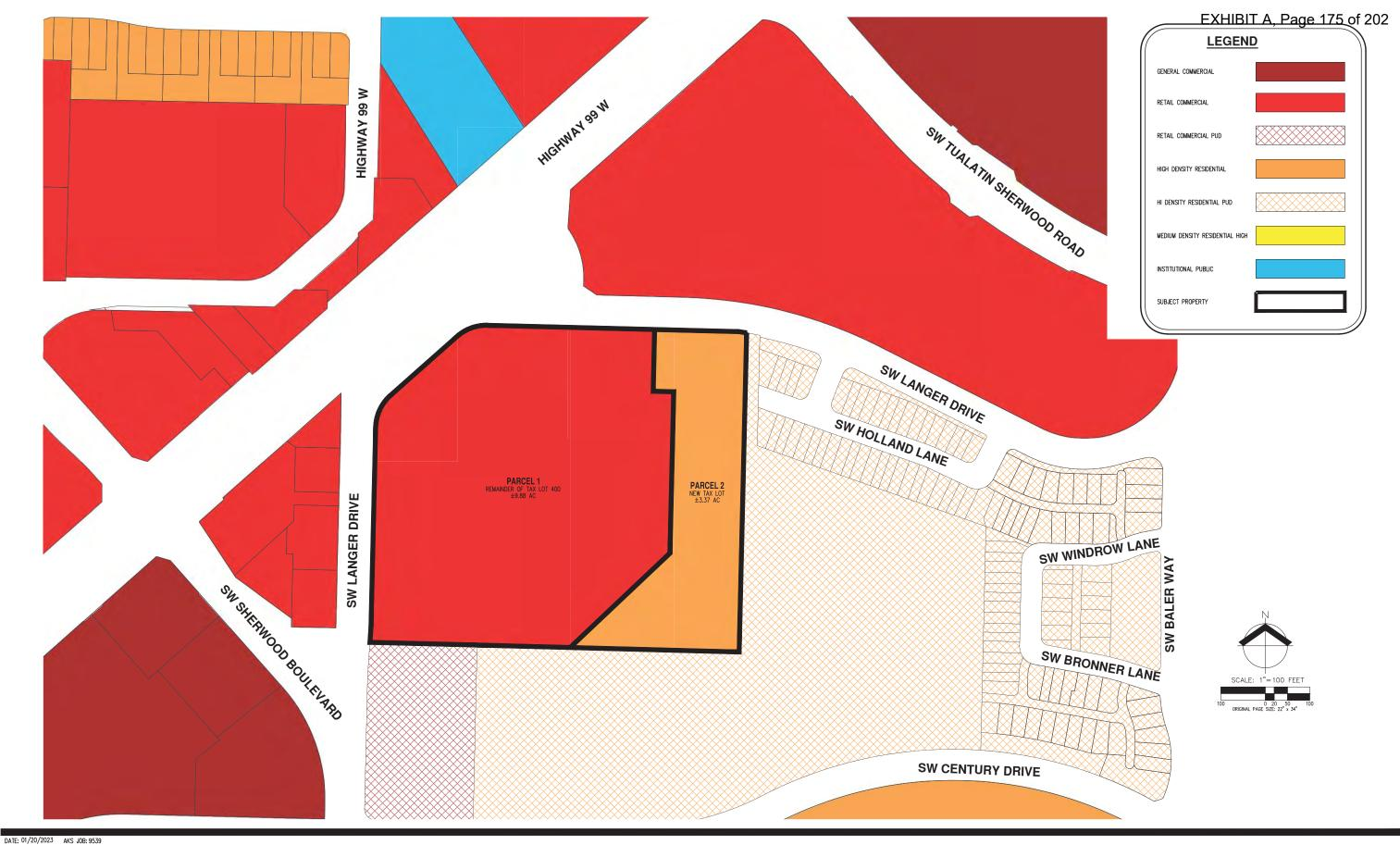


DATE: 01/18/2023 AKS JOB: 9539 AKS ENGINEERING & FORESTRY, LLC 12965 SW HERMAN RD, STE 100 TUALATIN, OR 97062 503.563.6151 WWW.AKS-ENG.COM

engineering · Ordinan over 2028=005;Exhibit 1 Forestry · PLANNAS · LANDS 2023 RCHITECTURE Page 203 of 239

PRELIMINARY SITE PARTITION SHERWOOD PLAZA PARTITION

EXHIBIT A, Page 174 of 202

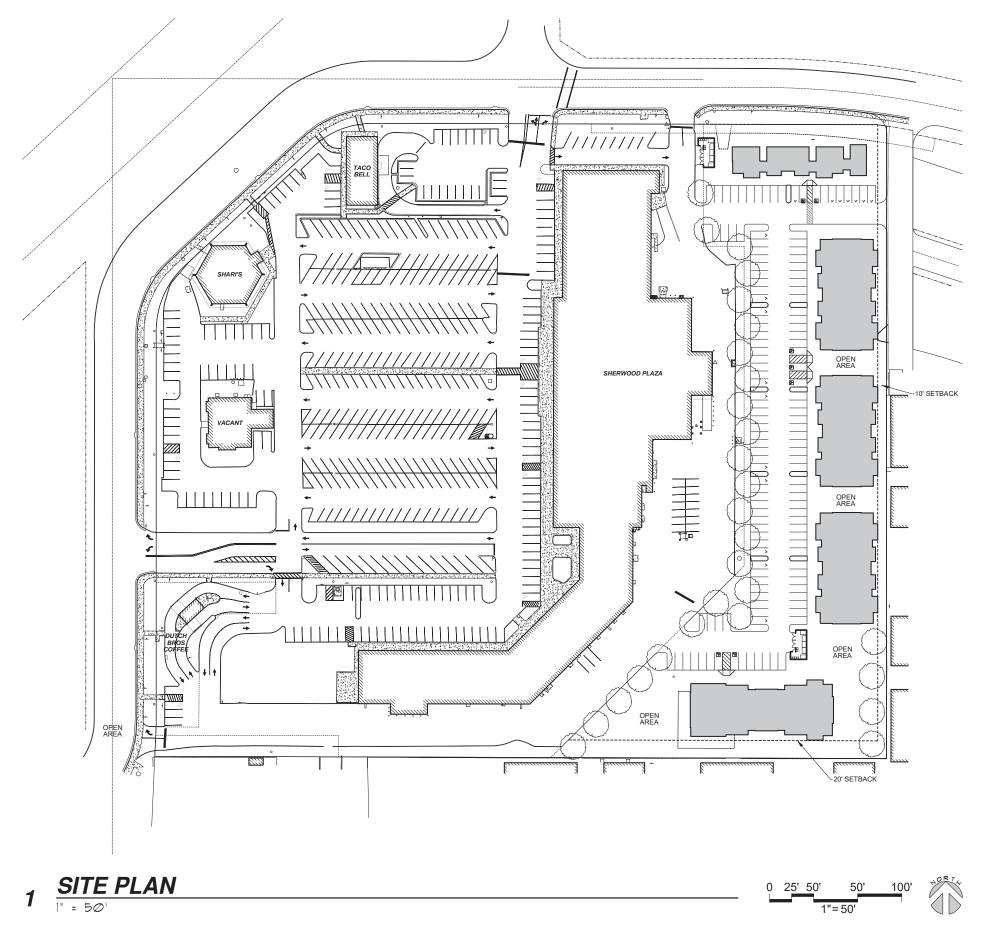


UPDATED SITE ZONING SHERWOOD PLAZA PARTITION

engineering · **Ordinan over 2028=8005**; Exhibit 1 FORESTRY · PLANNA; · ANDSA PERSON CHITECTURE

Page 204 of 239

AKS ENGINEERING & FORESTRY, LLC 12965 SW HERMAN RD, STE 100 TUALATIN, OR 97062 503.563.6151 WWW.AKS-ENG.COM



Ordinance 2023-005, Exhibit 1 May 16, 2023 Page 205 of 239

EXHIBIT A, Page 176 of 202



SHERWOOD PLAZA APARTMENTS HIGHWAY 99 AND SW LANGER DRIVE SHERWOOD, OREGON 97140

ргојест но. 2022 - 151
DATE: Ø1-23-2023 DRAWN BY :
CHECKED BY : FMS
REVISIONS
2022-151 9P6 / 9ite Plan 6
SP6



AKS ENGINEERING & FORESTRY, LLC

12965 SW Herman Road, Suite 100, Tualatin, OR 97062 P: (503) 563-6151 F: (503) 563-6152

ENGINEERING & FORESTRY

TRY OFFICES IN: TUALATIN, OR - VANCOUVER, WA - KEIZER, OR - BEND, OR

Sherwood Plaza Partition and Zone Change

January 27, 2023

6:00 p.m.

Neighborhood Meeting

Marjorie Stewart Community Center

21907 SW Sherwood Blvd, Sherwood, OR 97140

PLEASE PRINT CLEARLY

Printed Name	Full Mailing Address	Email Address	Phone #
BILLY – SUNFIELD LAKES APTS.	16100 SW CENTURY DRIVE, SHERWOOD, OR 97140	SFLMGR@AMCLLC.NET	(503) 625-3636

	Rental Agi	reement	
Rental Number:	MS2023.3		
Renter's Name:	Marie Holladay	AKS Enginge	eering & Forestry, LLC
Address:	12965 SW Herman Road, Ste. 100 Tualatin, OR 97062		
Contact (if different):			
Email:	holladaym@aks-eng.cc	om	
Phone:	503-563-6151	Tax ID:	NA
esident/NonProfit status:	non- resident, for profit		
Event:	Neighborhood Meeting		
Date(s):	1/26/2023	5:30pm - 7p	m
Rental Fee:	97.50 (Large Class Room, fp/nr, \$65/ hr for 1.25 hours))		
Space Deposit:	100.00 (deposit is fully refundable)		
Key Deposit:			
Total Amount:	272.50		
Due upon signing:	272.50		

Final Payment:

Due: At time of signing

Please note: Additional fees may be assessed to the renter following the event to cover costs of damage, time overages, facility cleaning and other instances outlined in Rental Guidelines & Regulations.

Date: 1/5/2023 **Renter Signature:** Printed name: MMPLE ESTRY, UC

Renter is required to review and sign Facility Rental Guidelines & Regulations document as a part of this rental agreement.

1

January 12, 2023



RE: NEIGHBORHOOD MEETING NOTICE City of Sherwood Land Use Application for a Zone Map Amendment

Dear Property Owner/Neighbor:

AKS Engineering & Forestry, LLC is holding an in-person neighborhood meeting regarding the potential submittal of a zone map amendment application. The property is located within the City of Sherwood, south of Highway 99W, along SW Langer Drive (Tax Lot 400 of Washington County Assessor's Map 2S 1 29CB). The ±13.2-acre site is zoned Retail Commercial (RC) and is improved with the Sherwood Plaza shopping mall and commercial entities. The ±3.3-acre east side of the property is currently vacant and envisioned for a zone change to High Density Residential (HDR) to site multi-family homes.

The purpose of this meeting is to provide a forum for the applicant and surrounding property owners/neighbors to review the preliminary plans and to provide feedback so that it may be considered before a land use application is submitted to the City of Sherwood. This meeting gives you the opportunity to share with us any special information you know about the property involved. We will attempt to answer questions which may be relevant to meeting development standards consistent with the City of Sherwood Zoning and Community Development Code.

You are invited to attend the meeting on:

January 26, 2023 at 6:00 PM Marjorie Stewart Community Center 21907 SW Sherwood Boulevard, Sherwood, OR 97140

Please note this meeting will be an informational meeting on preliminary plans. These plans may be altered prior to submittal of the application to the City of Sherwood. I look forward to discussing this project with you. If you have questions but will be unable to attend, please feel free to call me at 503-563-6151.

Sincerely,

AKS ENGINEERING & FORESTRY, LLC

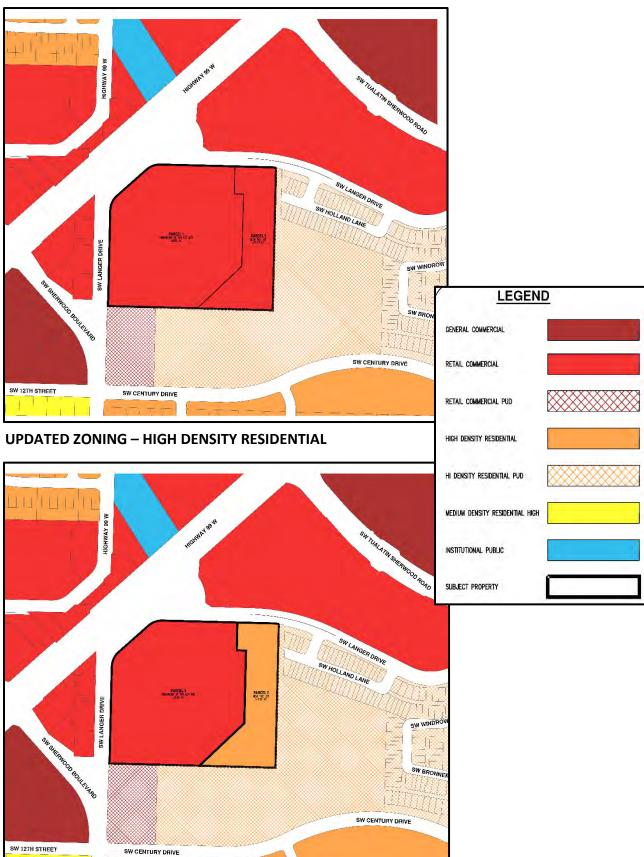
Marie Holladay

AKS ENGINEERING & FORESTRY, LLC

12965 SW Herman Road, Suite 100 | Tualatin, OR 97062 P: 503.563.6151 | www.aks-eng.com | HolladayM@aks-eng.com

Attached:

Existing and Updated Site Zoning Maps



EXISTING ZONING – RETAIL COMMERCIAL

Ordinance 2023-005, Exhibit 1 May 16, 2023 Page 209 of 239

Affidavit of Mailing

DATE: 01-12-2023

STATE OF OREGON

))

)

Washington County

13a ascoe, representative for the Sherwood Plaza Plan Map Amendment proposed I. development project do hereby certify that the attached notice to adjacent property owners and recognized neighborhood organizations that are within 1,000 feet of the subject project, was placed in a U.S. Postal receptacle on 01-12-2023

Representatives Name: Name of the Organization: AKS Engineering & Forestry, LLC

12965 SW Herman Road, Suite 100 Tualatin, OR 97062

Updatade 2029-005,252hibit 1 May 16, 2023 Page 210 of 239



Date of Production: 12/28/2022

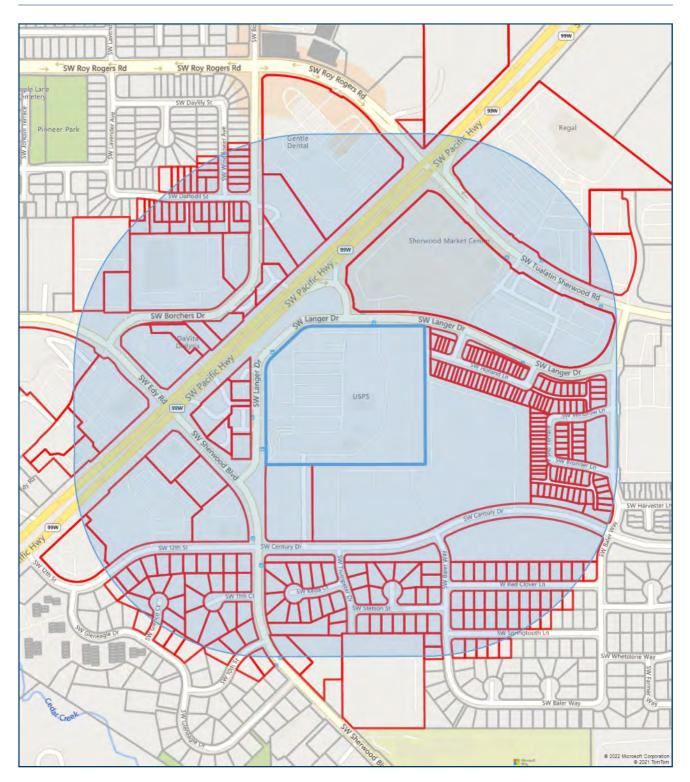
TERMS AND CONDITIONS OF INFORMATION REPORTS

IMPORTANT - READ CAREFULLY : AN INFORMATION REPORT IS NOT AN INSURED PRODUCT OR SERVICE OR A REPRESENTATION OF THE CONDITION OF TITLE TO REAL PROPERTY. IT IS NOT AN ABSTRACT, LEGAL OPINION, OPINION OF TITLE, TITLE INSURANCE COMMITMENT OR PRELIMINARY REPORT, OR ANY FORM OF TITLE INSURANCE OR GUARANTY. THE INFORMATION REPORT IS ISSUED EXCLUSIVELY FOR THE BENEFIT OF THE REQUESTOR, AND MAY NOT BE USED OR RELIED UPON BY ANY OTHER PERSON. THE INFORMATION REPORT MAY NOT BE REPRODUCED IN ANY MANNER WITHOUT FIRST AMERICAN TITLE'S PRIOR WRITTEN CONSENT. FIRST AMERICAN TITLE DOES NOT REPRESENT OR WARRANT THAT THE INFORMATION CONTAINED IN THE INFORMATION REPORT IS COMPLETE OR FREE FROM ERROR, AND THE INFORMATION THEREIN IS PROVIDED WITHOUT ANY WARRANTIES OF ANY KIND. AS-IS. AND WITH ALL FAULTS. AS A MATERIAL PART OF THE CONSIDERATION GIVEN IN EXCHANGE FOR THE ISSUANCE OF AN INFORMATION REPORT. REQUESTOR AGREES THAT FIRST AMERICAN TITLE'S SOLE LIABILITY FOR ANY LOSS OR DAMAGE CAUSED BY AN ERROR OR OMISSION DUE TO INACCURATE INFORMATION OR NEGLIGENCE IN PREPARING THE INFORMATION REPORT SHALL BE LIMITED TO THE GREATOR OF THE FEE CHARGED FOR THE INFORMATION REPORT OR \$15. REQUESTOR ACCEPTS THE INFORMATION REPORT WITH THIS LIMITATION AND AGREES THAT FIRST AMERICAN TITLE WOULD NOT HAVE ISSUED THE INFORMATION REPORT BUT FOR THE LIMITATION OF LIABILITY DESCRIBED ABOVE. FIRST AMERICAN TITLE MAKES NO REPRESENTATION OR WARRANTY AS TO THE LEGALITY OR PROPRIETY OF REQUESTOR'S USE OF THE INFORMATION CONTAINED IN THE INFORMATION REPORT.



1000 ft Buffer

16112 SW Langer Dr, Sherwood, OR 97140 Report Generated: 12/28/2022



The present data and maps are intended for informational purposes only. Some information has been procured from third-party sources and has not been independently verified. Individual parts are owned by their respective copyright owners and not by First American. First American Title Company makes no express or implied warranty respecting the information presented and assumes no

responsibility for errors or omissions.

2S129CC-04700 160859 Sw Red Clover Ln Llc Po Box 568 Lake Oswego, OR 97034

2S130DA-00400 99 & Eddy Llc 30 S Meridian St STE 1100 Indianapolis, IN 46204

2S129CA-05300 Carol & Leo Aguilera 16070 SW Langer Dr Sherwood, OR 97140

2S130AD-08400 Doaa Darraji & Safwan Yaseen 413 NW Evans St Sheridan, OR 97378

2S130AD-05500 Jillian & Michael Amaranthus 20733 SW Windflower Ave Sherwood, OR 97140

2S130DD-04800 Kyle Anderson 16535 SW 11th Ct Sherwood, OR 97140

2S129CA-17200 Arbor Terrace Hoa

2S129CA-17500 Arbor Terrace Hoa

,

2S129CA-17800 Arbor Terrace Hoa

2S129CA-18100 Arbor Terrace Hoa

> Ordinance 2023-005, Exhibit 1 May 16, 2023 Page 213 of 239

2S130DA-01900 3 By 3 Llc Po Box 2148 Milwaukee, WI 53201

2S129CC-04900 Colin & Nina Abbott 16159 SW Baler Way Sherwood, OR 97140

2S130AD-05900 Adriana Aguilar & Eros Minera 20756 SW Windflower Ave Sherwood, OR 97140

2S129B0-00500 Alpsherwood Llc Po Box 80488 Portland, OR 97280

2S129CC-03800 Amber Investments Llc 458 5th St Lake Oswego, OR 97034

2S130AD-04300 Pamela Andrews 16730 SW Daffodil St Sherwood, OR 97140

2S129CA-17300 Arbor Terrace Hoa

2S129CA-17600 Arbor Terrace Hoa

,

2S129CA-17900 Arbor Terrace Hoa

2S129CA-18200 Arbor Terrace Hoa EXHIBIT A, Page 184 of 202

2S130DA-00300 99 & Eddy Llc 30 S Meridian St STE 1100 Indianapolis, IN 46204

2S130AD-03500 Alta & Scott Adams 16606 SW Daffodil St Sherwood, OR 97140

2S130DD-05700 Joann Albrecht Po Box 643 Sherwood, OR 97140

2S129CC-05300 Joseph Alvarez 21546 SW Wallace PI Sherwood, OR 97140

2S129CA-12200 Jay & Stacie Anderson 21363 SW Baler Way Sherwood, OR 97140

2S129CA-17100 Arbor Terrace Hoa

,

,

,

2S129CA-17400 Arbor Terrace Hoa

2S129CA-17700 Arbor Terrace Hoa

2S129CA-18000 Arbor Terrace Hoa

2S129CA-18900 Arbor Terrace Hoa

2S129CA-19000 Arbor Terrace Hoa

2S129CA-08300 Asparro James & Janet Rev Trus 2 Via Optima Santa Fe, NM 87507

2S129CD-00200 Abdelmajid & Jill Badouli 17481 SW Fitch Ct Sherwood, OR 97140

2S130AD-04000 Lori & Martin Becker 15156 SW 107th Ter Portland, OR 97224

2S130DD-04100 Beymer-Dorn Enterprises Llc 8156 SW Woody End St Portland, OR 97224

2S130DD-05100 Beymer-Dorn Enterprises Llc 8156 SW Woody End St Portland, OR 97224

2S130DD-05400 Beymer-Dorn Enterprises Llc 8156 SW Woody End St Portland, OR 97224

2S129CA-02800 Blakeslee Properties Llc Po Box 1450 Sherwood, OR 97140

2S130AD-04600 Borica Gardens Llc 6701 Oakwood Pl Arlington, WA 98223

2S130DD-06000 Bruton Properties Llc 12855 SW 22nd St Beaverton, OR 97008 Ordinance 2023-005, Exhibit 1 May 16, 2023 Page 214 of 239 2S130DD-07300 Erin & Mark Ariza 21574 SW Glenco Ct Sherwood, OR 97140

2S129CA-11300 Asparro James & Janet Rev Trus 2 Via Optima Santa Fe, NM 87507

2S129CC-04400 Emmanuel & Mary Banful 16023 SW Red Clover Ln Sherwood, OR 97140

2S129CA-02900 Corrie Bergin 16089 SW Holland Ln Sherwood, OR 97140

2S130DD-04900 Beymer-Dorn Enterprises Llc 8156 SW Woody End St Portland, OR 97224

2S130DD-05200 Beymer-Dorn Enterprises Llc 8156 SW Woody End St Portland, OR 97224

2S129CB-00300 Big Sunfield Lakes Or Llc & Brookline 25 Brookline Aliso Viejo, CA 92656

2S129CA-07000 Katherine Blakeslee 16022 SW Holland Ln Sherwood, OR 97140

2S129CC-08600 Daniel & David Bradley 13525 SW 21st St Beaverton, OR 97008

2S130AD-05700 Stanley Cage 20700 SW Windflower Ave Sherwood, OR 97140 EXHIBIT A, Page 185 of 202

2S129CA-11600 Arndt Ronald C 2015 Trust 80395 Weiskopf La Quinta, CA 92253

2S130DD-07200 Brian & Rainy Aznoe 17500 SW Seiffert Rd Sherwood, OR 97140

2S130AD-14900 Gregorio & Rosa Barajas 20403 SW Borchers Dr Sherwood, OR 97140

2S129CC-01200 Joseph Berta & Megan Murphy 28000 S Western Ave UNIT 403 San Pedro, CA 90732

2S130DD-05000 Beymer-Dorn Enterprises Llc 8156 SW Woody End St Portland, OR 97224

2S130DD-05300 Beymer-Dorn Enterprises Llc 8156 SW Woody End St Portland, OR 97224

2S129CA-08900 Biskey Holly Rev Trust & Holly M & Brian Po Box 788 Sherwood, OR 97140

2S129CD-01000 Mary & William Bone 15862 SW Red Clover Ln Sherwood, OR 97140

2S129CA-04300 Jordana & Nathan Brumfield 16156 SW Holland Ln Sherwood, OR 97140

2S129CD-01600 Bich Cao 15929 SW Springtooth Ln Sherwood, OR 97140 2S129CD-01300 Nancy Carl 15934 SW Red Clover Ln Sherwood, OR 97140

2S129CA-11200 Jennifer & William Chaffin 15843 SW Century Dr Sherwood, OR 97140

2S130DA-01300 Chevron Usa Inc Po Box 285 Houston, TX 77001

2S129CA-02400 Grant & Lorna Cochran 11053 Bluff Creek Cir Anchorage, AK 99515

2S130DA-00200 Abrams Lloyd 907 Camino Santander Santa Fe, NM 87505

2S129CC-01500 Scott Cunningham 21635 SW Trumpeter Dr Sherwood, OR 97140

2S129CA-08100 Dario Nemecia S Survivors Trus 21240 SW Silo Ter Sherwood, OR 97140

2S130AD-05100 Cindy & John Davis 27545 NE Bell Rd Newberg, OR 97132

2S129CA-02500 Anna Denton 16123 SW Holland Ln Sherwood, OR 97140

2S129CA-04700 Dsm Properties Llc 22047 SW Fisk Ter Sherwood, OR 97140 Ordinance 2023-005, Exhibit 1 May 16, 2023 Page 215 of 239 2S130AD-05600 Felipe Carrillo & Octavia Delgado 20705 SW Windflower Ave Sherwood, OR 97140

2S129CA-08800 Stephen Chao 3075 SW 70th Ave Portland, OR 97225

2S130DA-01400 Chevron Usa Inc Po Box 285 Houston, TX 77001

2S129CA-05600 Amanda & Joshua Congdon 16044 SW Langer Dr Sherwood, OR 97140

2S129CC-00200 Ron Cornwell 16359 SW Keda Ct Sherwood, OR 97140

2S130AD-03100 Dahn Grover C & Kayce A Rev Li Po Box 666 Dubois, WY 82513

2S129CA-02300 Joseph Davenport 16141 SW Holland Ln Sherwood, OR 97140

2S129CC-01800 Jennifer Day 16220 SW Stetson St Sherwood, OR 97140

2S129CA-01600 Helen E Cain Living Trust 16195 SW Holland Ln Sherwood, OR 97140

2S129CC-01400 Christopher Mcbane 21607 SW Trumpeter Dr Sherwood, OR 97140 EXHIBIT A, Page 186 of 202 2S129CC-02000

Diane Cavaness 16172 SW Stetson St Sherwood, OR 97140

2S130DA-01200 Chevron Usa Inc Po Box 285 Houston, TX 77001

2S129CA-08400 Manikandan & Muthuvalli Chockalingam 751 W Aloe PI Chandler, AZ 85248

2S130DA-00100 Abrams Lloyd 907 Camino Santander Santa Fe, NM 87505

2S130AD-06000 Vito Cortese 15575 SW Nora Rd Beaverton, OR 97007

2S129CA-05000 Jonathan & Adrienne Dale 16096 SW Holland Ln Sherwood, OR 97140

2S129CC-00500 Deborah & Keith Davis 16443 SW Keda Ct Sherwood, OR 97140

2S129CA-11400 Pamela & Thomas Demonbrun 11026 SW Gram St Tualatin, OR 97062

2S129CC-01100 Charyl & Michael Dowdell 16370 SW Keda Ct Sherwood, OR 97140

2S130DA-00600 Dva Medical Llc 3130 NE Alameda Ter Portland, OR 97212 2S129CC-05200 Nathan Eberle 1330 SW 3rd Ave APT 807 Portland, OR 97201

2S129B0-00501 Enserv Llc 20945 SW Pacific Hwy Sherwood, OR 97140

2S129CA-10700 John & Linda Ezell 15804 SW Bronner Ln Sherwood, OR 97140

2S129CC-03400 Corey Fillner & Cory Capko 16038 SW Springtooth Ln Sherwood, OR 97140

2S129CA-09400 Jacob & Jessica Foust 21283 SW Silo Ter Sherwood, OR 97140

2S130AD-03700 Alissa Gaebe & Shirley Weber-Gaebe 16638 SW Daffodil St Sherwood, OR 97140

2S129CA-02000 Lisa Gaur 16163 SW Holland Ln Sherwood, OR 97140

2S130DA-01600 Double K Ventures Inc & Golden Arch Lp 8255 SW Hunziker Rd STE 101 Portland, OR 97223

2S129CC-03300 Gorman Louise R Liv Trust 16060 SW Springtooth Ln Sherwood, OR 97140

2S130DD-05900 Barbanas & Katie Grant 16710 SW 12th St Sherwood, OR 97140 Ordinance 2023-005, Exhibit 1 May 16, 2023 Page 216 of 239 2S130DD-07500 Richard & Sydney Edie 16667 SW Gleneagle Dr Sherwood, OR 97140

2S129CA-11700 Allison Erdman 15803 SW Century Dr Sherwood, OR 97140

2S129CC-03500 Bruce & Nicole Fabian 16016 SW Springtooth Ln Sherwood, OR 97140

2S129CC-06000 Bryan & Janine Fischer 21500 SW Trumpeter Dr Sherwood, OR 97140

2S130DA-02000 Kwan Oregon Llc Po Box 3637 Salem, OR 97302

2S129CA-09500 Jason & Amber Gardner 16227 SW 1st St Sherwood, OR 97140

2S130DD-03000 Gary Gibbons 16526 SW 10th St Sherwood, OR 97140

2S129CA-06800 Bo Gong 16003 SW Windrow Ln Sherwood, OR 97140

2S129CA-06200 Deborah Goto & Bryce Tani 21169 SW Baler Way Sherwood, OR 97140

2S129CA-02200 Jonathan Green & Carolyn Rash 16149 SW Holland Ln Sherwood, OR 97140 EXHIBIT A, Page 187 of 202

2S129CA-05100 Melissa & Zachariah Emmons 16084 SW Holland Ln Sherwood, OR 97140

2S129CA-03800 Ralph Eschenbach 20 Oakhill Dr Woodside, CA 94062

2S129CC-05700 Timothy Fallon 16243 SW Stetson St Sherwood, OR 97140

2S130DD-07100 Michael & Krystle Flagler 21538 SW Glenco Ct Sherwood, OR 97140

2S130AD-03600 Jennifer & Maria Bernal 16622 SW Daffodil St Sherwood, OR 97140

2S129CA-03500 Ryan Garry 16228 SW Holland Ln Sherwood, OR 97140

2S130DA-01700 Glpj Llc 59759 W Kappler Rd Saint Helens, OR 97051

2S129CA-06100 Juan Gonzalez 21157 SW Baler Way Sherwood, OR 97140

2S129CC-02400 Kevin & Michelle Grainey 16109 SW Baler Way Sherwood, OR 97140

2S129CC-05500 David & Michele Green 21519 SW Wallace PI Sherwood, OR 97140 2S130DA-01800 Green Tin Roof Llc Po Box 760 Yamhill, OR 97148

2S129CA-10100 Veronica Beasley-Grove & John Grove 416 W Athens Ave Clovis, CA 93611

2S129CC-05400 Brian Hagen Po Box 654 Sherwood, OR 97140

2S130DD-04000 Erin & Kirsten Hall 16645 SW Gleneagle Dr Sherwood, OR 97140

2S130DD-03700 Brenda & Glenn Hansen 2525 NE 35th Pl Portland, OR 97212

2S129CD-00700 Havel Nelson & Lorita Rev Liv 15819 SW Red Clover Ln Sherwood, OR 97140

2S129CA-03400 Erna & Thomas Hibbitts 16234 SW Holland Ln Sherwood, OR 97140

2S129CA-05800 Jonathan & Susan Holzer 15988 SW Langer Dr Sherwood, OR 97140

2S130AD-15000 Carla & Timothy Hubbard 20055 SW Pacific Hwy STE 210 Sherwood, OR 97140

2S129CA-07600 Marc & Emily James 4691 Chelsea Ln Lake Oswego, OR 97035 Ordinance 2023-005, Exhibit 1 May 16, 2023 Page 217 of 239 2S129CA-09700 Jenifer & Martin Groshong 21309 SW Silo Ter Sherwood, OR 97140

2S129CA-03700 H & H Property Group Llc 7070 SW Nyberg St STE B Tualatin, OR 97062

2S129CC-04800 Marta & Terrence Haimoto 16175 SW Baler Way Sherwood, OR 97140

2S129CA-04000 Robert Halstead 16182 S Wholland Ln Sherwood, OR 97140

2S129CA-10200 Sarah Harnitchek 15844 SW Bronner Ln Sherwood, OR 97140

2S129CD-00600 Hebert Roy & Linda Rev Trust 15843 SW Red Clover Ln Sherwood, OR 97140

2S129CD-00500 Joseph & Marie Higel 15867 SW Red Clover Ln Sherwood, OR 97140

2S129CA-10000 Leslie & Roger Hovey 21337 SW Silo Ter Sherwood, OR 97140

2S130AD-04700 Nicholas & Tracy Hughes 16786 SW Daffodil St Sherwood, OR 97140

2S130AD-04200 Howard Jarvis 9303 SW 55th Ave Portland, OR 97219 EXHIBIT A, Page 188 of 202

2S130AD-08700 Michael Gross 20660 SW Windflower Ave Sherwood, OR 97140

2S129CA-05900 Jeong & Paul Haas 22198 SW Fisk Ter Sherwood, OR 97140

2S129CA-07500 Hala Properties Llc 1516 Nehoa St APT 7 Honolulu, HI 96822

2S129CA-05400 Dustin Hansen & Joeciey Valero-Hansen 16062 SW Langer Dr Sherwood, OR 97140

2S129CD-00100 Jaelynn Harris 15963 SW Red Clover Ln Sherwood, OR 97140

2S130AD-03800 Marleina Heim 16656 SW Daffodil St Sherwood, OR 97140

2S129CA-01300 Joshua & Michelle Holland 16245 SW Holland Ln Sherwood, OR 97140

2S129CA-03100 Katrina Howell 16260 SW Holland Ln Sherwood, OR 97140

2S130AD-11100 loqua Properties Llc 1220 Skyland Dr Lake Oswego, OR 97034

2S129CA-11000 Kira Jedan & Kevin Larkin 15869 SW Century Dr Sherwood, OR 97140 2S129CA-06600 La Jeffers 15985 SW Windrow Ln Sherwood, OR 97140

2S129CC-01000 Juan & Rachel Jimenez 16392 SW Keda Ct Sherwood, OR 97140

2S130DD-04700 Johnson Raelene F Liv Trust 16557 SW 11th Ct Sherwood, OR 97140

2S129CA-09900 Rachel Keller 21329 SW Silo Ter Sherwood, OR 97140

2S129CA-08000 Deryk & Heather Kernan 21247 SW Baler Way Sherwood, OR 97140

2S130AD-04100 Belinda Kjensrud 16702 SW Daffodil St Sherwood, OR 97140

2S129CA-06300 Gowtham Krishnamoorthy 21181 SW Baler Way Sherwood, OR 97140

2S129CD-00300 Charles & Janice Ladwig 15915 SW Red Clover Ln Sherwood, OR 97140

2S129CA-11800 Langer Baler Llc 15585 SW Tualatin Sherwood Rd Sherwood, OR 97140

2S129CA-07300 Maria & William Leathers 16052 SW Holland Ln Sherwood, OR 97140 Ordinance 2023-005, Exhibit 1 May 16, 2023 Page 218 of 239 2S129CC-01600 Colleen & Joel Jeffrey 16276 SW Stetson St Sherwood, OR 97140

2S129B0-01500 Jmcm Morse Sherwood Llc 10515 SW Allen Blvd Beaverton, OR 97005

2S130DD-04200 Derenda & Jack Kashdin 16540 SW 11th Ct Sherwood, OR 97140

2S129CD-01200 Jeffery & Lisa Keller 2215 SE Grant St Portland, OR 97214

2S129CA-10600 Patricia & Todd Kimble 15812 SW Bronner Ln Sherwood, OR 97140

2S129CA-04600 Laura Klaassen 16130 SW Holland Ln Sherwood, OR 97140

2S129CC-06800 Kwds Llc Po Box 145 Wilsonville, OR 97070

2S129CC-04600 Abygale & Denis Lagasca 16067 SW Red Clover Ln Sherwood, OR 97140

2S130DD-05500 Larson Patrick & Joann Liv Tru 34801 SW South Ranch Rd Newberg, OR 97132

2S130AD-04400 Donald & Janet Lee 16744 SW Daffodil St Sherwood, OR 97140 EXHIBIT A, Page 189 of 202 2S129CA-05500

Sarah Jernstedt 16050 SW Langer Dr Sherwood, OR 97140

2S129CA-10300 Kristopher Johansson 15836 SW Bronner Ln Sherwood, OR 97140

2S130AD-15200 Cody & Cortney Kaveh 16631 SW Daffodil St Sherwood, OR 97140

2S129CA-03600 Susan Kelly 2550 Kensington Ct West Linn, OR 97068

2S130DD-03600 Gene & Josette King 16521 SW 10th St Sherwood, OR 97140

2S129CC-01300 David Kobzina & Blake Latimer 16326 SW Keda Ct Sherwood, OR 97140

2S130DD-05600 Donald & Karen Lachman 35301 SW Geer Rd Newberg, OR 97132

2S130DA-02300 Lake Bowman Mhp Llc Po Box 264 Fox Island, WA 98333

2S129CA-01400 Janet Lasher 16233 SW Holland Ln Sherwood, OR 97140

2S129CC-03900 Mathew & Raina Leech 16087 SW Springtooth Ln Sherwood, OR 97140 2S129CD-01100 Andrew & Signe Lennox 15886 SW Red Clover Ln Sherwood, OR 97140

2S129CC-00400 Sung Lim & Tina Kang-Lim 17970 SW Inkster Dr Sherwood, OR 97140

2S129CA-06700 Courtney Lord & Armando Valenzuela 15991 SW Windrow Ln Sherwood, OR 97140

2S129CA-01900 Sabrina Mack & Daniel Pelletier 16169 SW Holland Ln Sherwood, OR 97140

2S129CA-06000 Christine & Dean Martin 15970 SW Langer Dr Sherwood, OR 97140

2S129CC-05900 Teresa Guerra & Allison Meadows 21552 SW Trumpeter Dr Sherwood, OR 97140

2S130DD-03500 Dana Minor 16535 SW 10th St Sherwood, OR 97140

2S130DD-06700 Josiah & Lori Mortier 21585 SW Glenco Ct Sherwood, OR 97140

2S130DD-07000 Brenda Mutch & Mutch Gordon Jr 21511 SW Glenco Ct Sherwood, OR 97140

2S130DD-06800 Jahari Neil 21569 SW Glenco Ct Sherwood, OR 97140 Ordinance 2023-005, Exhibit 1 May 16, 2023 Page 219 of 239 2S129CA-06500 Leusing Kevin A & Marina 2017 15977 SW Windrow Ln Sherwood, OR 97140

2S129CA-04100 Lin Jo Properties Llc Po Box 576 Condon, OR 97823

2S129B0-01400 Ls Propdrop Llc Po Box 5350 Bend, OR 97708

2S129CD-01700 Marsha Mangels & Keith Schuman 15907 SW Springtooth Ln Sherwood, OR 97140

2S129CA-10800 Paul Matis 11375 SW Capitol Hwy Portland, OR 97219

2S129CA-07100 Richard & Freddie Messenger 16028 SW Holland Ln Sherwood, OR 97140

2S129CA-04200 Haydar Mnaseeri & Tibah Tekreeti 16168 SW Holland Ln Sherwood, OR 97140

2S129CC-05600 James & Janet Moua 21541 SW Wallace PI Sherwood, OR 97140

2S130DD-04300 Elizabeth & Hilton Myers Po Box 698 Sherwood, OR 97140

2S129CA-10500 Claudia New 15820 SW Bronner Ln Sherwood, OR 97140 EXHIBIT A, Page 190 of 202

2S129CC-00600 Bradley Lien 16471 SW Keda Ct Sherwood, OR 97140

2S129CC-04200 Jeffrey & Jennifer Lindgren 16040 SW Red Clover Ln Sherwood, OR 97140

2S129CA-01200 Michele Machiels & Matthew Nurse 16251 SW Holland Ln Sherwood, OR 97140

2S129CA-11100 Nicole Houston & Joel Manley 15861 SW Century Dr Sherwood, OR 97140

2S129CA-05200 Shaun Mcaravey 18154 SW Huckleberry Ct Sherwood, OR 97140

2S129CC-00300 William Milligan 16387 SW Keda Ct Sherwood, OR 97140

2S129CA-04900 David Moorehead 16104 SW Holland Ln Sherwood, OR 97140

2S130AD-04500 David & Victoria Murar 15100 SW Ivy Glenn Ct Beaverton, OR 97007

2S129CB-00200 Ventas Altus & Nationwide Health Po Box 71970 Phoenix, AZ 85050

2S130DA-01500 Ngoc Nguyen & Ngoc Vu 1345 SW 19th Dr Gresham, OR 97080 2S130DA-02400 New World Investment & Nwi Or3 Llc 8705 SW Nimbus Ave STE 260 Beaverton, OR 97008

2S129CC-08900 Felipe & Lisa Olvera 15980 SW Red Clover Ln Sherwood, OR 97140

2S129CA-03300 Donna Pace 16246 SW Holland Ln Sherwood, OR 97140

2S129CC-04300 Brenda & Douglas Pedersen 16018 SW Red Clover Ln Sherwood, OR 97140

2S129B0-00400 Portland General Electric Co 121 SW Salmon St Portland, OR 97204

2S130AD-08600 Marko Puljic & Gaynell Fuchs 20672 SW Windflower Ave Sherwood, OR 97140

2S129BC-00100 Washington County 1400 SW Walnut St Hillsboro, OR 97123

2S129CA-12100 Douglas Rice 17820 SW 111th Ave Tualatin, OR 97062

2S129CA-07400 Sharon Roberson 16060 SW Holland Ln Sherwood, OR 97140

2S130AD-15100 Amanda & Adrian Lopez 16633 SW Daffodil St Sherwood, OR 97140 Ordinance 2023-005, Exhibit 1 May 16, 2023 Page 220 of 239 2S129CA-10400 Jennifer & Timothy Olson 17240 SW Villa Rd Sherwood, OR 97140

2S129CC-00100 Michael Oneil 16331 SW Keda Ct Sherwood, OR 97140

2S129CD-01400 Joe Parker 15958 SW Red Clover Ln Sherwood, OR 97140

2S129CC-08800 Stacie & Thomas Pedginski 15985 SW Red Clover Ln Sherwood, OR 97140

2S129CA-08200 Preecha Promprabtuk 21232 SW Silo Ter Sherwood, OR 97140

2S130AD-03200 Ranjan Manish & Juhi Singh Rev 16540 SW Daffodil St Sherwood, OR 97140

2S129CC-09100 Retzlaff Greg Living Trust & Retzlaff 4801 Heritage Ln Lake Oswego, OR 97035

2S130AD-10900 Aaron Riutzel & Ashley Ward 16675 SW Daffodil St Sherwood, OR 97140

2S130AD-14800 Roda Llc 20407 SW Borchers Dr Sherwood, OR 97140

2S129CA-08500 Joel & Rosemary Rubinstein 21206 SW Silo Ter Sherwood, OR 97140 EXHIBIT A, Page 191 of 202

2S129CA-11500 Jennifer & Timothy Olson 17240 SW Villa Rd Sherwood, OR 97140

2S130AD-08500 Raquel Orona 20684 SW Windflower Ave Sherwood, OR 97140

2S129CA-09800 Payne Jean C Rev Liv Trust & Payne John 21317 SW Silo Ter Sherwood, OR 97140

2S129CA-03900 Jeffrey Pfeifer 16194 SW Holland Ln Sherwood, OR 97140

2S130DA-00700 Providence Health & Services-O 800 5th Ave # 1200 Seattle, WA 98104

2S129CA-07200 Alan Ransom 16040 SW Holland Ln Sherwood, OR 97140

2S129B0-00600 Rhino Holdings Sherwood Llc 2200 Paseo Verde Pkwy STE 260 Henderson, NV 89052

2S129CA-01100 Kristin Roberts 16259 SW Holland Ln Sherwood, OR 97140

2S129CC-04000 Savannah Bettis & Brandon Rotap 16084 SW Red Clover Ln Sherwood, OR 97140

2S129CC-02100 Christina & Michael Russell 16150 SW Stetson St Sherwood, OR 97140 2S129CC-09200 Dana Ryan 15975 SW Springtooth Ln Sherwood, OR 97140

2S130DD-07400 Sattler Mary I Rev Liv Trust 21592 SW Glenco Ct Sherwood, OR 97140

2S130DD-04500 Molly Mcgee & Matthew Schindler 16593 SW 11th Ct Sherwood, OR 97140

2S129CA-11900 Juan Serrano Jr 21327 SW Baler Way Sherwood, OR 97140

2S129CA-18800 Sherwood City Of 22560 SW Pine St Sherwood, OR 97140

2S129CC-06200 Sherwood City Of 22560 SW Pine St Sherwood, OR 97140

2S130DA-00800 Sherwood Senior Living Llc 10305 SW Park Way STE 204 Portland, OR 97225

2S129CC-03700 Amy & Brian Silverman 18334 NE 103rd Ct Redmond, WA 98052

2S130AD-03300 Carl & Bernice Carl 1635 SE Grand Ave Portland, OR 97214

2S129CC-01700 Lorena Stevens 16248 SW Stetson St Sherwood, OR 97140 Ordinance 2023-005, Exhibit 1 May 16, 2023 Page 221 of 239 2S129CC-05100 Saja Majeed & Ali Salman 16157 SW Stetson St Sherwood, OR 97140

2S129CC-03600 Melody & Paul Savage 16021 SW Springtooth Ln Sherwood, OR 97140

2S130AD-03400 Barbara & Theodor Schricker 1533 Hilton Ct San Jose, CA 95130

2S130AD-11000 Matthew & Victoria Shaylor 16699 SW Daffodil St Sherwood, OR 97140

2S129CB-00100 Sherwood City Of 22560 SW Pine St Sherwood, OR 97140

2S130AD-11300 Sherwood City Of 22560 SW Pine St Sherwood, OR 97140

2S129CA-09100 Doreen Shine 21257 SW Silo Ter Sherwood, OR 97140

2S130AD-10800 Tamara Simpson 16677 SW Daffodil St Sherwood, OR 97140

2S129CC-09300 Springtooth Llc 1447 Lake Front Rd Lake Oswego, OR 97034

2S129CC-04100 Stevens Ken & Peggy Trust 13680 SW Morgan Rd Sherwood, OR 97140 EXHIBIT A, Page 192 of 202

2S129CA-07800 Preston Sarono Hodges & Cari Lrvine 21233 SW Baler Way Sherwood, OR 97140

2S129B0-00200 Barbara & Eric Anderson 18007 SW Belton Rd Sherwood, OR 97140

2S129CC-09000 Timothy & Christine Scott 16002 SW Red Clover Ln Sherwood, OR 97140

2S129CA-00100 Sherwood City Of 22560 SW Pine St Sherwood, OR 97140

2S129CC-06100 Sherwood City Of 22560 SW Pine St Sherwood, OR 97140

2S130AD-11400 Sherwood City Of 22560 SW Pine St Sherwood, OR 97140

2S129CA-04400 Abryl Amaro & Otis Shinn Iii 16150 SW Holland Ln Sherwood, OR 97140

2S129CB-00400 Portland Fixture Limited Partn 15350 SW Sequoia Pkwy STE 140 Portland, OR 97224

2S129CA-07900 Dorine & Steven Stanage Po Box 3147 Newberg, OR 97132

2S130AD-03900 Stevens Ken & Peggy Trust 13680 SW Morgan Rd Sherwood, OR 97140 2S129CC-06600 Stewart Terrace Apartments Llc Po Box 5668 Portland, OR 97228

2S129CC-05000 Clay Studtman 16135 SW Stetson St Sherwood, OR 97140

2S129B0-01100 Tacke Llc & Laf Llc 901 NE Glisan St # 200 Portland, OR 97232

2S129CA-04500 Sarah & William Tauber 16142 SW Holland Ln Sherwood, OR 97140

2S129CA-07700 Jenny Thrasher 21227 SW Baler Way Sherwood, OR 97140

2S129CC-04500 Michele & Michelob Tran 16045 SW Red Clover Ln Sherwood, OR 97140

2S129CC-01900 Christopher & Erin Tull 16194 SW Stetson St Sherwood, OR 97140

2S129CD-00400 Ricky A & Tamara L Vauble Trs & Vauble 15891 SW Red Clover Ln Sherwood, OR 97140

2S129CA-10900 Cheryll Vito 15877 SW Century Dr Sherwood, OR 97140

2S129BC-00400 By Walter Ratzlaf & Washington County 1400 SW Walnut St # 18 Hillsboro, OR 97123 Ordinance 2023-005, Exhibit 1 May 16, 2023 Page 222 of 239 2S130DD-04400 Fenna Straatman 16584 SW 11th Ct Sherwood, OR 97140

2S129CA-06400 Sean Sullivan 21193 SW Baler Way Sherwood, OR 97140

2S129CA-08700 Benny J Talmich And Teresa E T & Benny 21223 SW Silo Ter Sherwood, OR 97140

2S129CC-00800 Henri Tavera 16448 SW Keda Ct Sherwood, OR 97140

2S129CA-01700 Heather Thweatt 16189 SW Holland Ln Sherwood, OR 97140

2S129CA-01500 Keith Halasy & Erin Tripp 16227 SW Holland Ln Sherwood, OR 97140

2S129CA-08600 Matthew Ulmer 21217 SW Silo Ter Sherwood, OR 97140

2S129CA-09200 Stephen Verotsky 21269 SW Silo Ter Sherwood, OR 97140

2S130DD-05800 Candice & Jacob Waibel 1057 SW View Crest Dr Dundee, OR 97115

2S129CA-01800 Kimberly Weatherman 16181 SW Holland Ln Sherwood, OR 97140 EXHIBIT A, Page 193 of 202

2S129CC-05800 Kady Strode 16271 SW Stetson St Sherwood, OR 97140

2S129CC-00700 Katrin & Sergey Svinsitskiy 16476 SW Keda Ct Sherwood, OR 97140

2S129CA-12000 Linh Huynh & Randal Tang 21339 SW Baler Way Sherwood, OR 97140

2S129CC-02300 Laurie & Scott Thiel 21875 SW Elwert Rd Sherwood, OR 97140

2S130DA-00500 Berke Paw Group Apc & Topper Properties 22287 Mulholland Hwy # 550 Calabasas, CA 91302

2S129CA-09300 Cynthia Trumpower 21275 SW Silo Ter Sherwood, OR 97140

2S129CC-00900 Christopher Vanetten 16420 SW Keda Ct Sherwood, OR 97140

2S129CA-09600 Mark & Vito Villanueva 21297 SW Silo Ter Sherwood, OR 97140

2S129CC-02200 Glen & Janice Warner 15985 SW Oriole Ct Sherwood, OR 97140

2S129CA-02100 Eric Weigel 16155 SW Holland Ln Sherwood, OR 97140 2S129CA-03200 Susan Welde 10819 Braddock Dr Culver City, CA 90230

2S129CA-05700 Nina Soepriyadi & Jon Wickersheim 15996 SW Langer Dr Sherwood, OR 97140

2S129CC-03200 Hugh Lynn & Christine Lynn Wil 16082 SW Springtooth Ln Sherwood, OR 97140

2S130DA-01100 Wk Belden Investments Llc 16385 SW Langer Dr Sherwood, OR 97140

2S130DD-04600 Colin & Linda Woodbury 16579 SW 11th Ct Sherwood, OR 97140

2S129CA-06900 Jingru Sun & Jiaqi Yu 16015 SW Windrow Ln Sherwood, OR 97140

2S130DA-01400 Chevron Usa Inc Po Box 285 Houston, TX 77001

2S129BC-00100 Safeway Store #1800 Po Box 800729 Dallas, TX 75380

2S129B0-00600 Rhino Holdings Sherwood Llc 2200 Paseo Verde Pkwy STE 260 Henderson, NV 89052

2S129B0-01100 Tacke Llc & Laf Llc 901 NE Glisan St # 200 Portland, OR 97232 Ordinance 2023-005, Exhibit 1 May 16, 2023 Page 223 of 239 2S129CC-06500 West Coast Home Solutions Llc 25030 SW Parkway Ave STE 110 Wilsonville, OR 97070

2S129CA-02700 Aida Wijaya 16103 SW Holland Ln Sherwood, OR 97140

2S129CC-08700 Darren & Jamie Wilmarth 16007 SW Red Clover Ln Sherwood, OR 97140

2S129CA-09000 Lance Wong 21249 SW Silo Ter Sherwood, OR 97140

2S129CD-01500 Janet & John Woods 15951 SW Springtooth Ln Sherwood, OR 97140

2S129CA-03000 Zobrist Robert J & Shauna L Fa 69501 Lasso Sisters, OR 97759

2S129B0-00501 Enserv Llc 20945 SW Pacific Hwy Sherwood, OR 97140

2S129B0-00600 Rhino Holdings Sherwood Llc 2200 Paseo Verde Pkwy STE 260 Henderson, NV 89052

2S129B0-00200 Barbara & Eric Anderson 18007 SW Belton Rd Sherwood, OR 97140 EXHIBIT A, Page 194 of 202

2S130AD-05800 Frances White 20728 SW Windflower Ave Sherwood, OR 97140

2S130DD-06900 Becki & Colin Wildschut 21533 SW Glenco Ct Sherwood, OR 97140

2S130DA-01000 Wk Belden Investments Llc 16385 SW Langer Dr Sherwood, OR 97140

2S129CA-02600 Chee Woo & Hsiao Wu 23921 SW Red Fern Dr Sherwood, OR 97140

2S129CA-04800 David Brugato & Audrey Wright 16116 SW Holland Ln Sherwood, OR 97140

2S130DA-01200 Chevron Usa Inc Po Box 285 Houston, TX 77001

2S130DA-01800 Green Tin Roof Llc Po Box 760 Yamhill, OR 97148

2S129B0-00600 Rhino Holdings Sherwood Llc 2200 Paseo Verde Pkwy STE 260 Henderson, NV 89052

2S129B0-00200 Barbara & Eric Anderson 18007 SW Belton Rd Sherwood, OR 97140



Exhibit K [Updated March 2023]: Tualatin Valley Fire & Rescue (TVF&R) Service Provider Letter

Ordinance 2023-005, Exhibit 1 May 16, 2023 Page 224 of 239



FIRE CODE / LAND USE / BUIEDING REVIEW 196 of 202 APPLICATION

North Operating Center 11945 SW 70th Avenue Tigard, OR 97223 Phone: 503-649-8577

South Operating Center 8445 SW Elligsen Rd Wilsonville, OR 97070 Phone: 503-649-8577

REV 6-30-20

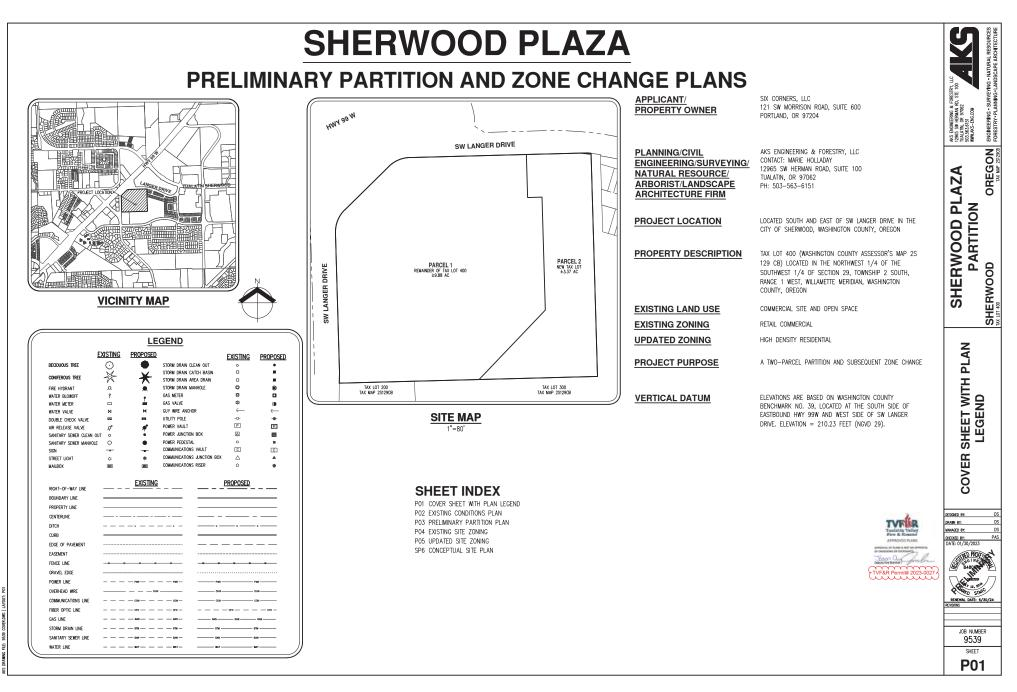
Project Information	Permit/Review Type (check one):
Project Information Applicant Name: Darko Simic Address: 12965 SW Herman Rd	 Land Use / Building Review - Service Provider Permit Emergency Radio Responder Coverage Install/Test LPG Tank (Greater than 2,000 gallons) Flammable or Combustible Liquid Tank Installation (Greater than 1,000 gallons) Exception: Underground Storage Tanks (UST) are deferred to DEQ for regulation. Explosives Blasting (Blasting plan is required) Exterior Toxic, Pyrophoric or Corrosive Gas Installation (in excess of 810 cu.ft.) Tents or Temporary Membrane Structures (in excess of 10,000 square feet) Temporary Haunted House or similar OLCC Cannabis Extraction License Review Ceremonial Fire or Bonfire (For gathering, ceremony or other assembly) For Fire Marshal's Office Use Only TVFR Permit # 2023-0027 Permit Type: SPP-Sherwood Submittal Date: 3-6-23
	Due Date: NA Fees Due: \$0 Fees Paid: \$0

Approval/Inspection Conditions (For Fire Marshal's Office Use Only)

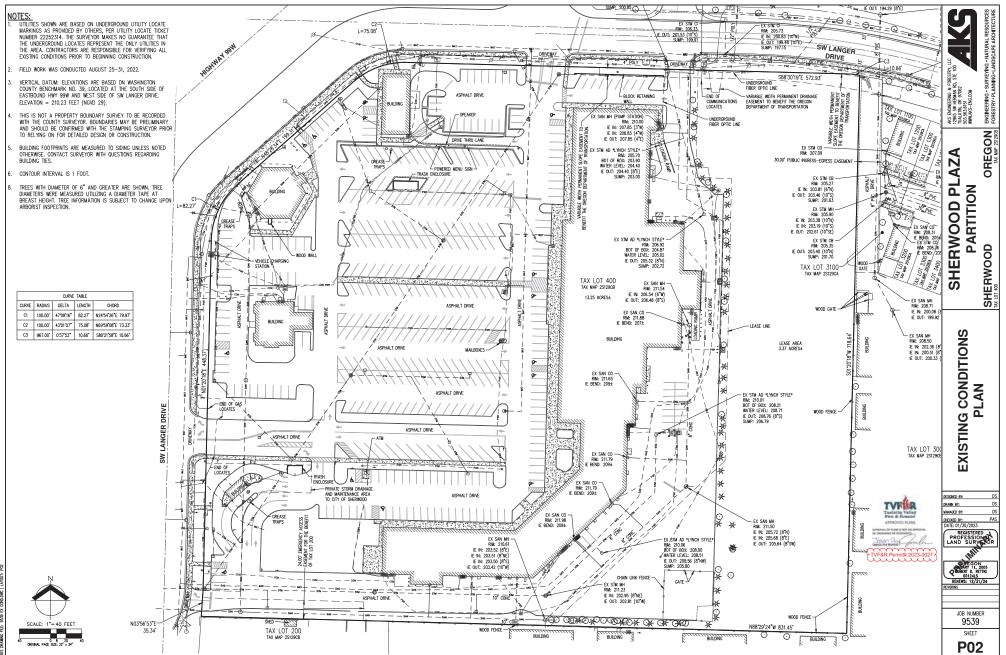
This section is for application	on approval only
Fire Marshar or Designee Conditions: See approved plans,	3-8-2 Date
See Attached Conditions: 🏼 Yes Site Inspentione Boguiced Exmitted	
May 16, 2023	
Page 225 of 239	

This section used when site inspection is	require
Inspection Comments:	

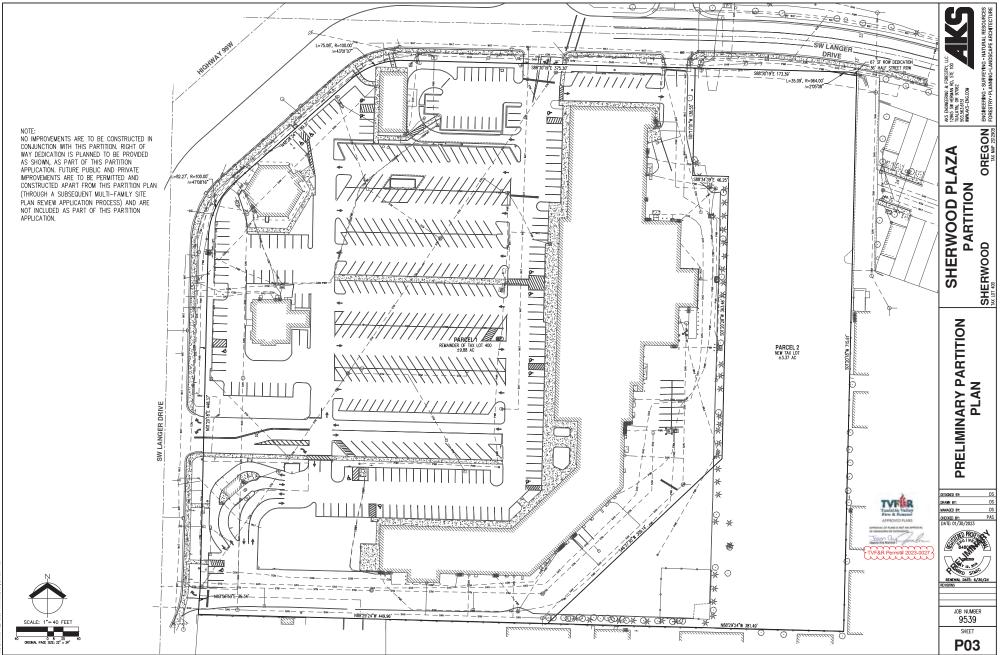
EXHIBIT A, Page 197 of 202



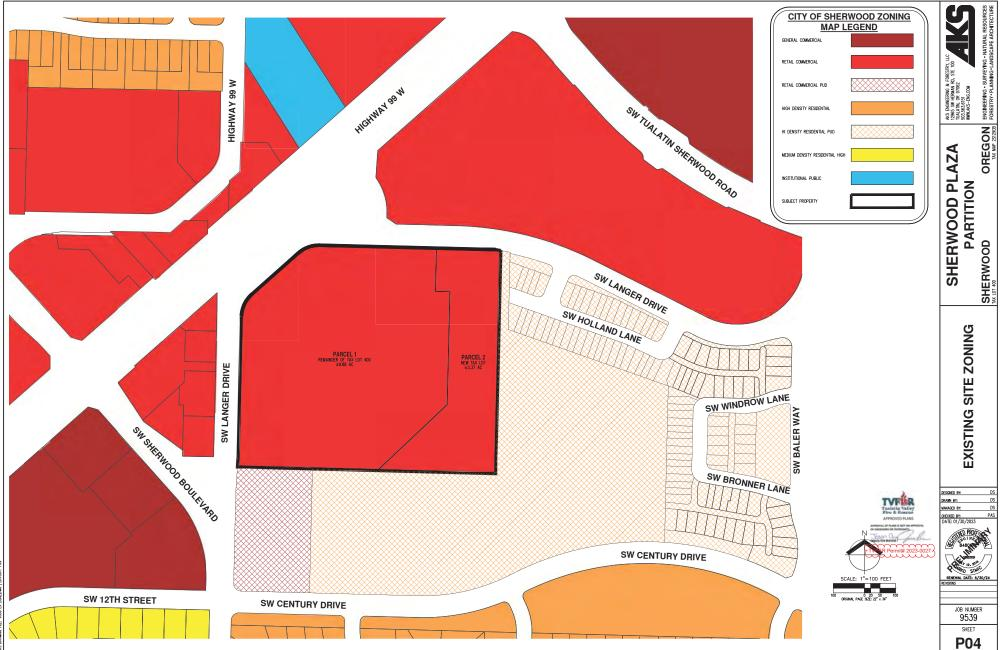
Ordinance 2023-005, Exhibit 1 May 16, 2023 Page 226 of 239



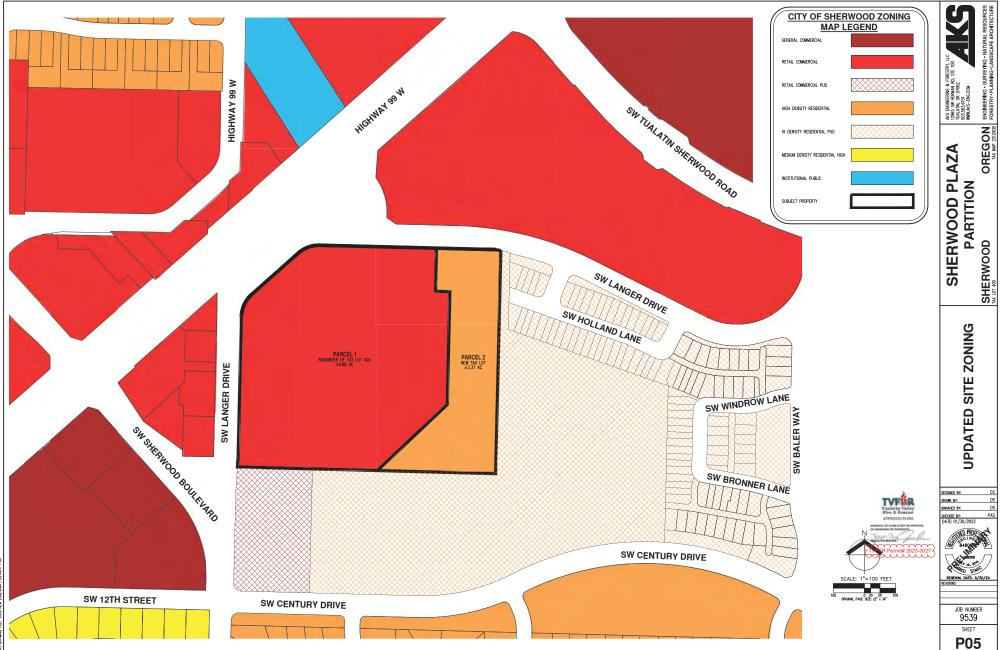
Ordinance 2023-005, Exhibit 1 May 16, 2023 Page 227 of 239



Ordinance 2023-005, Exhibit 1 May 16, 2023 Page 228 of 239

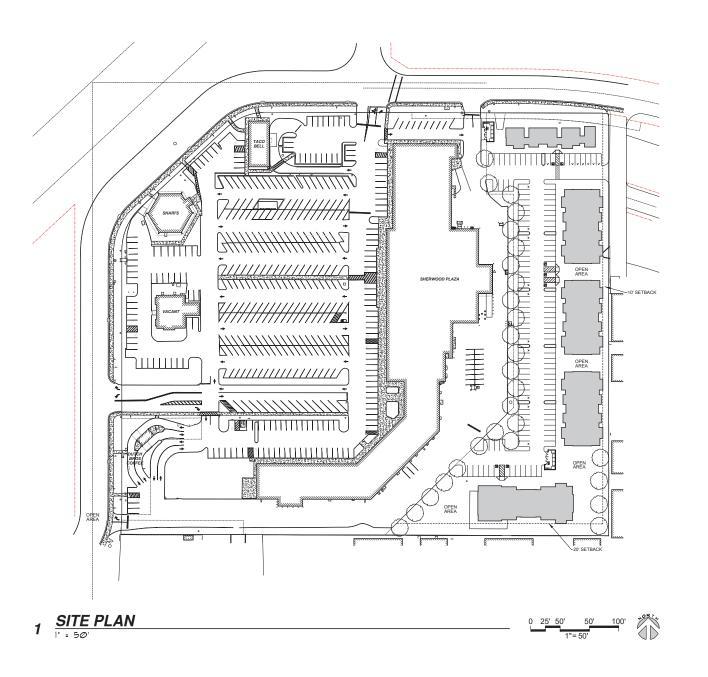


Ordinance 2023-005, Exhibit 1 May 16, 2023 Page 229 of 239



Ordinance 2023-005, Exhibit 1 May 16, 2023 Page 230 of 239

EXHIBIT A, Page 202 of 202



SP6

ргојест но. 2022 - 151

DATE : Ø1-23-2Ø23

Ø1-23-2Ø23 DRAWN BY : KDM/TWG CHECKED BY : FM6

2022-15i SPe / Bite Plan 6

REVISIONS

SCHMUDT ARCHITECTS, P.C. 15101 SW 72DD AVENUE SUITE 135 PORTLAND, OR 97224 (503) 220-8517 www.schmidlarchitecspc.com ANA TlandSchmid.krchitecs, P.C.

SHERWOOD PLAZA APARTMENTS HIGHWAY 99 AND SW LANGER DRIVE SHERWOOD, OREGON 97140 LANGER FAMILY LLC



Engineering Land Use Application Comments

То:	Joy Chang, Senior Planner
From:	Craig Christensen, P.E., Civil Engineer
Project:	Sherwood Plaza Partition and Zone Change (LU 2023-005)
Date:	April 12, 2023

Engineering staff has reviewed the information provided for the above cited project. Final construction plans will need to meet the standards established by the City of Sherwood and Clean Water Services (CWS), in addition to requirements established by other jurisdictional agencies providing land use comments. City of Sherwood Engineering Department comments are as follows:

Overview

The subject property consists of an existing shopping center over the western portion of the subject property and vacant land over the eastern portion of the subject property, behind the commercial buildings. The proposed development consists of partitioning the subject property into 2 parcels in which the western parcel will contain the existing shopping center while the eastern parcel is proposed to be rezoned to allow for future site development into a potential apartment complex.

Sanitary Sewer

Currently the existing shopping center is served by public sanitary sewer.

The proposed eastern parcel has access to a nearby public sanitary sewer within SW Langer Drive.

Since both new parcels have public sanitary sewer service or access to public sanitary sewer service, there are no public sanitary sewer extensions necessary as a result of this land use unless otherwise required by Clean Water Services (CWS).

Currently there is an 8-inch diameter public sanitary sewer within the southwest corner of the subject property. This public sanitary sewer will need a public sanitary sewer easement dedicated to the city of Sherwood.

CONDITION: Prior to Final Plat, any public sanitary sewer located within the subject property that is not within a public sanitary sewer easement shall have a public sanitary

sewer easement dedicated to the city of Sherwood meeting the approval of the Sherwood Engineering Department.

<u>Water</u>

Currently the existing shopping center is served by public water.

The proposed eastern parcel has access to a nearby public water line within SW Langer Drive.

Since both new parcels have public water service or access to public water service, there are no public water line extensions necessary as a result of this land use.

Currently there is an 8-inch diameter public water main west of the commercial building within private property. This public water line will need a public water line easement dedicated to the city of Sherwood.

Currently there is a 6-inch diameter fire line east of the commercial building within private property. A backflow device within a vault shall be installed on this water line as near as possible to the public right-of-way. Fire line beyond this new backflow will be privately owned. This water line will need a public water line easement dedicated to the city of Sherwood.

CONDITION: Prior to Approval of the Engineering Public Improvement Plans, a backflow device within a vault shall be installed on the existing water line east of the existing commercial building meeting the approval of the Sherwood Engineering Department.

CONDITION: Prior to Final Plat, any public water line located within the subject property that is not within a public water line easement shall have a public water line easement dedicated to the city of Sherwood meeting the approval of the Sherwood Engineering Department.

Storm Sewer

Currently the existing shopping center is served by public storm sewer.

The proposed eastern parcel has access to a nearby public storm sewer within SW Langer Drive.

Since both new parcels have public storm sewer service or access to public storm sewer service, there are no public storm sewer extensions necessary as a result of this land use unless otherwise required by Clean Water Services (CWS).

Project:	Sherwood Plaza Partition and Zone Change (LU 2023-005)
Date:	April 12, 2023
Page:	3 of 4

Currently there is an 18-inch diameter public storm sewer within the southwest corner of the subject property. This public storm sewer will need a public storm sewer easement dedicated to the city of Sherwood.

Currently there are 2 catch basins within SW Langer Drive that have storm sewer piping that connects to on-site private storm sewer piping. This public storm sewer will need a public storm sewer easement dedicated to the city of Sherwood. Also the private storm sewer on-site receiving storm runoff from these catch basins will need a public drainage easement dedicated to the city of Sherwood to allow for this storm runoff conveyance.

No new/modified impervious area is part of this land use application, therefore no conditions for water quality/hydro-modification facilities is required at this time unless otherwise conditioned by CWS.

CONDITION: Prior to Final Plat, any private storm sewer lines within the subject property receiving water from a public catch basin shall have a public storm drainage easement dedicated to the city of Sherwood meeting the approval of the Sherwood Engineering Department.

CONDITION: Prior to Final Plat, any public storm sewer located within the subject property that is not within a public storm sewer easement shall have a public storm sewer easement dedicated to the city of Sherwood meeting the approval of the Sherwood Engineering Department.

Transportation

As part of the land use zone change submission for the subject property, a memorandum showing that the proposed use for the site will generate less traffic than a commercial development was included.

Since no traffic is generated by a partition nor by a zone change, there are no traffic impacts to the public street system that require construction of public improvements at this time.

The subject property has street frontage along SW Langer Drive (Collector Street). The majority of the site has 50 feet of half street right-of-way except the eastern portion which has 33 feet of half street right-of-way. The city standard for a 3-lane collector status street is 38 feet in a residential area. Therefore the subject development will need to dedicate right-of-way as necessary to meet a minimum 38-foot half street right-of-way width.

The proposed new eastern parcel, due to existing driveway layouts along SW Langer Drive, can't have direct access onto SW Langer Drive. Therefore the subject development will need to provide an access easement(s) as necessary to allow for future vehicular access to the eastern parcel.

Project:	Sherwood Plaza Partition and Zone Change (LU 2023-005)
Date:	April 12, 2023
Page:	4 of 4

CONDITION: Prior to Final Plat, the developer shall dedicate right-of-way along the subject property frontage of SW Langer Drive as necessary for a 38-foot half street right-of-way section meeting the approval of the Sherwood Engineering Department.

CONDITION: Prior to Final Plat, the developer shall dedicate an 8-foot wide PUE along the subject property frontage of SW Langer Drive meeting the approval of the Sherwood Engineering Department unless otherwise approved by the City Engineer.

CONDITION: Prior to Final Plat, the developer shall dedicate/obtain a private access easement(s) to the benefit of the proposed eastern parcel for vehicular access to SW Langer Drive meeting the approval of the Sherwood Engineering Department.

Grading and Erosion Control:

Since this is a property line adjustment/zone change, there will be no grading work needing a permit performed at this time.

Erosion control measures will need to be included in the engineering public improvement plans.

Other Engineering Issues:

A CWS Service Provider Letter has been obtained and stated no significant impacts.

CONDITION: Prior to Final Plat, a CWS Storm Water Connection Permit Authorization shall be obtained.

CONDITION: Prior to Final Plat, an Engineering Compliance Agreement shall be executed between the developer and the city of Sherwood.

There are currently overhead utility lines along the subject property frontage, however since no site development is occurring at this time, undergrounding of the overhead utilities is not required.

Since the subject development does not include land use for a site plan, no Sherwood Broadband improvements will be required at this time.

End of Engineering Land Use Review Comments.

Exhibit C

MEMORANDUM

Date: April 11, 2023

To: Joy Chang, Senior Planner, City of Sherwood

From: Jackie Sue Humphreys, Clean Water Services (CWS)

Subject: Sherwood Plaza Apartments Partition, LU 2023-005 PA/MLP, 2S129CB00400

Please include the following comments when writing your conditions of approval:

PRIOR TO ANY WORK ON THE SITE AND PARTITION PLAT RECORDING

<u>A Clean Water Services (CWS) Storm Water Connection Permit Authorization must be obtained</u> <u>prior to plat approval and recordation</u>. Application for CWS Permit Authorization must be in accordance with the requirements of the Design and Construction Standards, Resolution and Order No. 19-5 as amended by R&O 19-22, or prior standards as meeting the implementation policy of R&O 18-28, and is to include:

- a. Detailed plans prepared in accordance with Chapter 2, Section 2.04.
- b. Detailed grading and erosion control plan. An Erosion Control Permit will be required. Area of Disturbance must be clearly identified on submitted construction plans.
- c. Detailed plans showing each lot within the development having direct access by gravity to public storm and sanitary sewer.
- d. Provisions for water quality in accordance with the requirements of the above named design standards. Water Quality is required for all new development and redevelopment areas per R&O 19-5, Section 4.04. Access shall be provided for maintenance of facility per R&O 19-5, Section 4.07.6.
- e. If use of an existing offsite or regional Water Quality Facility is proposed, it must be clearly identified on plans, showing its location, condition, capacity to treat this site and, any additional improvements and/or upgrades that may be needed to utilize that facility.

- f. If private lot LIDA systems proposed, must comply with the current CWS Design and Construction Standards. A private maintenance agreement, for the proposed private lot LIDA systems, needs to be provided to the City for review and acceptance.
- g. Show all existing and proposed easements on plans. Any required storm sewer, sanitary sewer, and water quality related easements must be granted to the City.
- h. Application may require additional permitting and plan review from CWS Source Control Program. For any questions or additional information, please contact Source Control at (503) 681-5175.
- i. Any proposed offsite construction activities will require an update or amendment to the current Service Provider Letter for this project.

CONCLUSION

This Land Use Review does not constitute CWS approval of storm or sanitary sewer compliance to the NPDES permit held by CWS. CWS, prior to issuance of any connection permits, must approve final construction plans and drainage calculations.

Joy Chang

From:	DANIELSON Marah B <marah.b.danielson@odot.oregon.gov></marah.b.danielson@odot.oregon.gov>
Sent:	Monday, March 13, 2023 4:40 PM
To:	Joy Chang
Cc:	TAYAR Abraham; RUSSELL John
Subject:	FW: ODOT Case # 12734 Sherwood Plaza Apartments, Zone Change, Partition
Follow Up Flag:	Follow up
Flag Status:	Flagged

CAUTION: This email originated from outside of the organization. Do not click links or open attachments unless you are expecting this email and/or know the content is safe.

Hi Joy,

As per the message from John below, ODOT has reviewed the Transportation Planning Rule analysis and concurs with the applicants findings that the zone change will result in a reduction of trips and therefore will not have a significant effect on State highway facilities. No additional information is needed for ODOT's review. Please let me know if you have any questions.

Thanks! Marah

From: RUSSELL John <John.RUSSELL@odot.oregon.gov>
Sent: Monday, March 13, 2023 11:18 AM
To: DANIELSON Marah B <Marah.B.DANIELSON@odot.oregon.gov>
Cc: TAYAR Abraham <Abraham.TAYAR@odot.oregon.gov>
Subject: RE: ODOT Case # 12734 Sherwood Plaza Apartments, Zone Change, Partition

Marah,

As we discussed, the TPR analysis concluded that "The change in zoning from RC to HDR would result in a decrease in potential trip generation,

therefore no significant impact would occur as defined by the TPR and OHP Policy 1F.5."

I concur with this conclusion and have no further comment.

Thank you,

John Russell, PE [he/him] Traffic Analysis Engineer Oregon Dept of Transportation John.Russell@odot.oregon.gov 503.731.8282

From: Marah.B.Danielson@odot.state.or.us <<u>Marah.B.Danielson@odot.state.or.us</u>> Sent: Monday, March 6, 2023 11:48 AM To: DANIELSON Marah B <<u>Marah.B.DANIELSON@odot.oregon.gov</u>>; TAYAR Abraham

<<u>Abraham.TAYAR@odot.oregon.gov</u>>; RUSSELL John <<u>John.RUSSELL@odot.oregon.gov</u>> **Subject:** ODOT Case # 12734 Sherwood Plaza Apartments, Zone Change, Partition

Hi John and Avi,

Please review this Sherwood ZC for TPR findings. The application has been uploaded to DRS and TIA/TPR can be found in exhibit E. Comments due on 3/13/23