

## **RESOLUTION 2022-026**

## DECLARING THE NEED TO ACQUIRE REAL PROPERTY INTERESTS TO CONSTRUCT AND THEREAFTER OPERATE & MAINTAIN INFRASTRUCTURE RELATED TO THE SW OREGON ST IMPROVEMENTS PROJECT

**WHEREAS,** the Sherwood City Charter confers upon the City the authority to acquire real property, and interests therein, for all public purposes, including the establishment of public rights-of-way and easements for roadways and utilities; and

**WHEREAS,** the City is additionally authorized by ORS 223.005 & 223.105 to acquire, by condemnation if necessary, real property interests within or without its corporate limits for the construction, operation and maintenance of public or municipal uses, including transportation facilities and utility infrastructure as well as other similar or complementary public uses, for the benefit and use of the people of the City; and

**WHEREAS**, the Uniform Relocation Assistance and Real Property Acquisition Policies Act of 1970 ("Uniform Act") outlines the requirements for property acquisition on federally funded projects, including a requirement for local municipalities to declare publicly, by resolution, the need to acquire interests in specific real properties in order to institute eminent domain proceedings and file for condemnation if settlement cannot be reached with a property owner; and

**WHEREAS**, the SW Oregon Street Improvements Project will generally reconstruct the entire road along the length of the corridor, including the utility infrastructure within the existing right-of-way, and widening of the road in some areas, which is necessary due to limited existing right-of-way in some areas and to provide adequate facilities for all modes of travel, including compliance with the Americans with Disabilities Act; and

WHEREAS, the Sherwood City Council deems it necessary and in the public interest to acquire real property interests, specifically right-of-way, public utility easements, stormwater easements, and temporary construction easements, in the properties identified in Exhibits A, B, and C, attached hereto and incorporated herein by reference, for the purpose of constructing, owning, operating, and maintaining the transportation corridor and infrastructure installed by the SW Oregon Street Improvements Project between SW Langer Farms Parkway and SW Murdock Road; and

**WHEREAS,** it appears to City Council that the proposed use, improvement, or project as described above is planned or located in a manner which will be most compatible with the greatest public good and the least private injury; and

**WHEREAS**, the City anticipates commencing use of the above-described property within ten years of the date of adoption of this Resolution.

## NOW, THEREFORE, THE CITY OF SHERWOOD RESOLVES AS FOLLOWS:

- **Section 1.** The Sherwood City Council hereby finds and declares that it is necessary and in the public interest that the City acquire right-of-way, public utility easements, stormwater easements, and temporary construction easements in the properties described in Exhibits A, B, and C, attached hereto and incorporated herein by reference, for the purpose of installing, operating, and maintaining transportation and utility infrastructure associated with the SW Oregon Street Improvements, which is a public or municipal use for the general benefit and use of the people of the City, as authorized by the City Charter and ORS 223.005-105.
- **Section 2.** The Sherwood City Council further finds and declares that the proposed use described above is necessary and that the proposed use, improvement, or project described herein is planned, designed, and located, and will be constructed, in a manner that will be most compatible with the greatest public benefit and the least private injury or damage.
- <u>Section 3.</u> The Sherwood City Council further finds and declares that the City anticipates commencing use of the above-described property within ten years of the date of adoption of this Resolution.
- **Section 4.** The Sherwood City Council hereby authorizes the Sherwood City Manager, his designees, and the City Attorney, and his designees, to attempt to reach agreement with the owners and other persons with interest in the real property interests described herein as to the compensation to be paid for the acquisition of the property interests. In the event that no satisfactory agreement or settlement can be reached with such owners and interest holders, the City Attorney, or designee, is hereby directed and authorized to commence with condemnation and prosecute to final determination such proceedings as may be necessary to acquire the real property and interests therein. Upon the filing of such proceeding, including the advance deposit of the amount estimated to be the just compensation with the clerk of the circuit court, possession of the real property and interests therein may be taken immediately to the extent provided by law.
- **Section 5.** This Resolution shall be effective upon its approval and adoption.

Duly passed by the City Council this 17th day of May, 2022.

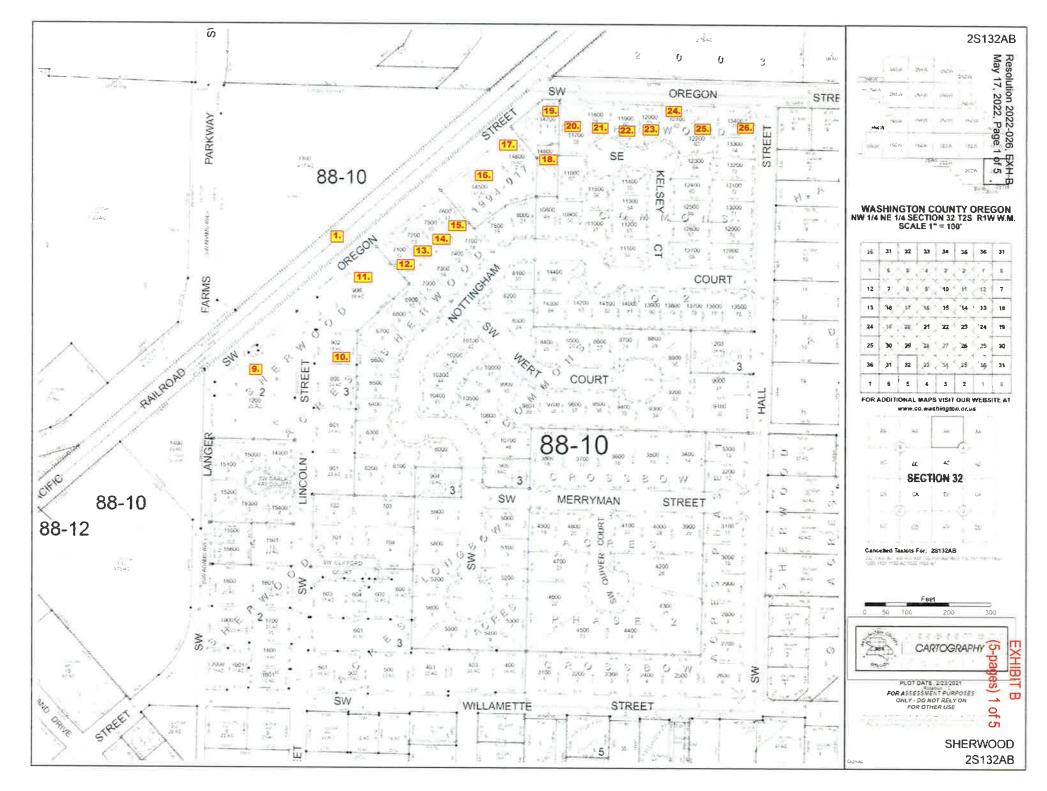
Mays, Mayor

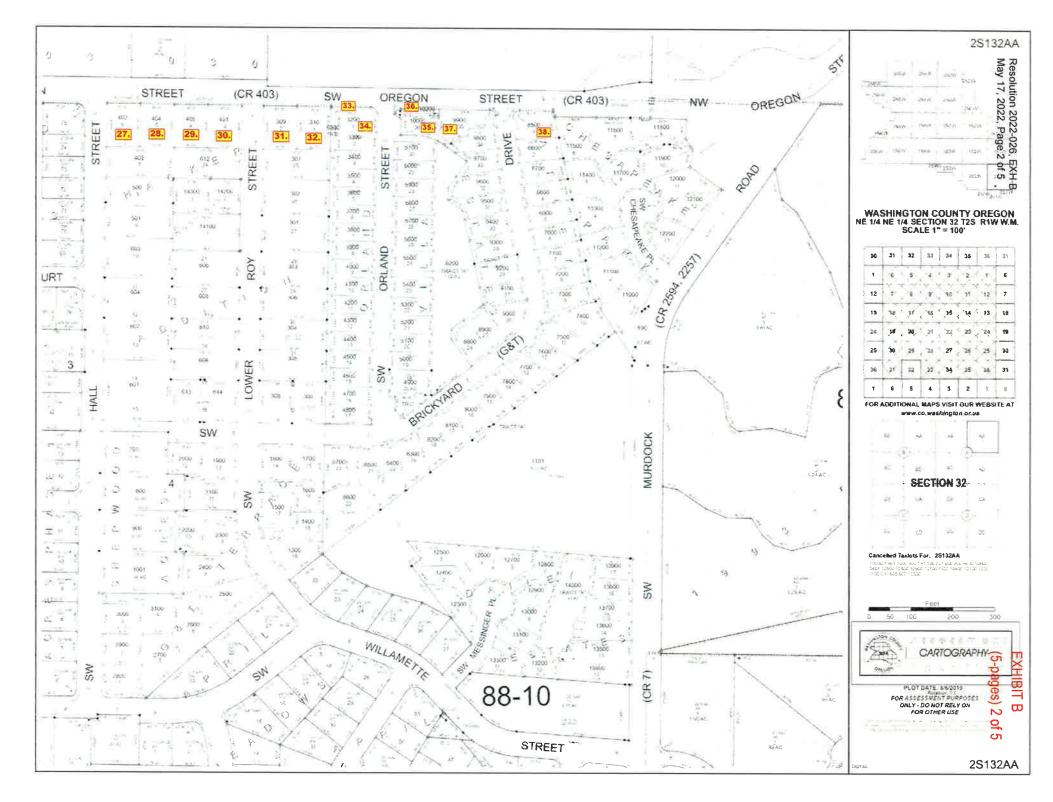
Attest:

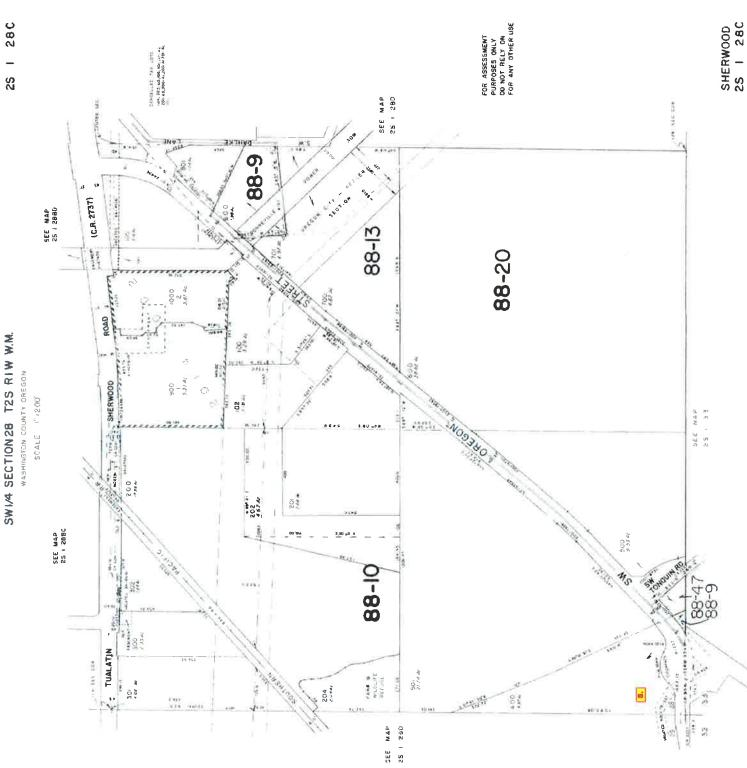
Murphy, MM Recorder

Resolution 2022-026 May 17, 2022 Page 2 of 2, with Exhibits A (1 pg), B (5 pgs), and C (1 pg)

	Taxlot ID
1	Railroad Property
2	2S129DC00800
3	2S129DC00700
4	1S129DC00600
5	2S129DC00500
6	2S129D000600
7	2S129D000602
8	2S128C000400
9	2S132AB01200
10	2S132AB00902
11	2S132AB00906
12	2S132AB07100
13	2S132AB07200
14	2S132AB07500
15	2S132AB07600
16	2S132AB14500
17	2S132AB14600
18	2S132AB14800
19	2S132AB14700
20	2S132AB11700
21	2S132AB11800
22	2S132AB11900
23	2S132AB12000
24	2S132AB12100
25	2S132AB12200
26	2S132AB13400
27	2S132AA00402
28	2S132AA00404
29	2S132AA00405
30	2S132AA00401
31	2S132AA00309
32	2S132AA00310
33	2S132AA06300
34	2S132AA03200
35	2S132AA10000
36	2S132AA10200
37	2S132AA09900
38	2S132AA06500







Resolution 2022-026, EXH B May 17, 2022, Page 3 of 5

## EXHIBIT B (5-pages) 3 of 5

