

Department of State Lands

775 Summer Street NE, Suite 100 Salem, OR 97301-1279 (503) 986-5200 FAX (503) 378-4844 www.oregon.gov/dsl

November 30, 2023

State Land Board

City of Sherwood Attn: Jason Waters - City Engineer 22560 SW Pine Street Sherwood, OR 97140

Tina Kotek Governor

Re: WD # 2023-0374 **Approved**

Wetland Delineation Report for Ice Age Drive

Washington County; T2S R1W S28C TLs 600, 700, 701 and Portion BPA ROW; T2S R1W S28D TLs 600, 601, 602, 700, 800, 900, and Portions TL1300 (BPA) and Dahlke Lane ROWs

LaVonne Griffin-Valade Secretary of State

> Tobias Read State Treasurer

Dear Jason Waters:

The Department of State Lands has reviewed the wetland delineation report prepared by Pacific Habitat Services for the site referenced above. Please note that the study area includes only a portion of the tax lots described above (see the attached maps). Based upon the information presented in the report, we concur with the wetland and waterway boundaries as mapped in Figure 6 of the report. Please replace all copies of the preliminary wetland map with this final Department-approved map.

Within the study area, 2 wetlands (Wetland A and B, totaling approximately 2.18 acres) were identified. The wetlands are subject to the permit requirements of the state Removal-Fill Law. Under current regulations, a state permit is required for cumulative fill or annual excavation of 50 cubic yards or more in wetlands or below the ordinary highwater line (OHWL) of the waterway (or the 2-year recurrence interval flood elevation if OHWL cannot be determined).

This concurrence is for purposes of the state Removal-Fill Law only. We recommend that you attach a copy of this concurrence letter to any subsequent state permit application to speed application review. Federal, other state agencies or local permit requirements may apply as well. The U.S. Army Corps of Engineers will determine jurisdiction under the Clean Water Act, which may require submittal of a complete Wetland Delineation Report.

Please be advised that state law establishes a preference for avoidance of wetland impacts. Because measures to avoid and minimize wetland impacts may include reconfiguring parcel layout and size or development design, we recommend that you work with Department staff on appropriate site design before completing the city or county land use approval process.

This concurrence is based on information provided to the agency. The jurisdictional determination is valid for five years from the date of this letter unless new information necessitates revision. Circumstances under which the Department may change a determination are found in OAR 141-090-0045 (available on our web site or upon request). In addition, laws enacted by the legislature and/or rules adopted by the Department may result in a change in jurisdiction; individuals and applicants are subject to the regulations that are in effect at the time of the removal-fill activity or complete permit application. The applicant, landowner, or agent may submit a request for reconsideration of this determination in writing within six months of the date of this letter.

Thank you for having the site evaluated. If you have any questions, please contact Chris Stevenson, PWS, the Jurisdiction Coordinator for Washington County at 503-798-7622.

Sincerely,

Peter Ryan, SPWS

Ba Ryan

Aquatic Resource Specialist

Enclosures

ec: Shawn Eisner, Pacific Habitat Services

City of Sherwood Planning Department Rafael Orozco, Corps of Engineers

Michael De Blasi, DSL

Lindsey Obermiller, Clean Water Services

WETLAND DELINEATION / DETERMINATION REPORT COVER FORM

A complete and signed report cover form, along with applicable review fee, are required before a report review timeline can be initiated by the Department of State Lands. All applicants will receive an emailed confirmation that includes the report's unique file number and other information.

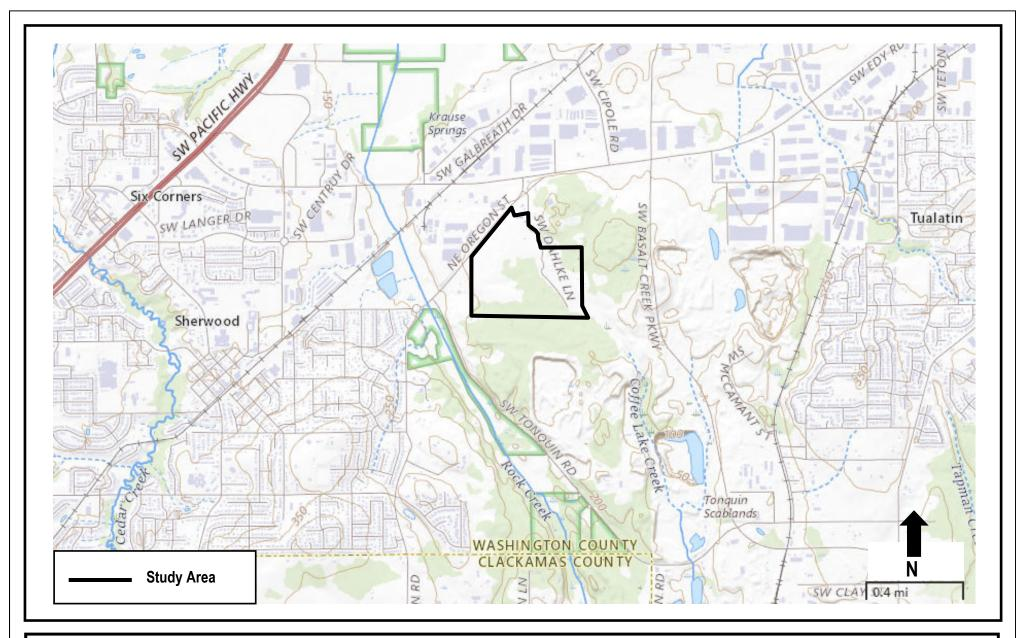
Ways to submit report:

- Under 50MB A single unlocked PDF can be emailed to wetland_delineation@dsl.oregon.gov.
- 50MB or larger A single unlocked PDF can be uploaded to DSL's Box.com website. After upload notify DSL by emails at wetland.delineation@dsl.oregon.gov
- OR a hard copy of the unbound report and signed cover form can be mailed to Oregon Department of State Lands, 775 Summer Street NE, Suite 100, Salem, OR 97301-1279

Ways to pay review fee:

- By credit card on DSL's epayment portal after receiving the unique file number from DSL's emailed confirmation.
- By check payable to the Oregon Department of State Lands attached to the unbound mailed hardcopy <u>OR</u> attached to the complete signed cover from if report submitted electronically.

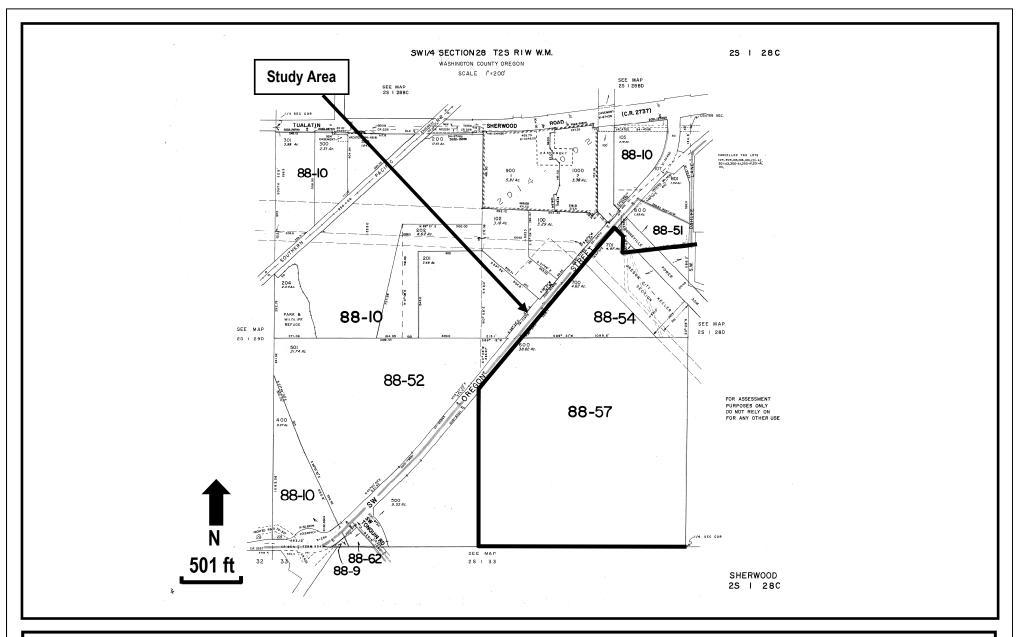
Contact and Authorization Information	
☐ Applicant ☐ Owner Name, Firm and Address:	Business phone # 503.925.2304
Jason Waters – City Engineer	Mobile phone # (optional)
City of Sherwood 22560 SW Pine Street	E-mail: WatersJ@SherwoodOregon.gov
Sherwood, OR 97140	
☐ Authorized Legal Agent, Name and Address:	Business phone #
	Mobile phone # E-mail:
I either own the property described below or I have legal authority to allow access to the property. I authorize the Department to access the	
property for the number of confirming the information in the report, after prior potification to the primary contact	
Typed/Printed Name: Jason M. Waters Signature: Value	
Date: 8/23/2024 Special instructions regarding site access:	
Project and Site Information	
Droject Name	Latitude: 45.3637 Longitude: -122.8162
Project Name:	decimal degree - centroid of site or start & end points of linear project
Ice Age Drive	Tax Map # 2S 1W 28C
2	Tax Lot(s) 600, 700, 701, and Bonneville Power right-of-way
Proposed Use:	Tax Map # 600, 601, 602, 700, 800, 900, 1300 (BPA ROW)
Street construction	Tax Lot(s) and Dahlke Lane right-of-way
Project Street Address (or other descriptive location):	Township 2S Range 1W Section 28 QQ C & D
21428 SW Dahlke Lane and adjoining parcels to the	Use separate sheet for additional tax and location information
east	Waterway: none River Mile: N/A
City: Sherwood County: Washington	•
Wetland Delineation Information	
Wetland Consultant Name, Firm and Address: Phone # 503-570-0800	
Pacific Habitat Services	Mobile phone #
Attn: Shawn Eisner	E-mail: se@pacifichabitat.com
9450 SW Commerce Circle, Suite 180	
Wilsonville, OR 97070 The information and conclusions on this form and in the attached report are true and correct to the best of my knowledge.	
Consultant Signature: Date: 8/3/23	
Primary Contact for report review and site access is ⊠ Consultant □ Applicant/Owner □ Authorized Agent	
Wetland/Waters Present? ☐ Yes ☐ No Study Area size: 88.99 acre Total Wetland Acreage: 2.18 acres	
Check Applicable Boxes Below	
R-F permit application submitted	
☐ Mitigation bank site	Resubmittal of rejected report (\$100)
EFSC/ODOE Project Mgr:	Request for Reissuance. See eligibility criteria (no fee)
El 00/000El Toject Mgr.	
☐ Wetland restoration/enhancement project (not mitigation) DSL # Expiration Date	
☐ Previous delineation/application on parcel?	☐ LWI shows wetlands or waters on parcel?
If Known, previous DSL #	Wetland ID Code
For Office Use Only	
DSL Reviewer: CS Fee Paid Date:	// DSL WD #
Date Delineation Received: 08 / 29 /2023 Scan	ned: □ Final Scan: □ DSL App. #





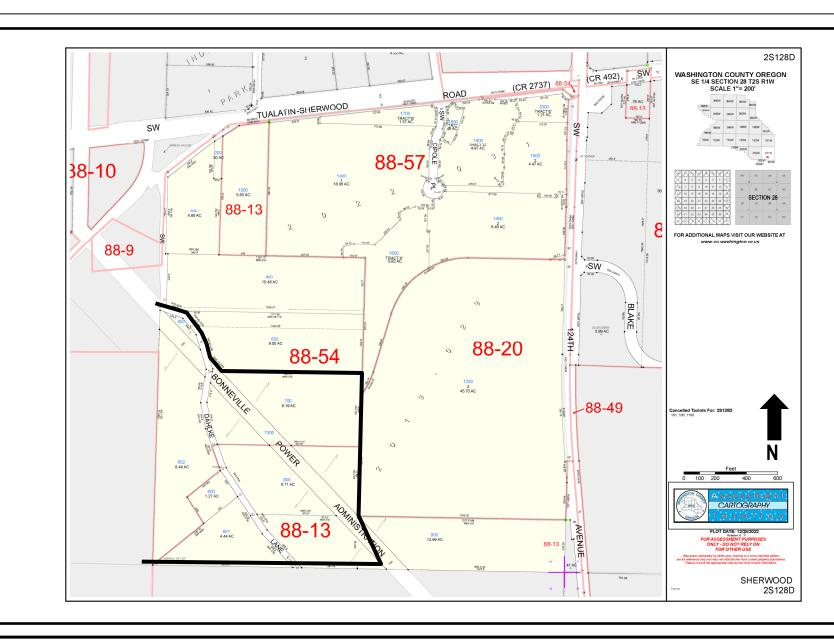
Pacific Habitat Services, Inc. 9450 SW Commerce Circle, Suite 180 Wilsonville, OR 97070 General Location and Topography Ice Age Drive - Sherwood, Oregon United States Geological Survey (USGS) Sherwood, Oregon 7.5 quadrangle, 2020 (viewer.nationalmap.gov/basic) FIGURE

1



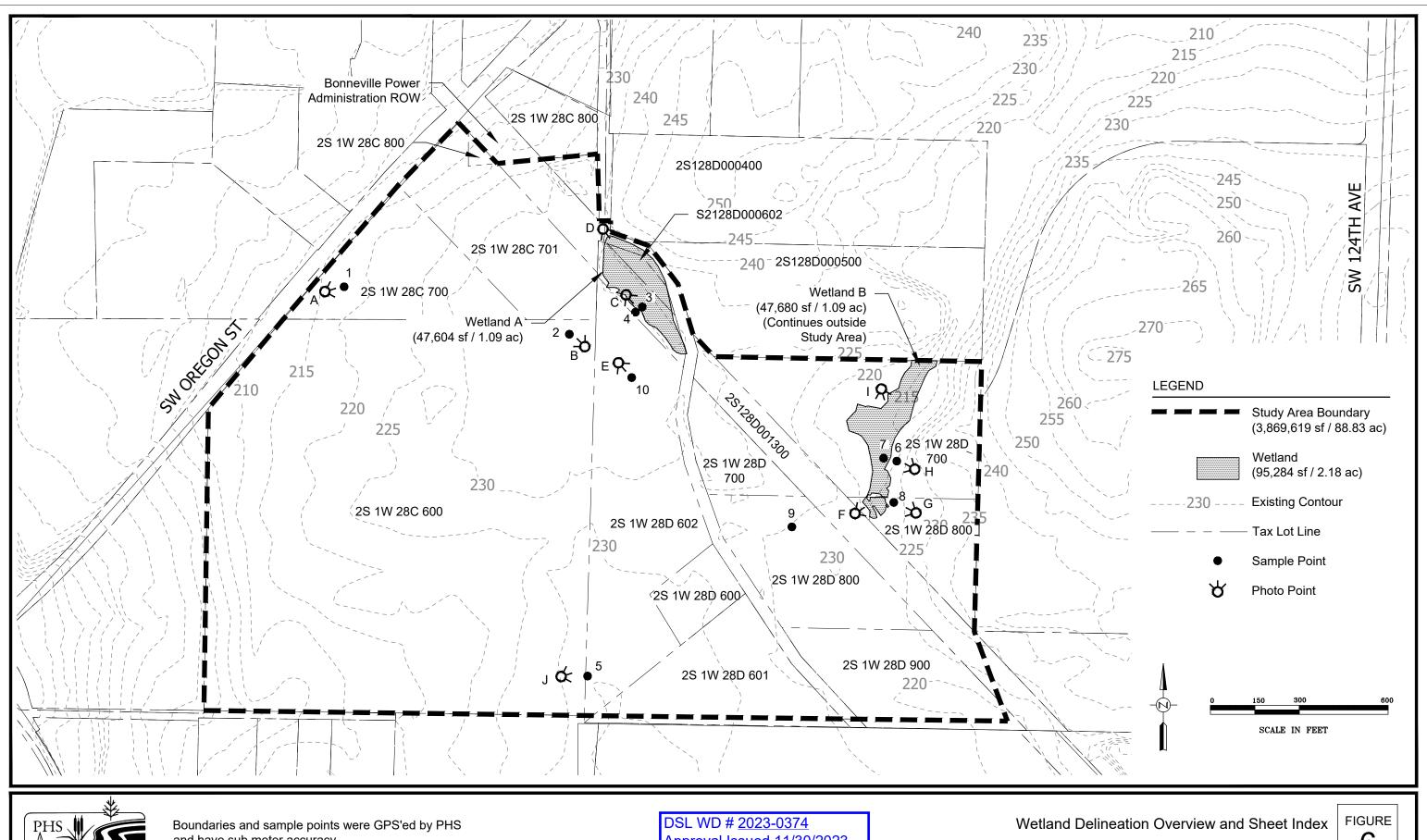


Pacific Habitat Services, Inc. 9450 SW Commerce Circle, Suite 180 Wilsonville, OR 97070 Tax Lot Map Ice Age Drive - Sherwood, Oregon The Oregon Map (ormap.net) FIGURE 2A





Pacific Habitat Services, Inc. 9450 SW Commerce Circle, Suite 180 Wilsonville, OR 97070 Tax Lot Map Ice Age Drive - Sherwood, Oregon The Oregon Map (ormap.net) FIGURE 2B



and have sub meter accuracy.

The tax lot boundaries were downloaded as shapefiles from the Washington County GIS webpage

Approval Issued <u>11/30/2023</u> Approval Expires <u>11/30/2028</u>

Ice Age Drive - Sherwood, Oregon

6

8-9-2023