

New Sherwood High School
Sherwood West Concept Plan:
Planning Commission Workshop
August 8, 2017







Introductions
Patrick Allen
Sherwood School District Board of Directors

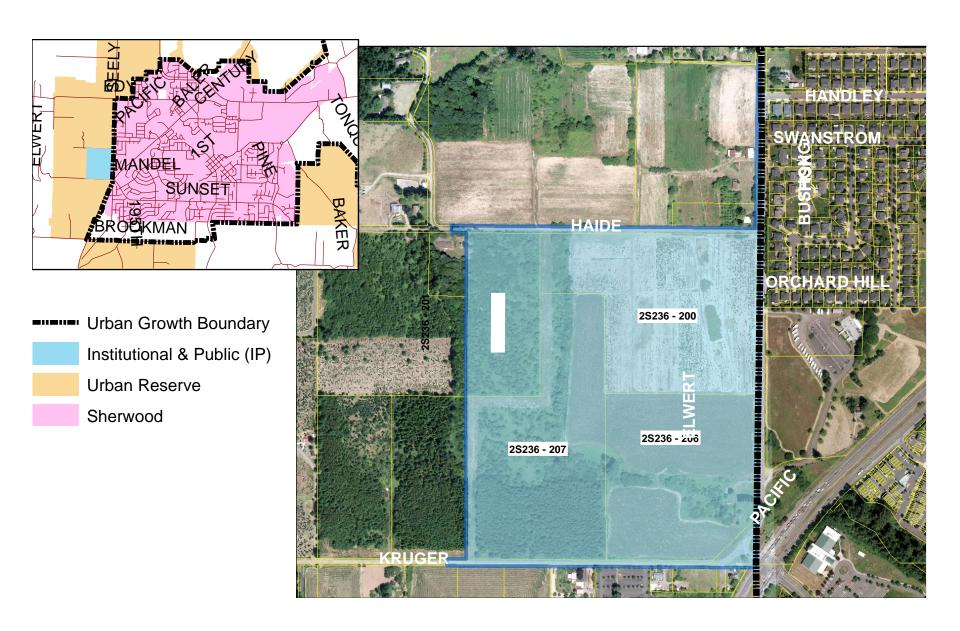
Land Use Schedule

NEW SHERWOOD HIGH SCHOOL SCHEDULE																					2018					
DRAFT 6-21-17		may		jun	j	jul		aug		sep		oct		nov c		dec	dec		feb	b	mar	ар	r	may	jı	jun
UGB EXPANSION (METRO)																					Г					
Hearing Officer Hearings (Completed)	'	5	/24	6/13																		-SB 1 -A se Boar	-ODOT p -Agency County,	-Clea	Site	Assu No l
Open Record Period (24 days) (10-7-7 open record period)						7/7																1573 wi eparate rd Heari	ncy nty,	Clean Water Services	-Site Developm applicant's risk -Wetland fill pe	imptions hearing a
Hearings Officer Written Order (15 days from close of record)							7/21															573 will be parate and Hearing i	etc.)	ater	elop t's ris	ions a
Metro Council Hearing (1st Ordinance Reading)								8/10														be unne	permitting input will etc.)	Ser	mer sk	appe
Metro Council Hearing (2nd Ordinance Reading)								8/17														573 will be upheld in parate annexation to d Hearing is required	l be	/ices	rits,	als o
TITLE 11 CONCEPT PLAN (CITY)									UGB													ed to	handled	H 1	Site Development Permit pplicant's risk Wetland fill permits, if ne	Assumptions: -No hearing appeals or cor
Updated Urban Planning Area Agreement City/County									8													500	red, lled	Sensitive	submitted eded, will b	ntinua
Infrastructure Financing Plan									MPLE													ean W finaliz	by meeting	Ve A	M Bitt	uanc
Traffic Study									ETE													Water lize an	not		itted be	es. (
Concept Plan Development																						ity a Sen		S	efor	Two
Submit Application									8/18	3												ity annex Services nexation	needed	Service	efore land obtained	. (Two land u
Planning Commission Worksessions	4/11	5	5/23					8/8														will	individually with		E. US	Se
City Council Updates	4/18								8/15	5												n of be s	prior t	/ider	e cor	- 77
Joint Notice PC and CC Hearings after UGB approval									8/21	1												proj	to site vith age		conditions r.to.grading	nning
Planning Commission Hearings												10/10	10/24									property	agenc	er, v	ditions a	g Co
City Council Resolution (Sherwood West CP Refinements)			'												11/21							d sep	(P) (P)	1	and	mmi.
City Council Hearing (1st Ordinance Reading)															11/21		CON					not	lopme and c	be co	then	ssion
City Council Hearing (2nd Ordinance Reading)																12/5	CEPT					req	depa	completed	therefore rk comme	n Hea
ANNEXATION (CITY)]'						Sam	[PLA					to Wa	ent permit being departments (CV	ted	nc. to	÷ = :
Prepare & Submit Draft Annexation App to City																ne ni	N CO					nd pe	t be	prior to	De SI	lgs Ass
Annexation Deemed Complete Notice Hearing											9/15					ght	OMP		A			ingto	eing iss		submi	sum
City Council Hearing (1st Ordinance Reading)								'								12/5	ETE		NEX		Ц	7 0	issued NS, OD	land use	itted	ed)
City Council Hearing (2nd Ordinance Reading)																	12/19		ATION		Ц	te. County	DOT,	use	at	
30-Day Effective Date from CC 2nd reading																			C			, A				
LAND USE APPLICATION (CITY)								'	┖										MPL		L					
Prepare and Submit Draft Land Use Application		\perp						'	L										ETE							
Application Complete / Notice PC & CC in case of appeal			!					<u> </u>	L										1/22				IAN			
Planning Commission Hearings		\perp				اا		<u> </u>						L						2/13	2/27		D US			
Planning Commission Notice of Decision		\perp																					E APP			
Two week appeal period to City Council		\perp	!					'	L														PROV			
SITE DEVELOPMENT PERMIT (CITY PRIVATE - COUNTY PUBLIC)		\Box						'	┖														VED			
City/CWS/County Review Site Development Permit and 1200-C																										
Site Development Permit Issued Grading Begins	5							<u> </u>		1																6/15/18
	apr	may		jun	,	jul		aug		sep		oct		nov		dec		jan	feb	o	mar	ар	ır	may	j,	jun

Upcoming Application

- 1) Sherwood West Preliminary Concept Plan Refinements
- 2) Comprehensive Plan Amendment
- 3) Zone Change (Institutional Public)
- 4) Post UGB Concept Plan (Title 11)

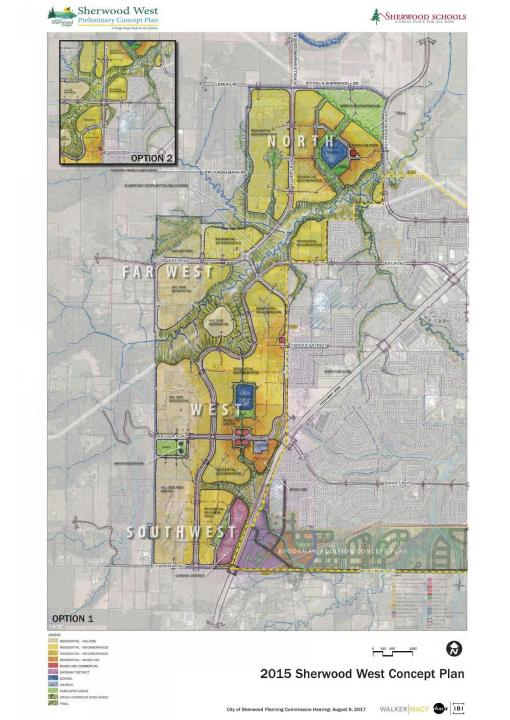
Proposed Zoning

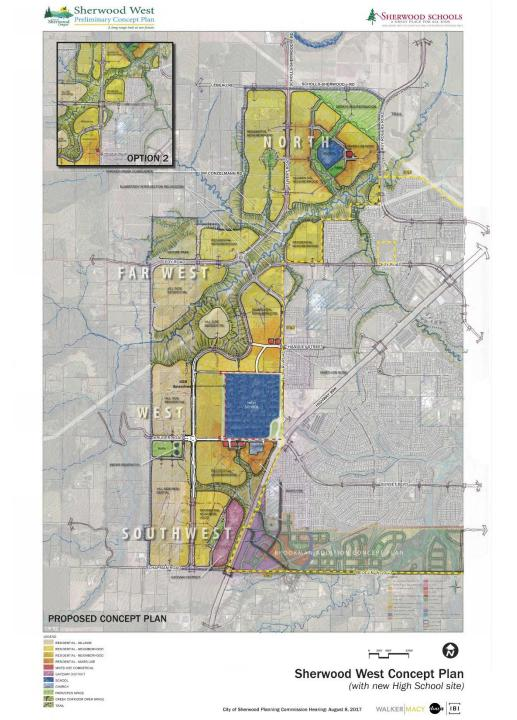


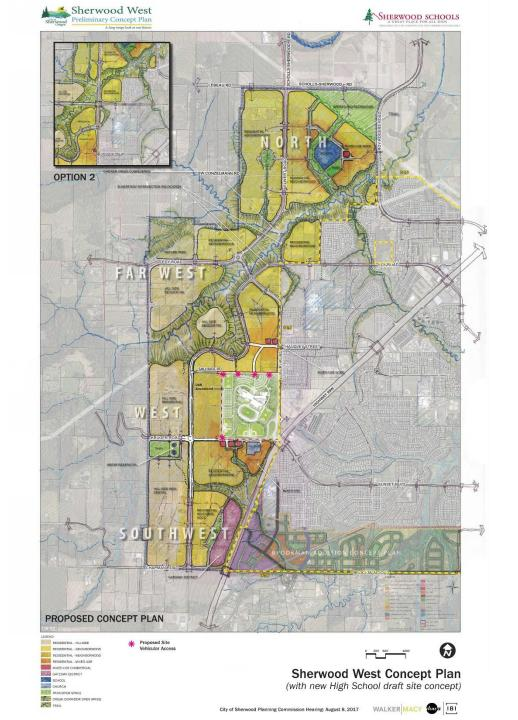
Concept Plan (Metro Title 11 – Post UGB)

Required Items:

- 1) Urban Growth Area Planning Agreement (UPAA)
- 2) Comprehensive Plan Provisions
 - Establish Zoning
 - Annexation
 - Accommodate Land for Public Schools
 - Conceptual Streets Plan
 - Infrastructure Financing Plan (Streets and Utilities)











Sherwood West Concept Plan–Detail (with new High School draft site concept)



SHS Concept Master Plan



Project Background

- New High School Location: Northwest corner of Elwert Road/Kruger Road, with access points on Haide Road and Kruger Road.
- Opening Year 2020: Maximum student capacity of 2,000 students currently planned Projected opening enrollment will be 1,870 students
- Future Year 2035: Long term capacity of 2,400 students assumed for TPR Purposes





Project Background

Two Traffic Studies Required for Sherwood High School once UGB expansion is approved:

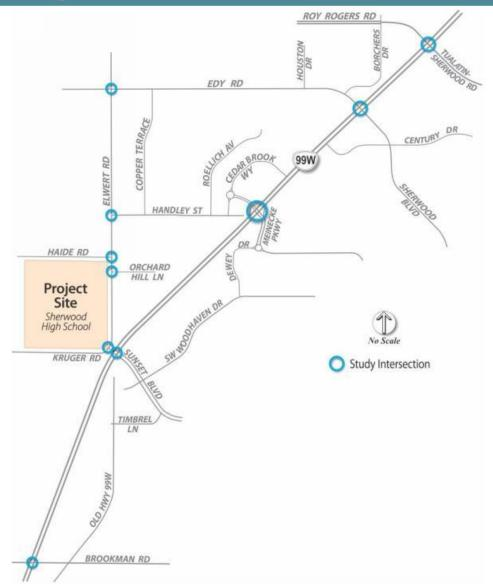
- Transportation Planning Rule for Title 11 Concept Plan: This transportation study evaluates the worst case zoning proposed under the Institutional/Public Zone (2,400 students)
- Land Use Application: Short-term 2020 day of opening evaluation of a maximum capacity of 2,000 students. This study provides a detailed look at the entire transportation operations of the site.



Study Area

Pictured is the study area of the current Transportation Planning Rule transportation study.

Based on coordination with ODOT, Washington County, and City of Sherwood, 10 intersections were identified as key study intersections.





Transportation Planning Rule (TPR)

Requirements for High School Zone Change

- What causes a significant transportation effect?
- When a zone change impacts transportation facilities that are not consistent with function, capacity and performance standards.
- Several transportation facilities in the vicinity of Sherwood High School will be significantly affected by traffic generated by the proposed zone change.
- The Sherwood School District will be required to mitigate transportation impacts as identified in Section 660-012-0060.



TPR Transportation Summary

- Coordination with Oregon Department of Transportation (ODOT),
 Washington County, and City of Sherwood is currently underway.
- Transportation System within the study area is significantly congested
- We have submitted a draft TPR Transportation study to all agencies
- Initial analysis has determined that there are transportation impacts that will need to be mitigated per TPR requirements
- Working with Agencies to finalize report and confirm required improvements plan