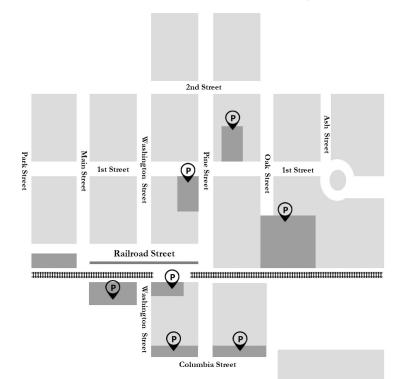
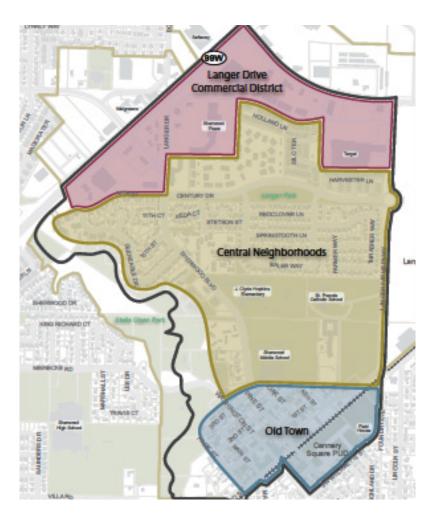


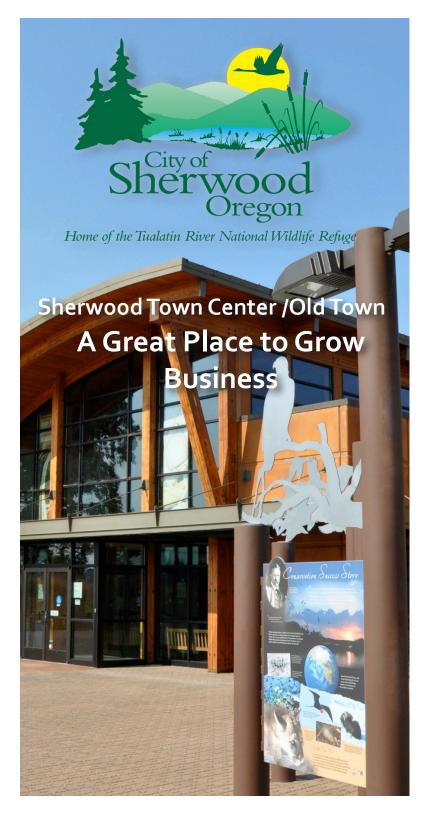
Sherwood Old Town Map







Bruce Coleman Economic Development Manager 503-625-4206 colemanb@sherwoodoregon.gov





Business/Development Opportunities: Expand Your Horizons

- Unique Restaurants/Culinary Businesses
- Mixed Use Infill Development :
 - Residential/Office Above Retail/Restaurants
- Boutique Hotel
- Arts and crafts galleries
- Bookstore
- Brew pub
- Specialty Independent Retailers
- Casual entertainment
- Wine-related businesses
- Commercial Kitchen
- Start-up/CoWorking/Incubator

Sherwood Town Center Area Demographics

Population (2019) Average HH Income (2019) Median HH Income (2019) BA Degree and Higher (2019) White Collar Occupations

Source: Sites USA 2019

3 Mile Radius	5 Miles Radius	10 Mile Radius
38,684	121,166	487 , 817
\$120,742	\$111,312	\$110, 392
\$96,965	\$91 , 308	\$88,166
45%	47%	48%
75%	74%	71%

Why Sherwood/Why Sherwood's Town Center?

- Charming small town environment with opportunities for new business growth
- High incomes, excellent demographics
- Available Sites
- Prime Location in Southwest Greater Portland's Growth Corridor
- Portland's Northern Gateway to the Oregon Wine Country
- Anchored by Sherwood Center for the Arts, Sherwood Public Library, City Hall, Stella Olsen Park
- Year-around Festivals and Events: Robin Hood, Sherwood Wine Festival, Saturday Market, Art Walks, Movies in the Park, Holiday Festival, Cruisin' Sherwood
- Home of the Tualatin River National Wildlife Refuge
- Rapidly Growing Nearby Employment Base
- Pro-Business City Government
- Old Town Overlay Zoning



